Canal District Historic and Cultural Resources Report







Table of Contents

CANAL DISTRICT HISTORIC AND CULTURAL RESOURCES REPORT

Tell me your story...

I	Executive Summary		2	
2	Existing Conditions			
3	Canal District History			
4	Public Engagement Summary			
5	Survey Methodology and Results			
6	Recommendations for Historical Interpretation 5			
7	Recommendations on Additional Preservation Efforts 5			
8	Appendices		58	
	А	Survey Cards		

- B Survey Map
- C Survey Table
- D Bibliography



I Executive Summary

CANAL DISTRICT HISTORIC AND CULTURAL RESOURCES REPORT

Tell me your story...

In 2021, the City of Savannah solicited proposals to identify historically significant structures, development patterns, and neighborhood boundaries; and provide documentation and recommendations for the protection of historic resources within the Canal District (Figure 1). Ethos Preservation, a local, women-owned small business, was selected to complete the project. This report builds upon efforts previously undertaken by the City of Savannah as part of the Canal District Master Plan, where the need for a cultural and historic resource survey of the area was identified to support: 1) the reuse of the Water Works building as a community market and business center (Action Step 7); 2) the curation and construction of the West Savannah Heritage Trail (Action Step 8); and 3) the revision of the Zoning Ordinance to establish a Canal District Overlay District (Action Step 18).

The bounds of the study area were determined by the community-selected boundaries established in the Canal District Master Plan. Of the 335 buildings within the study area, 192 were determined to be 40 years or older and were subsequently documented through the field survey.

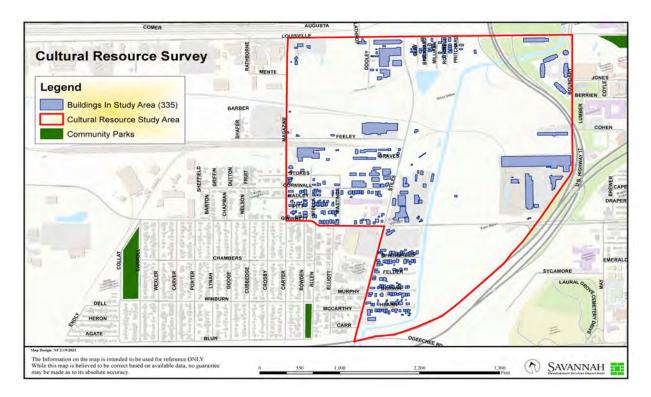


Figure 1: Canal District Boundaries as outlined in the Canal District Master Plan, with buildings in the study area shaded in purple.



Tell me your story...

Of the 192 buildings in the field survey, 158, or 82% were residential buildings. The homes are vernacular in style, meaning the local economic needs, availability of construction materials, and local building traditions drove their design instead of an architect. The homes represent forms—such as one story Bungalow or Ranch house—typical for the periods of greatest real estate development in the study area. However, the lack of an academic architectural style does not equal lack of significance.

The older and historic buildings and sites in the survey area are a testament to the layers of history, stories, continuity, community identity, and resilience of the area. When buildings are no longer there or sites are altered beyond recognition, the stories and memories become harder to tell and share with the next generation. In recent years, there has been a national movement within the public history and historic preservation fields to "Tell the Full Story." This movement works to highlight the lack of diverse and inclusive representation of people of color or women at historic sites. Where historic designation forms for the National Register of Historic Places in the past may have focused on high-style architecture, recent trends in preservation are pushing to designate vernacular neighborhoods such as the survey area. This historic resource survey project represents the City of Savannah joining in this national movement to identify and document all the important historic resources within the Canal District.

In addition to the field survey of current conditions, historic research of the area was conducted using numerous internet-based and in-person repositories, including the Georgia Historical Society, the City of Savannah Municipal Archives, the Bull Street Public Library, the Metropolitan Planning Commission, and oral interviews. The types of sources included maps, newspapers, first-hand accounts, photographs, and historical images.

It was quickly apparent that the history of the area is rich and varied, including topics on Native American history, immigrants, stories of enslaved people, transportation, public health, plantations, agriculture (wet and dry), industry, home-ownership, education, and even federally-funded public health experiments on residents. For the largely African-American community that settled in the area as industry gave way to residential development in the early twentieth century, racial injustices on numerous fronts brought about generational resiliency. The community did not have much financial means, but were close-knit and caring, a sentiment recalled fondly in many first-hand accounts with local residents.

Ethos has attempted to provide an overview of the history, recognizing that there remains much to be uncovered and understood. Ethos has also made recommendations regarding historical interpretation and future preservation efforts for the City's planning and consideration. The recommendations were developed through a combination of known best-practices in municipal preservation and community input on the stories and places they value.

> "I grew up in the Brickyard community, that is between Stiles Avenue and Pritchard Street. We were a very close knit community, when one person died the whole community cried."- Robert "Bobby" Lewis (Lewis, 2022)



2 Existing Conditions

CANAL DISTRICT HISTORIC AND CULTURAL RESOURCES REPORT

Tell me your story...

The area termed the "Canal District" was defined by community participants during the master planning process. It consists of nearly 300 acres of land and 335 buildings, mainly residential structures. There are three known neighborhoods within the boundaries: Springfield Terrace, Water Works, and Brickyard. Only Brickyard is entirely within the "Canal District" boundaries. The area is low-lying with nearby wetlands and intersected by the Springfield Canal and the Savannah-Ogeechee Canal. The area is segregated by roads with I-16/Route 17 to the south and east and railroads to the north. The area contains a mix of residential, industrial, institutional, and commercial uses.

Demographics

The residents of the survey area are majority African-American, 72 percent of households make less than \$50,000 a year, and 55 percent are renters. Nearly 90 percent of area residents are working age, and most commute to jobs in downtown Savannah.

Over the past few decades, the population of the area has doubled at 113 percent between 1990 and 2019. However, that growth is not comprehensive—some areas of the survey area are losing residents and some areas are gaining. The gains are concentrated in the Savannah College of Art and Design dormitories built on the eastern edge of the survey area on Boundary Street. For comparison, the city of Savannah grew nearly 6 percent from 1990-2019.

Table 1: Aggregated US Census Data Survey Area Population Over Time					
Year	1990	2000	2010	2015-2019	
Survey Area Population	1,342	1,481	2,845	2,855	

Because the population gains are isolated to a specific area of the neighborhood that is separated by highway infrastructure from the rest of the Canal District, the growth did not have significant residual impacts.



Tell me your story...

In the latest American Community Survey of the US Census (2015-2019), population growth has changed the racial composition of the area residents to increase the share of white residents similar to the racial composition of the city as a whole.

Table 2: Population by Race Over Time					
Race	Survey Area 2000	Survey Area 2010	Survey Area 2015-2019	City of Savannah 2015-2019	
White	0.00%	33.85%	34.75%	38.88%	
African American	98.79%	60.04%	58.67%	53.93%	
Asian	0.00%	2.21%	2.49%	2.61%	
Other	1.21%	3.90%	4.10%	4.59%	

The household income spectrum illustrates the deep level of economic hardship faced by many of the households in the survey area, relative to the city as a whole. In the survey area, 72 percent make less than \$50,000 and 42 percent make less than \$25,000, compared to 56 percent and 31 percent in those same income categories citywide.

Table 3: Household Income						
Income Category	Less than \$25,000	\$25,000- \$34,999	\$35,000- \$49,999	\$50,000- \$74,999	\$75,000- \$99,999	\$100,000+
Survey Area Percentage of Households	42.14%	16.31%	14.95%	18.25%	0%	8.35%
City of Savannah Percentage of Households	30.57%	10.94%	14.79%	16.46%	10.85%	16.4%



Tell me your story...

The area is home to a mix of long-term and newer residents. The majority (56.5 percent) of households in the survey area rented their home, and the average monthly rent was \$929, slightly lower than the city median monthly rent of \$1,021.

Nearly 90 percent of area residents are working age (18-64), and of the over 500 households residing in the survey area, only 205 were listed as "Families" in the latest American Community Survey of the US Census (2015-2019). Families are defined as groups of related people who live together, whereas "Households" refer to the person or group of people living in any one housing unit. Strikingly, there were zero "Married with Children " families listed as residing in the survey area, indicating the majority of residents are working adult or single person households.

According to the Longitudinal Employment Household Dynamics (LEHD) dataset of the US Census Bureau, the top five employment industries of residents in the survey area are:

- 1. Accommodation and Food Service
- 2. Health Care and Social Assistance
- 3. Administration & Support, Waste Management and Remediation
- 4. Transportation and Warehousing
- 5. Retail Trade

These categories of employment are similar to the top industries citywide. According to the LEHD data comparing the "home" Census block group to the "work" Census block group, most residents of the survey area commute to jobs in downtown Savannah.

The current demographic data speaks to a population of residents experiencing deep levels of economic hardship to medium-to-low wage jobs and housing rental costs near the city average. The recent population growth on the edges of the Canal District have not had much economic impact in the rest of the district.



3 Canal District History

CANAL DISTRICT HISTORIC AND CULTURAL RESOURCES REPORT

Tell me your story...

Early History

The earliest occupants of the area known today as the Canal District were Creek Indians who settled in the area between Musgrove and Pipemaker's creeks. With the arrival of European colonists in 1733, the Native Americans in Savannah were forced to surrender their lands. As a result, the Treaty of 1757 conveyed the land reserved for the Creeks to the Colony of Georgia (Spracher 2). Intensive documentation of the Native American settlements in and around the survey area have been recorded in recent studies, to include the 2019 *Phase I Cultural Resources Survey of the City of Savannah Arena Development Tract.*



Figure 2: circa 1800 Map of Savannah, with west to the top and the Savannah River on right. Note the Clay House at the end of Joachim (Bay) Street (red arrow) (Low Land and the High Road 3). (Georgia Historical Society)



Tell me your story...

Plantation Era History

By the mid-1700s, the area between the Savannah River and present day Victory Drive west of the city was the location of two plantations, Royal Vale (later Vale Royal) and Springfield (Figure 2 and 4) (Golson). Lachlan McGillivray acquired the 1,000 acre plantation called Royal Vale from Pickering and Thomas Robinson, which he combined with another 445 acre tract known as Springfield (Brockington and Associates 26). Royal Vale was located to the north, adjacent to the Savannah River, and Springfield was further south (Figure 4). Louisville Road, the oldest thoroughfare in the survey area, connected Savannah to the state capital of Louisville from 1796 to 1807 and was the dividing line between Vale Royal to the north and Springfield to the south (Ebel). The name Springfield could have taken cues from a nearby landmark, Spring Hill, which is shown on early maps. Both refer to the area's many natural springs, which made the land particularly suitable for cultivation (Golson).



Figure 3: Clay-Stiles House which sat near the present day intersection of Bay and Fahm Streets. (Georgia Historical Society).

McGillivray was a Scottish-born Georgia Indian trader and translator who was married to Sehoy Marchand, the "daughter of a French captain and a maiden of Otciapofa and Little Tallassi." A loyalist, McGillivray abandoned his plantations during the American Revolution. By 1775, the State of Georgia had confiscated all of his landholdings and in 1782 Royal Vale and Springfield were auctioned to the highest bidder, Joseph Clay. Clay changed the name of Royal Vale to Vale Royal, which he combined with Springfield and other landholdings to form a contiguous plantation of at least 1,623 acres (Brockington and Associates).

Clay owned land from the Savannah River to Ogeechee Road. In the low lying areas, closer to the river, Clay planted rice, and in the uplands at Springfield, he grew cotton (Trinkley 22). Requiring arduous labor, the plantations were made possible by the use of enslaved African labor following the reversal of its prohibition in Georgia in 1750. People enslaved by Clay built dikes and dams near the Savannah River in addition to planting and harvesting rice. Clay is also credited with erecting the Ten Broeck Race Course, northwest of the survey area. His home stood at the intersection of Bay Street Extension and Fahm Street (Figure 3) (Brockington and Associates 28).



Tell me your story...

Clay died in 1804. By 1806, Springfield Plantation had passed to his son-in-law, Joseph Stiles (Figure 4). Stiles inherited the Clay House (Figure 3) and land (Figure 4), where he grew cotton and rice for 32 years (Golson). Stiles diversified his interests, developing brickmaking facilities, rice mills, and early railroad infrastructure, made possible by the use of enslaved labor. At the time of his death in 1838, it was recorded that Stiles owned 124 enslaved persons (Brockington and Associates 28-29). The vast real estate assets of the Stiles estate including Vale Royal, Springfield, Green Island, and several other properties were left to his large family of ten children and a widow (his second wife). Records indicate that prior to his death, a five-acre tract of land called the "Brickyard" on the northwest corner of the Vale Royal Plantation was deeded to his daughter-in-law Elizabeth Stiles, wife of Williams H. Stiles, and their children (Granger, 467).

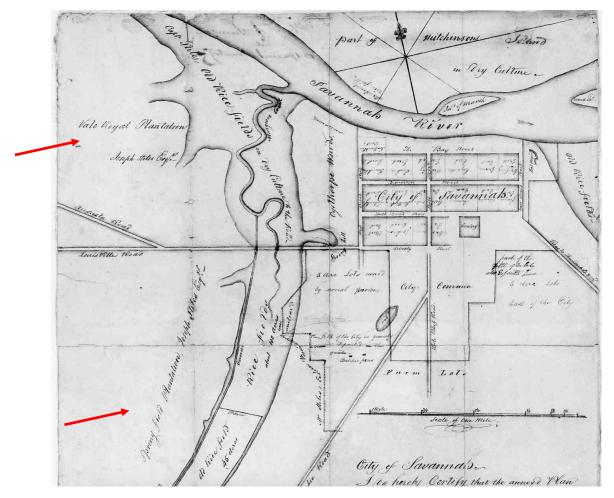


Figure 4: Excerpt of the 1825 Map of Savannah showing Joseph Stiles ownership of Springfield and Vale Royal Plantations and their relation to the city of Savannah. Note the location of Spring Hill, where the rice field basin extends east at Louisville Road and West Broad Street (Martin Luther King, Jr. Boulevard)

(Hargrett Rare Book and Manuscript Library, University of Georgia).




Tell me your story...

Stiles Family

Descendants of the Stiles family had a big impact in Savannah. Like many enslaved Black women, those enslaved by the Stiles family were subject to forced relationships with their white owners. Following the inequitable but common doctrine of "partus sequitur ventrum," where all children inherited the legal status of their enslaved Black mothers, these children were classified as "mulatto," a derogatory term for multiracial.

One descendant was Josephine E. Stiles (1860-1940), born to a white father and enslaved Black mother, Josephine went on to run a restaurant and the Yamacraw Market at the corner of Fahm and Bryan Streets, as well as a vaudeville theater at 625 West Broad Street (now Martin Luther King, Jr. Boulevard) named the Pekin Theater (Abbott and Seroff). Her son Willie J. Stiles later joined her in running the popular theater. Dr. Charles Elmore, a local scholar and jazz historian who taught at Savannah State University, noted in an oral history that the Pekin Theater was the best place for vaudeville in early twentieth century Savannah (Elmore, 2002).



Josephine E. Stiles at 601 West Bay Street. The excerpt from the 1910 City Directory lists the Pekin Theater at 625 West Broad Street as owned by her son Willlie J. Stiles.

Another descendant was Charles Stiles, a brick mason, whose descendants include Judge Joseph E. Gadsden, a leader in Savannah's Civil Rights Movement and the city's first African-American Superior Court judge (Savannah Herald, 2013). Charles Stiles was recorded as "mulatto" on the 1870 Census.



Figure 6: Judge Joseph E. Gadsden (1912-2000), a descendant of Charles Stiles (Savannah Herald).



Tell me your story...

After Stiles death in 1838, the Clay-Stiles House on Fahm Street (Figure 3) was sold by Stiles' second wife to several doctors, who turned the building into the Oglethorpe Hospital. At the time of the Civil War, the house was taken by Confederate authorities for use as a military hospital around 1862. In 1865, however, the U.S. Army seized the hospital as contraband of the confederacy and the house was turned over to the Savannah Educational Association to become a school for freedmen. Known as the Oglethorpe Free School, Louis B. Toomer of Charleston served as the first principal and developed the school's first high school program. The Oglethorpe Free School later burned and the site was abandoned and sold (Golson). Following these events, the American Missionary Association fundraised for a new school. Funded in large part by Alfred E. Beach of Boston, a new school building was erected in 1867 at Harris and Price Streets, known as the Beach Institute (Beach Institute).

Between 1838 and the Civil War, the Stiles heirs sold of numerous portions of the estate. In an effort to combat concerns over mosquito-borne illness, the City of Savannah purchased Springfield Plantation in 1850 and converted all lands not yet dry to dry culture. The City began subdividing the land into lots for residential and industrial development. By November 1851, 29 lots, consisting of 120 acres of the city's land purchase had been sold to buyers. The remaining land was set aside for the creation of Laurel Grove Cemetery (Brockington and Associates 29). By 1865, the Stiles estate could not longer be considered a plantation entity (Granger 471).

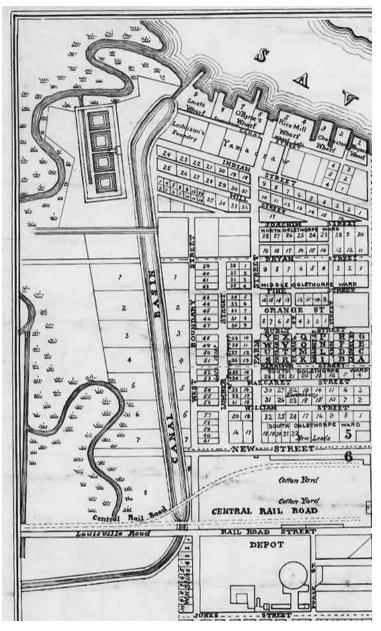


Figure 7: Excerpt of the 1856 Map of the City of Savannah showing the Springfield Canal Basin and the early division of adjacent lots. Note Musgrove Creek which meandered west of the Canal Basin (Hargrett Rare Book and Manuscript Library).



Tell me your story...

After the Civil War, the landscape of the wider area known as West Savannah changed little. Large tracts of former plantations became farm land, with some forested areas. Industry and train tracks traversed the area. Rice and cotton production declined with vegetable growth and truck crop cultivation taking its place. Beans, potatoes, greens, and tomatoes were some of the crops cultivated. Large tracts of land, however, remained agricultural (Keber 4-5), while others remained in City ownership (Figure 13). Stiles Avenue, which bisects the Canal District, is believed to be named for the Stiles family. It is unknown if the street honors Joseph Stiles specifically or the Stiles family in general. The modern-day neighborhood of Brickyard is named for the previous activities that took place there when it was part of the Vale Royal Plantation (Granger 483). By the late nineteenth century, the wealthy land owners realized the funds to be made by selling off their land. Thus, the transition from plantation era to industrial and residential use was in full effect.

Early Industry Era

The industrial activities that began during the plantation era in the survey area continued to drive the economy. Brick making operations in the area are a notable industry that carried over after the dissolution of the rice economy (Figure 8). A laborious task, enslaved persons are credited with making many of Savannah's early bricks. Located at Spring Hill, where Liberty Street turned into Louisville Road, Millens Brick Yard was one such business, as mentioned in an advertisement which attempted to locate an enslaved person who had fled captivity, dated May 3, 1821:

Five Dollars Reward. FIVE Dollars reward for ARCHY, if brought to the subscriber or lodged in Gaol; and Twenty Dollars if proved to conviction, of his being harbored by a white person — Archy is well known about Savannah, as he worked for two years at Mr. Millens Brick Yard at Spring Hill. - J. B. Read (Source: Davenport House Museum).

After 1818, the lowland rice fields were gradually abandoned. Thus, it is likely that the Springfield Canal was constructed at this time to capitalize on the natural water systems in the area. By 1828, a right of way through Springfield Plantation was acquired by the Savannah-Ogeechee-Altamaha Canal Company for construction of the Savannah-Ogeechee Canal, which was built through former rice fields. It was not originally integrated with the Springfield Canal, and a lock helped carry Savannah-Ogeechee Canal traffic over the Springfield Canal. The Springfield Canal passed under this lock by way of three brick conduits. The canal helped drain the Musgrove Creek swamps that flanked the city of Savannah to the west, which reduced the threat of mosquito borne illness. By 1889, 21,000 acres of land had been drained by the installation of 34 miles of ditches in a system of three canals (Brockington and Associates 29). In 1870, the City of Savannah purchased a former Confederate powder magazine located on Springfield Plantation, between West Gwinnett and Hall Street (now Hadley Street) and situated west of Magazine Street, relieving tensions in downtown neighborhoods who had concerns about keeping power in heavily populated areas (Issacs 7).

By 1915, the Springfield Canal had been diverted into the Savannah-Ogeechee Canal north of Louisville Road to permit industrial development along Savannah's riverfront, and the northern mouth of the canal was filled (Trinkley 26). Prior, reservoirs adjacent to the Savannah-Ogeechee Canal existed,





CANAL DISTRICT HISTORIC AND CULTURAL RESOURCES REPORT

Figure 8: 1878 Map showing the brick yards south of Louisville Road (also noted as Augusta Road). Land owned by Edward Lovell sits adjacent to an area noted as "garbage." "Timber Basins" extend off of the Savannah-Ogeechee Canal where the modern day Brickyard community exists (City of Savannah Municipal Archives).



Figure 9: Excerpt from the 1891 Bird's Eye Map of Savannah, looking south, which shows the Savannah-Ogeechee Canal meandering beneath the railroad viaducts and the Springfield Canal running north-south at center. Note this image's depiction of the timber basins where the present day Brickyard neighborhood is located (Georgia Historical Society).



Tell me your story...

Brief History of Savannah-Ogeechee Canal

The use of canals became a national trend by the 1820s, influencing their use and development in Savannah. In 1824, the State of Georgia granted Ebenezer Jenckes a charter for a canal between the Savannah and Ogeechee Rivers (and later from the Ogeechee to the Altamaha), to support transportation and strengthen the port of Savannah. The Savannah, Ogeechee, and Altamaha Canal Company was incorporated in 1826. The company relied on the labor of those enslaved on area plantations as well as Irish laborers. Laborers cleared the canal way of brush and built up the needed embankments and canal locks. In December of 1830, a 16.5 mile stretch of the canal was completed, allowing cargo barges to travel to the Savannah River (Trinkley 26).

The canal was fraught with needed repairs in the nineteenth century and was referred by many as an "imperfect affair" and by others as "the folly." The Savannah, Ogeechee, & Altamaha Canal Company declared bankruptcy in 1836. The venture was then acquired by local builder and City alderman, Amos Scudder. Scudder rebranded the canal, promoting it as a partner of the city's growing railroad system. Under his direction, extensive repairs and modifications were made. Several wood locks were replaced with brick, the channel widened, and the canal deepened. By the 1840s and 50s, the canal was driving the economy of west Savannah as lumber mills, brick yards, and industry developed where former rice fields stood.

By 1850, the Vale Royal lumber mill and the Savannah Patent Brick Plant had built nearby industrial yards. Other industries followed to include the Upper Steam Rice Mill, Savannah Steam Rice Mill, Central of Georgia Railroad, local iron founders such as Robert and James Lachlison, the Savannah Brick Company and a brickyard operated by James L. Rossignol, and sawmills owned by John B. Bacon and John B. Cope. Nearby plantations also used the canal, to include those run by the Telfair, Habersham, Anderson, and McAlpin families. Goods moved via the canal included cotton, guano, naval stores, and fruit (Spracher 40-41). In addition to embankment damage caused by rain, the canal struggled with maintaining enough water to carry vessels. In the 1850s, the City of Savannah built a new water works system, which further contributed to problems. The Civil War also damaged the canal, impeding its flow.

The Savannah-Ogeechee Canal was not solely utilitarian. Excursion trips on barges allowed for recreation along the canal. Oral histories share that the canal was used for baptisms and as a swimming hole by area youth. In 1915, the City of Savannah acquired the Savannah-Ogeechee Canal from the Central of Georgia Railroad, after years of inactivity, in exchange for the rights to the Springfield Canal. The Springfield Canal was diverted into the Savannah-Ogeechee Canal at Lock No. 2, with the canal bed north of the diversion abandoned and filled in by the railroad. Today, the Savannah-Ogeechee Canal is one-fifth of its original width (Spracher 47-50).

The Savannah-Ogeechee Canal was added to the National Register of Historic Places in 1997.



Tell me your story...

where the Brickyard neighborhood is located today (Figures 7 and 8). Used by the timber industry, it is believed that these were filled at the time of the Springfield Canal's diversion into the Savannah-Ogeechee Canal. The diversion of the Springfield Canal led to the complete loss of Musgrove Creek and the loss of a large portion of the manmade Springfield Canal (Spracher 25).



Figure 10: Map of Savannah Canal on the east side of the Arena site (Google Satellite).

A lesser known history is that of the "Scavenger's Lot" on West Boundary Street. A city dump of sorts, records show that the site existed as early as 1812 (Figure 11). The lot served as the unloading point for debris and dead animals removed from City streets gathered by municipal enslaved labor. By 1888, the lot housed two stables, two barns, a cart shed, a dwelling, and an office west of West Boundary Street. While unconfirmed, it is possible that the enslaved scavengers resided in the dwelling at the Scavenger Lot (Brooks). The lot and its associated buildings existed as late as 1898, although the buildings had been abandoned by this date (Figure 12).



Tell me your story...

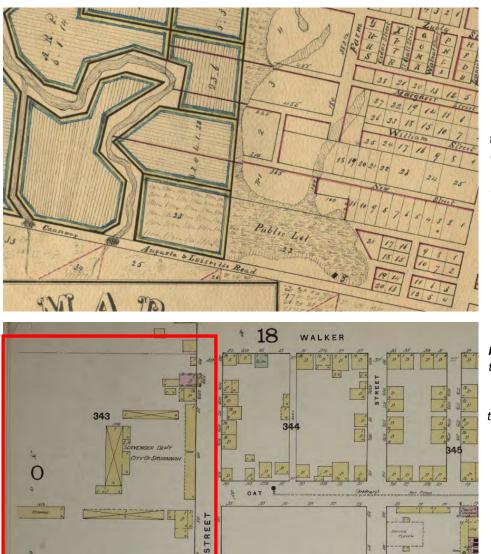


Figure 11: Excerpt from circa 1812 Map of Savannah by Col. Mossman Houston showing the location of a "Public Lot" adjacent to agricultural lots north of Louisville Road where present day Boundary Street is located (Digital Library of Georgia).

Figure 12: Excerpt from the 1888 Sanborn Map, showing the City Scavenger Lot at the terminus of Oat (Cohen) Street (Library of Congress).

Early Subdivisions and the Development of the Survey Area

At the turn of the century, Savannah's development west of the downtown core coincided with growth outside of the city limits in all directions. The erection of new homes necessitated an expansion of the city's utilitarian infrastructure to meet the demands of the city's growing population. As a result, the City of Savannah erected the Savannah Water Works Pump House in 1892 along Savannah's Springfield Canal. The property was acquired from a Mr. Walsh and included 31 acres of land formerly associated

SAVANNAHCOT



Tell me your story...

with Springfield Plantation (Brockington and Associates 32). Located at Gwinnett Street and Stiles Avenue and built in the Romanesque Revival style, the building was an early anchor of the survey area. Further, the water it distributed made the area's continued development possible as brick and concrete tunnels and cast iron piping was installed to distribute clean water to residents. To accompany the Water Works building, a spur rail line was brought to the site the same year, extending from the Central of Georgia Railroad line for the delivery of coal as the facility operated on steam power. Operational until 1940, the building is grand and architecturally unique.

By 1910, much of the street grid associated with the survey area was established (Figure 13), with the exception of the Brickyard neighborhood which only had one street by this date (presumably Pritchard Street based on its location). This was likely due to the fact that the Springfield Canal had not yet been diverted to the Savannah-Ogeechee Canal and reservoirs in this area still existed. Also by 1910, the proximity of the survey area to the canals, railroads, and expanding

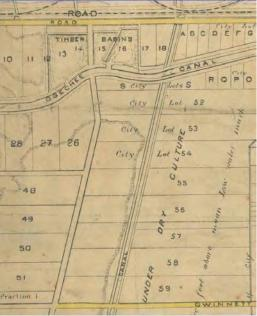


Figure 13: Excerpt from 1891 map showing divided dry culture lots west of Boundary Street (far right). Note location of lots owned by the City located below Timber Basins at Stiles and Louisville Road (City of Savannah Municipal Archives).




Figure 14: Historic postcard showing the "City Waterworks, Savannah, Ga" (City of Savannah Municipal



A Note About Place Names

Throughout the research period for this project, several place names were used to describe specific areas, neighborhoods, and clusters of houses; often interchangeably. There is a fluidity to the naming of place that is tied to memory which can change over time and be remembered in different ways.

Neighborhood histories record that the Water Works site had a pond where neighborhood children would swim (Carver Heights History) (Figure 14). As confirmed by area residents, much of the area surrounding the building came to be known informally as the "Water Works neighborhood" to include areas on both east and west of Stiles Avenue and east and west of Boundary Street (Ward 1-9). Other recorded histories have shared that the area located west of Frogtown, where Berrien and Boundary Street intersect, which was once occupied by houses to form a neighborhood, was also referred to as Water Works. One could imagine the greater connectivity that would have been provided between these areas before the construction of Interstate 16 in the 1960s. Prior, Dixon and Gwinnett Streets both connected the area as east and west of the Canal.

As part of this project, an attempt has been made to associate specific place names to specific areas (Figure 15). It should be noted, however, that many place names shown here are used interchangeably. More research may aid in further defining these designations.

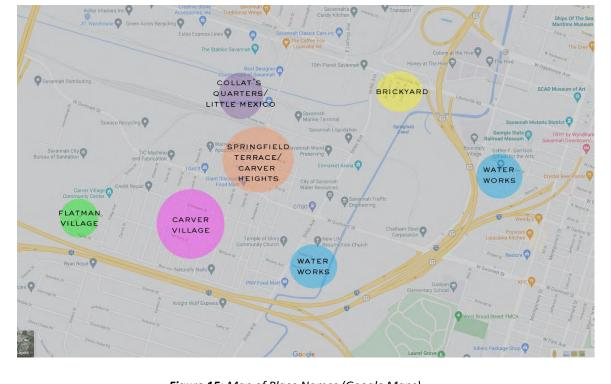


Figure 15: Map of Place Names (Google Maps).



Tell me your story...



Figure 16: 1916 Sanborn Map showing the Savannah & Northwestern Railroad Depot (left, pink) erected in place of the City Scavenger Lot and the numerous houses east and west of Boundary Street, none of which remain. West of the area historically known as Frogtown, the name Water Works was also applied to this area. Note the wooden bridge over the canal at the end of Berrien Street and the frame "commissary" building sitting on the northwest corner along a railroad spur (Library of Congress).



Tell me your story...

development of the city of Savannah, meant the area was a location of choice for industrial businesses. The 1910 map by Savannah City Engineer John Howard (Figure 17) shows the crisscross of railroad lines throughout the survey area, numbered dots for factories and industries, and tighter streets laid out for residential development.

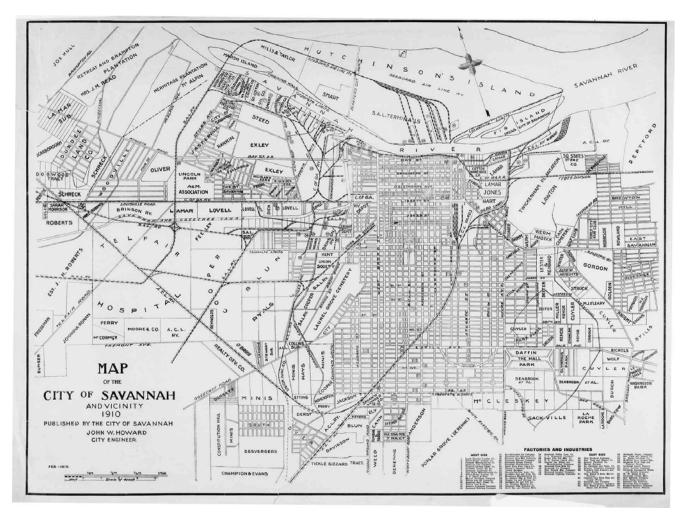


Figure 17. *City of Savannah map published by City Engineer John Howard in 1910 (University of Georgia Hargrett Rare Book and Manuscript Library).*

Early industries in close proximity to the survey area, as recorded on the 1916 Sanborn Map, included:

- Springfield Dairy at Magazine and Gwinnett streets
- Savannah Excelsior Planing Mill at Feeley and Stiles Avenue
- J. L. Highsmith Lumber Yard, west of Stiles Avenue north of Gwinnett Street (Figure 18)
- Southern Box and Timber Company at Magazine Street and Louisville Road



Tell me your story...

- Southern Fittings & Foundry company, Louisville Road
- J.T. Moore Barrel Factory, Louisville Road
- Hue Thomas Delinting Plant at Feeley and Magazine Avenue
- Savannah Water Works, Gwinnett Street and Stiles Avenue
- Seaboard Airline Railroad east of Boundary Street



Figure 18: circa 1915 Image of the J. L. Highsmith Lumber Yard at 615 Stiles Avenue. Company had rough and dressed lumber and did turning and scroll work as well as general mill work. These buildings are still extant today. (Georgia Archives).

Other nearby businesses noted in oral histories include the Ralph Bond Box Factory and the Ready Frozen Potato Factory (Carver Heights History), owned by Mr. Hastings (Orage). It is believed Hastings (previously Johnson) Street is named in his honor. In *Carver Heights: A History*, resident Richard Russell Moore recalled "...with the Seaboard Shops to the west, and the Central of Georgia shops to the east, most adults were employed by the railroads, and most owned their own homes and property" (Chatham County-Savannah Metropolitan Planning Commission 5).



Tell me your story...

By 1916, all of the streets within the survey area had been established with the exception of Brickyard and Clay streets in the Brickyard neighborhood. Many of the streets originally had different names, some of which reflected those already established within the city core to the east such as Park Avenue, Duffy Street, Waldburg Street, and Henry Street (Figure 20). By the completion of the 1939 Cadastral Survey, funded by the Works Progress Administration, all of the streets in Brickyard had been established although not all were "open" (Figure 19). Clay Street was formerly known as Crescent Street. As noted on the 1916 Sanborn map, the area to the west of Millikan Street was formerly a brickyard ruin (Figures 21-22). It is believed that the brickyard was owned by Mr. Millens at one time, which may be a version of the name Millikan.

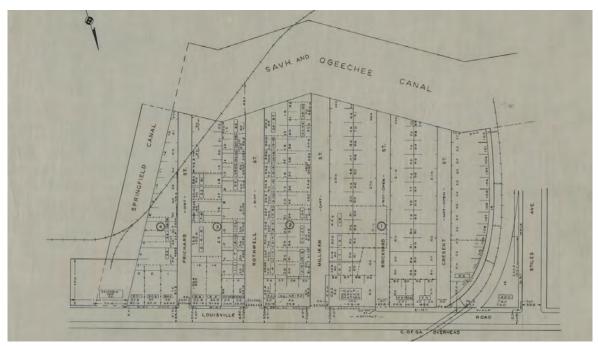


Figure 19: Williams Ward in 1939, as recorded by the Savannah Cadastral Survey. Pritchard, Rothwell, and Millikan Streets are noted as dirt streets whereas Brickyard and Crescent (Clay Street today) are shown as "Not Open" (City of Savannah Municipal Archives).

Jim Crow Era

While slavery was abolished in 1865, the post-Civil War-era South, Savannah included, functioned with a racial caste system called Jim Crow. Local, state, and national policies enforced a racial hierarchy keeping Black citizens at the bottom. For the neighborhoods in the survey area, the plantation era gave way to bustling industry but the dynamic of Black citizens working low-wage jobs living in close-proximity to their workplace remained.



Tell me your story...

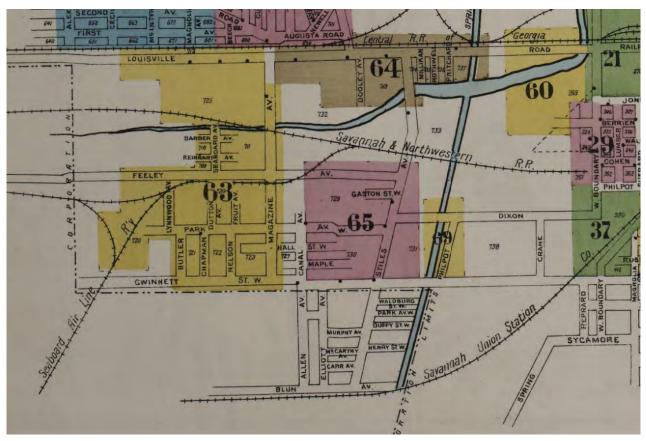
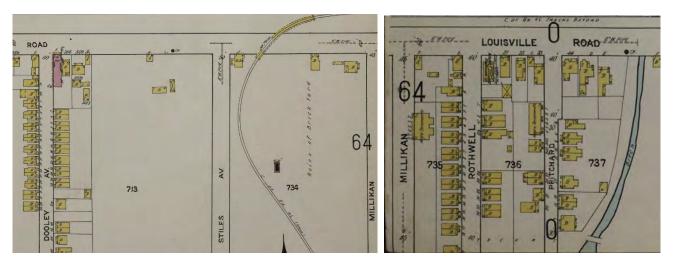


Figure 20: Excerpt from the 1916 Sanborn Map index showing the area that had developed east and west along Stiles Avenue by this date. Nearly all the street names within the survey area have different names today, with the exception of those associated with the Brickyard neighborhood (area #64 in brown) (Library of Congress).



Figures 21 and 22: Brickyard neighborhood in 1916. Note the "ruins of brick yard" and railroad spur at the southeast corner of Stiles and Louisville Road (left). Excerpts from the 1916 Sanborn Map for Savannah (Library of Congress).



Tell me your story...

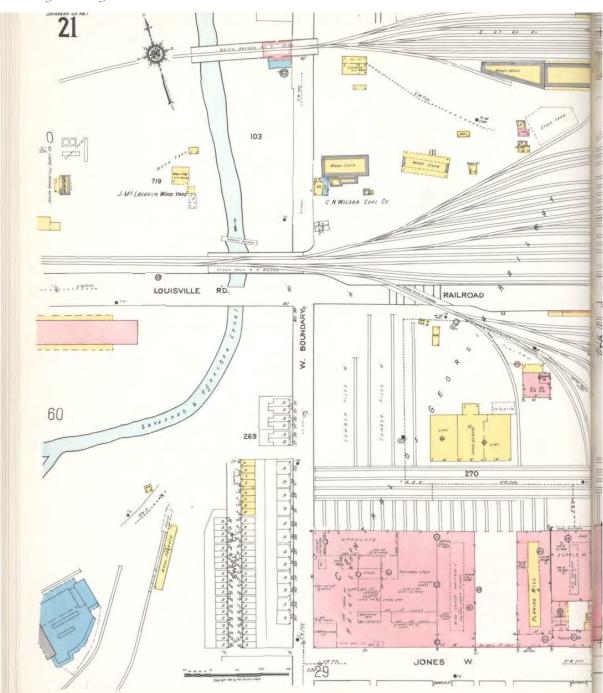


Figure 23: 1955 Sanborn Map showing the growth of the Central of Georgia Railway buildings east of Boundary Street and housing that sat west of Boundary Street that was demolished for the I-16 on ramp (Library of Congress).



Tell me your story...

At the turn of the twentieth century, additional residential development and subdivisions were created and marketed directly to people of color, such as Springfield Terrace. Although significant improvements were made to Savannah's west side to alleviate the flooding associated with much of the area's low lying elevation, these challenges coupled with the nearby industry made the land less desirable. For this reason, it had remained largely undeveloped as much of the surrounding area had been developed by this time. Marketing was done to attract Black buyers, showcasing lots connected to city utilities and the area's proximity to industrial jobs (Figures 24-25).

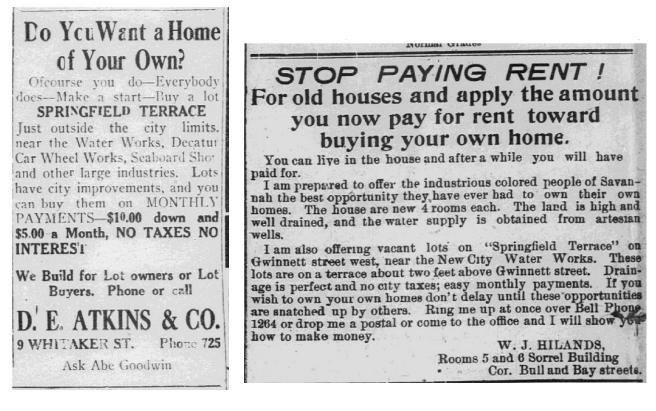


Figure 24: Advertisement from February 15, 1919 (Savannah Tribune).

Figure 25: Advertisement from April 18, 1908 (Savannah Tribune).

Racial Disparities

As residential development grew in the early-twentieth century in the survey area, like many communities of color in the United States, opportunities for housing in Savannah were not distributed equally across society. Due to the low-lying land and nearby industry, houses were marketed towards



Tell me your story...

people of low income and people of color who were not allowed or could not afford to live elsewhere in Savannah due to Jim Crow. In 1934, the Home Owner's Loan Corporation (HOLC), a federal corporation that was started to expand homeownership opportunities, utilized data to assign grades to residential neighborhoods. This "data" was primarily racial and led directly to racial residential segregation and the racial wealth gap we see today. Neighborhoods were labeled according to credit worthiness as "A" --"Best," highlighted in green were considered "minimal risk" and home loans were encouraged. "B" — "Still Desirable," "C" — Definitely Declining." Neighborhoods labeled "D" -- red -- were deemed "hazardous" with loans not obtainable, called "redlining." Due to the mix of housing and industry, not all of the survey area was given a HOLC grade, but the most of the residential areas were graded yellow --"C." The first redlining map for Savannah was created in 1929 (Mapping Inequity).

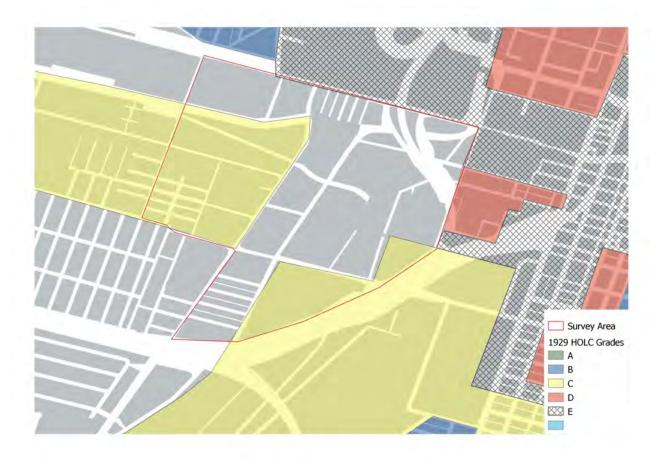


Figure 26: The 1929 HOLC grades for the City of Savannah overlaid with the survey area (Mapping Inequity).



Tell me your story...

In addition to the map labeling, a narrative description of the conditions of the area was provided. For the Canal District survey area, the HOLC narrative is inflammatory and depicts the intense level of racial discrimination endured by Savannah's African-American community. Of the more than 200 maps created nationally, the description for the survey area, including Carver Heights, is unique for the consideration of the "negro standpoint" (Mapping Inequity):

Section #12 (Yellow)...most of the section is low-lying industrial property, containing the Union Station, railroad sidings, shops and garbage dump, with canals intersecting the central portion. It is a cheap, inferior grade of property and is inhabited by a fair class of negroes and low type of white in the northwest section. The principal type of improvement is one story frame single dwellings, ranging in age from 10 to 40 years old and the majority are in poor repair. Due to the many undesirable influences affecting this section, the section was first classified as a red area; however, consensus of opinion later changed and in order to give the section the benefit of the doubt, the yellow classification was place on same. In other words, it was considered from a negro standpoint of home-ownership, rather than white, since there are more negros than whites in the neighborhood. There is no shifting population in this area and the detrimental influences are proximity of fertilizer plants, railroad shops, canals, cemeteries, dead end streets, and dumping grounds...There is no surplus of housing—neither is there a need for new housing in this section and there has been no new construction in this section in the past 15 years.

The noted "consensus of opinion...from a negro standpoint" points to a brave and resilient community who worked together to better their neighborhood circumstances. The redlining classification did, however, have lasting impacts on the survey area, reflected in a lack of new development, lack of investment, and continued racial inequities seen in the subsequent decades. These factors forced area residents to work harder to obtain basic amenities for their neighborhoods. This generational resilience brought about the later 1948 development of Carver Village adjacent to the survey area, the first subdivision exclusively for African-American homeowners in Savannah. The resilient spirit is also noted by many residents in first-hand accounts recorded in the Westside Neighborhood Documentation Project (City of Savannah Municipal Archives). Quotes from those interviews are speckled across this report.

"We were poor but it did not seem to us that we were poor." - Dorothy Law (Law, 2005)

"There was closeness in this neighborhood." - Pamela Oglesby (Oglesby, 2005)



Tell me your story...

Sense of Community

As remembered by Beatrice Lewis, there was a shirt factory on Louisville Road in 1943 and a sawmill at Stiles and Gwinnett. To the north of Louisville Road was "Tin City," a squatter's settlement established in the 1930s (not to be confused with the more commonly known Tin City off East Broad Street), and the canal was the dividing line between Carver Village and Curry Town (Carver Heights History).

FLIPPER CHAPEL AME CHURCH Cohen Near Berrien Street Pev C. S Stripling, Pastor 713 W. 42nd St., Phone 3-5038
GAINES CHAPEL AME CHURCH 628 Magnolia Street Rev. R. Richard, Pastor. Phone 3-160
HANNAH CHAPEL AME CHURCH Rev. L. W. Walker, Pastor 74342 E. Gwinnett Strect Phone 3-8290 Church at Waterworks

Figure 27: June 29, 1957 Savannah Tribune Excerpt.

Some of the oldest establishments within the survey

area are religious institutions. While many of the church buildings within the survey bounds are not the original buildings associated with the area's congregations, churches have had a continuous presence in the Brickyard, Water Works, and Springfield Terrace neighborhoods. Ms. Freddie Gardener, a resident of the survey area, has been a member of the Flipper AME Church on Pitt Street for decades. Other early churches included Hannah Chapel AME Church on Gwinnett Street, which advertised its location in the Water Works neighborhood (Figure 27). Some histories have recorded that Flipper Chapel was once Hannah Chapel (Carver Heights History). Mr. Bobby Lewis, who grew up in Brickyard, recalls the St. Marks Baptist Church on Louisville Road as a main community gathering space for the Brickyard neighbors.

"Everyone was poor but you didn't know you were poor. We were rich in so many other ways because nobody had nothing but they would share with one another." - Mae Ola Mason (Mason, 2006)

"Everybody looked out for each other... We were one big happy family." - Leona Lang (Lang, 2005)

The influx of residents west of Boundary Street in Savannah meant the need for a school. As a result, a local P.T.A. organization was formed. Initial attempts to request a school of the Board of Education failed but by 1917, the design of a new school was in the works and in 1926 the Springfield Terrace School was erected specifically for the elementary education of African-American children. The building's design took cues from the Black schools built by Julius Rosenwald across the rural South. The school was renamed in



Tell me your story...

"Everybody collectively worked for the school or volunteered to help the students at the school and the teachers, so it was one community school." - Charlsetta Williams-Orage (Williams-Orage, 2016)



honor of Pearl Lee Smith in 1958 (Figure 28). Smith was instrumental in getting the school built (City of Savannah). Prior to its construction, a one room school existed on Stiles Avenue, which operated without

Figure 28: Pearl Lee Smith School Faculty Photo, 1965 (City of Savannah Municipal Archives).

running water. This school was demolished after Springfield Terrace School was built (Carver Heights History). The Springfield Terrace School became a neighborhood institution, hosting community events and night classes for adults and serving as a draft site during World War II. The school also had a working garden, where children were taught to grow and cook food (Carver Heights History).

House Construction

Despite the area's substantial growth at the start of the twentieth century, the houses built were modest and entirely of frame construction. Many were originally duplexes, with two dwellings sharing a center party wall. As a result, some of the oldest houses in the survey area were once duplexes and today, many have been converted to single family dwellings (Figures 29 and 30).

The 1940 Savannah Census of Housing General Summary showed that three quarters of the city's African-American households were without running water, a flush toilet, bathtub or shower, or any combination of these, with 42 percent living in overcrowded conditions. Between 1945 and 1947, Savannah undertook a massive "slum clearance" initiative that likely removed many homes in the area (Farr 16). In total, the newly formed Housing Authority of Savannah demolished 784 "substandard dwellings" in the "Yamacraw district," equating to the displacement of an estimated 3,000 persons (Oglethorpe Was Right).

During World War II, Savannah's shipyards and air bases brought a new workforce to the city. By the war's end, there was a large African-American population with the means to invest in a new home (Carver Heights History). In 1948, the City of Savannah purchased land from the railroad and sold it for residential redevelopment. Originally part of Springfield Plantation, the plat was named Springfield



Tell me your story...



Figures 29 and 30: Circa 1910 houses on Rothwell Street in Brickyard that were once duplexes which have since been converted to single family homes. Note the main entrance placed off center adjacent to where a second entrance existed previously. The second entrance was likely removed when the houses were last rehabilitated.

Terrace. That same year, the Carver Village subdivision was built at the behest of the Mayor of Savannah, John G. Kennedy (Brockington and Associates 37). Developed for the exclusive use by African-Americans, the subdivision sits just south of the survey area. Construction of Flatman Village immediately followed in 1948 and the Cloverdale subdivision was erected in 1958 (Savannah Tribune 1948, 1958).

With the area's continued growth, the Springfield Terrace School was enlarged to incorporate an annex in 1952, expanding educational and community opportunities (Figure 31). Many newspaper articles show the annex was used for neighborhood events (Figure 32). The school's administration wing suffered a fire in 1971, to include the principal's office, teachers' lounge, restrooms, cafeteria, and kitchen. The wing





Figures 31 and 32: Excerpt from the Savannah Tribune, May 22, 1952 (left) and the Savannah Evening Press, May 2, 1952 (right)



Tell me your story...

Mosquito-Borne Illness

Throughout its history, the survey area has had an inextricable tie to the mosquito. Largely due to the area's association with natural springs, rice cultivation, and canal establishment, mosquitos have been ever present. The evolution of the Yellow Fever epidemic marked the first serious impact associated with the area's mosquitos. This led to the initiation of dry culture laws and subsequently the subdivision of farm lots into housing tracts.



Figure 33: Henry Rose Carter Laboratory in 1944 (City of Savannah Municipal Archives).

By the 1930s, another mosquito-borne illness was on the rise in America, malaria. Likewise deadly in the worst cases, a laboratory for studying mosquitos was set up in

Savannah by the Public Health Service in 1937 and by 1938 the City of Savannah had erected the Carter Memorial Laboratory of the United States Public Health Service using funds from the Works Progress Administration (Public Health Report). The building was named for Henry Rose Carter, the Assistant Surgeon General of the Public Health Service, who discovered that mosquitos were the hosts for the spread of yellow fever in 1900. The building had a main laboratory, a testing room, eight offices, a library, bathrooms, and a mosquito breeding room in the basement. During World War II, the building was utilized by the Malaria Control in War Area (MCWA) office, which was responsible for keeping the southeastern states free of malaria during the war, with a specific focus on protection of personnel and troops training at military bases. The MCWA also studied DDT and its use in military field operations to avoid the spread of malaria (Figure 29)(Brockington and Associates 36). The office eventually evolved into the Communicable Disease Center (now known as the Centers for Disease Control and Prevention). In the 1950s, the building became associated with the Savannah Regional Blood Center and the American Red Cross (1955 Sanborn Map). The lab sits just north of the Savannah Water Works Pump House.

The impacts of racial injustices for the residents of the survey area went beyond housing discrimination. In May of 1956, the U.S. government dumped thousands of aedes aegypti mosquitoes, a known carrier of yellow fever, from aircraft above the neighborhoods in the survey area to "determine if the mosquitoes would survive the airdrop and take blood meals from humans." The experiment was known as "Operation Big Buzz" (Army Chemical Corps). Residents were never informed of the experiment. While declassified documents share that the mosquitoes were uninfected, stories of illness exist within public memory (Landers).



Tell me your story...

was rebuilt in 1978 and expanded in 1981. In 1991, the Pearl Lee Smith Elementary School closed. After, a transitional center for students suspended or expelled was opened in the facility, which operated until 1994. In 1999, the Board of Education provided the school "as-is" to the Oglethorpe Charter School, a new middle school. The charter school utilized the facility until the fall of 2012 (Spracher 15). In 2012, the City of Savannah took over ownership of the property. Since that time, the 1952 and 1959 additions have been demolished and the building has been vacant (Harkness 15-16).

Neighborhood Commerce

While records are scarce, the survey area has consistently been home to a variety of small businesses to include corner stores and other ventures, as confirmed by area residents (Figures 34-35). These businesses were primarily clustered along the commercial corridors of Louisville Road, Gwinnett Street, and Stiles Avenue.

The 1951 City Directory for Savannah lists the Max Movsovitz Co. Inc. wholesale produce, Acme Auto Repair, and Gibb's Confectionary along Louisville Road west of Boundary Street and the Kempers Market grocery, Fabian's Confectionary, and Griffin's Garage on Gwinnett Street west of Stiles Avenue. Other oral



Figure 34 (L): Photo of Mrs. Miley (third from left), Mr and Mrs. Thomas (right), Florence Perry (black hat), and Mr. Fireman (left) at the ground breaking of a community building known as Independent Hall. The Springfield Terrace School and Kempers Market grocery are in the background, believed to be looking north at Hastings (Johnson) and Gwinnett Streets (City of Savannah Municipal Archives). **Figure 35 (R):** Groundbreaking of a community building known as Independent Hall. The Springfield Terrace School and Kempers Market grocery are in the background (City of Savannah Municipal Archives).

> "Deacon Gills had a store on the corner– there was dancing in the back." -Brickyard resident



Tell me your story...

histories have told of Gus Matthias' store at the northwest corner of Stiles Avenue and Gwinnett Street and Mayor Jones' barber shop on Stiles Avenue. Kempers Market was owned by a Jewish man and the Matthias store was owned by a Greek man. Other early remembrances record that the land where the Cloverdale community sits today, just south of the survey area, was home to the Starland Dairy cattle farm (Orage). One of the largest anchors of the survey area, Chatham Steel, developed in the early twentieth century along Dixon Street, which formerly connected Stiles Avenue with West Boundary Street (Figure 36). Today, the only building that remains from this era at Chatham Steel is believed to be the metal warehouse closest to West Boundary Street (shown in gray below).

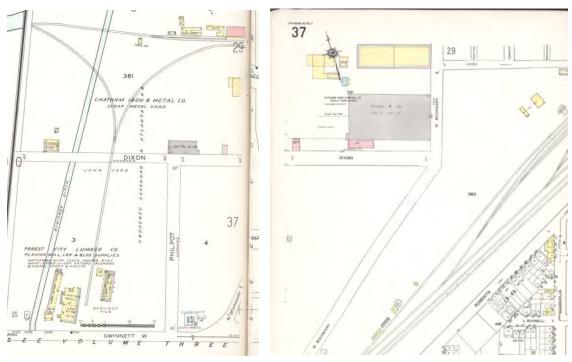


Figure 36: Excerpts from the 1955 Sanborn Map showing the original location of Chatham Iron & Metal Company (Chatham Steel) along Dixon Street, which previously connected Stiles Avenue to W. Boundary Street. Note the Forest City Lumber Co. and Philpot Street to the south (Library of Congress).

"My fondest memories revolve around when we, as children, played baseball on the Springfield Terrace ballfield." -Harold Franklin (Franklin, 2005) "I think that the whole sense of economic sustainability transcended through the neighborhood and all of the people that lived here took pride in their property and in their homes, their children were special to them." - Richard Shinhoster (Shinhoster, 2017)



Tell me your story...

The 1960s was a time of significant change. 1967, Interstate 516 was constructed as a spur off of Interstate 16. This bisected the neighborhoods around the survey area, to include the Water Works community. An elevated highway that encircles the eastern half of the survey area, the presence of the highway has had a dramatic affect on its surroundings, to include the loss of buildings, reduced connectivity within and between neighborhoods, and sound and light pollution produced by the highway.

Since the mid twentieth century, the survey area has seen the removal of many houses. Today, about half of all lots cleared previously have been infilled. Houses built in the 1950s and 60s were largely concrete block homes, many of which are considered ranch bungalows (Figures 37-38). As a result, many streets in the survey area feature houses from the 1920s adjacent to houses from the 1950s and 60s.



Figure 37: 104 Pitt Street, built circa 1967.



Figure 38: 1029 Cornwall Street, built circa 1955.

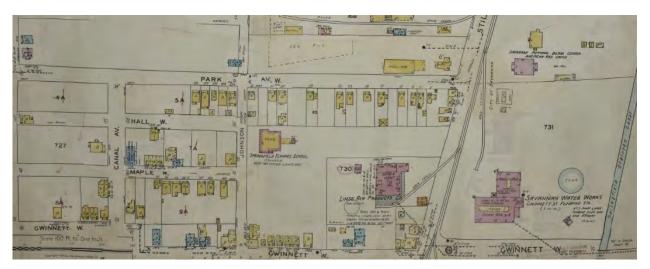


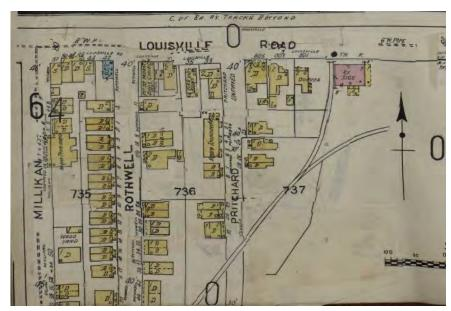
Figure 39: 1950 Sanborn Map excerpt from page 65 showing the area north of Gwinnett Street on either side of Stiles Avenue. Blue buildings represent concrete block building infill. Note the construction of the Springfield Terrace School east of Johnson Street (Hastings Street today) (Library of Congress).



Tell me your story...



Figures 40 and 41: Excerpts from the 1950 Sanborn Map Page 64 showing the Brickyard neighborhood on either side of Millikan Street (top is west, bottom is east) to include concrete block dwellings in blue. Clay Street is noted as "Crescent (Cress)" (Clay Street today) and Brickyard Street is not shown although one house faces its vicinity. Notably the area has dense house development and a masonry ice house on Louisville Road (Library of Congress).



"You had to be careful after it rained. Alligators would be in the yard. The fence was built around the canal to keep the alligators out." - Brickyard resident "The unity in the community, they are friendly... we greet each other, we feel comfortable, it's quiet and peaceful..." - Johnnie Powers (Powers, 2016)



Tell me your story...

Many older houses were reclad at this time, using brick veneer or other materials. As recorded in oral histories, there were still a handful of dirt streets, not yet paved. By 1975, many of the area's last remaining unpaved streets were paved (Carver Heights History). Since the 1970s, the neighborhoods in the survey area have remained close knit, with fewer and fewer long-term residents and homeowners with each passing decade.

The continued use of federal funds by the City of Savannah to remove structures in the name of progress in recent decades through the Federal Emergency Management Agency's (FEMA) Hazard Mitigation Grant Program funds has meant that the City has purchased flood-prone structures as a means of "managed retreat" from flood-risk areas. A recent study of national data of the voluntary buy-out program showed that buy-out properties tend to be concentrated in low-income neighborhoods of color (Elliot, et. all.) Statistically, these neighborhoods have endured decades of systematic racism and are more likely to accept the buy-outs at a greater rate. A total of 36 structures have been purchased and demolished in the survey area with this program, mostly impacting the Brickyard neighborhood (FEMA) (Figure 42).

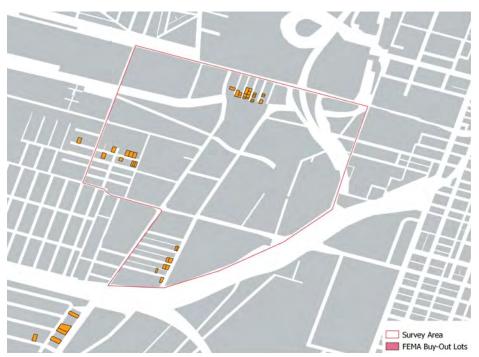


Figure 42: Map of FEMA Buy-Out lots in the survey area (SAGIS).

Within the last twenty years, the area has experienced scattered infill construction much of which is in keeping with the area's scale and street setback. Recently constructed houses are largely frame buildings covered in synthetic siding. The period with the greatest density of development, however, remains in the past.



4 Public Engagement Strategy

CANAL DISTRICT HISTORIC AND CULTURAL RESOURCES REPORT

Tell me your story...

Ethos Preservation created the public engagement strategy with the conviction that successful community engagement would be the single most important aspect to ensure the Canal District Historic Resource Survey adequately and effectively documented the historic resources in the area. Additionally, the community should be at the forefront in identification of area history that warrants historical marker recognition and future preservation efforts.

The public participation plan proposed a three-pronged approach. The first level of community engagement employed a traditional method of community outreach through established neighborhood associations. The second level engaged with established preservation and community groups. The final approach engaged with community leaders and long-term residents to identify historic resources and stories.

Neighborhood Associations:

Facilitated by City of Savannah Neighborhood Coordinators, Ethos reached out to the following neighborhood association presidents: Carver Village (Reverend Chester Ellis), Cloverdale Neighborhood Association (Ms. Malinda Gwyn), and Brickyard Neighborhood (Ms. Cheryl Bayfield). Ethos requested time at an upcoming neighborhood meeting to explain the project and how to get involved.

Due to COVID, most neighborhood meetings were canceled during the survey period. Project team members Ellen Harris and Rebecca Fenwick interviewed Reverend Chester Ellis on September 9, 2021.



Figure 43: Ethos engagement strategy.

Project team members Ellen Harris and Dwayne Stephens attended an outdoor Cloverdale Neighborhood Association meeting on September 14, 2021. Team member Ellen Harris attended the Brickyard Neighborhood Association meeting on February 13, 2022.



Tell me your story...

Ethos gathered contact information from those interested in staying engaged and provided updates to neighborhood association presidents for dissemination to the residents.

Preservation/Community Groups:

Ethos contacted Historic Savannah Foundation (interviewed 2/16/22), the Beehive Foundation (interviewed 2/17/22), Ralph Mark Gilbert Museum (interviewed 2/16/22), Coastal Heritage Society (interviewed 2/15/22), and Harambee House (contacted 2/9/22) to inform them about the project, solicit feedback and input, and offer the opportunity to participate and stay engaged.

Direct Resident Engagement:

While doing fieldwork, Ethos made efforts to dialog directly with residents on the street. Surveyors wore custom t-shirts with "tell me your story" printed in large letters on the back. Additionally, surveyors wore name badges while in the field. It was hoped that these visual gestures would create a welcoming tone and residents would feel comfortable talking with the surveyors in the field. The gesture was largely successful with many residents asking questions from their front porches; sharing their memories of the neighborhood and histories of their homes with the surveyors. They often recommended additional community members with which the surveyors should engage. Surveyors followed up with each recommendation.

Additionally, at neighborhood meetings, the team members often heard, "oh, you should talk to soand-so. She's not here tonight but she has so much knowledge." With each recommendation, the project team followed up with a phone call or knock on the door to conduct additional interviews.

In total, the project team conducted approximately 25 direct engagement contacts with residents.

"Everybody looked out for each other... we all enjoyed each other... because we were one big happy family." - Leona Lang (Lang, 2005)



Figure 44: Ethos team member surveying the Flipper Chapel AME Church at 124 Pitt St (Ethos).



5 Survey Methodology and Results

CANAL DISTRICT HISTORIC AND CULTURAL RESOURCES REPORT

Tell me your story...

The survey form was adopted from the Georgia Historic Preservation Division of the Department of Community Affairs "Historic Resources Survey Form" and abbreviated to fit the needs of the City of Savannah. The adapted form posed 37 questions including photographs, addresses, and characteristics surveyed from the public right of way. The survey was completed on the EpiCollect5 application using a smart phone. In all, 192 resources were recorded. The survey data was geolocated and associated with the appropriate parcel and official address of the county tax property record card. The field survey was completed between October 22, 2021 and February 18, 2022.

A total of 192 resources were recorded as a result of the Canal District Historic and Cultural Resources Survey. All were building resources. The resources were identified as conforming to one of the building types recognized by the Historic Preservation Division as included in the Georgia Historic Resources Survey Manual (Table 1).

Building Type	Number of Resources
Churches/ Places of Worship	7
Commercial Buildings (retail & office)	11
Educational Buildings	1
Houses	158
Industrial Buildings	12
Other Building Type	3
Railroad-Related: Freight Depot	3
Road-Related Buildings	1
Grand Total	192

Table 1: Building Types Surveyed.

In analyzing the results for property distribution by common historical time periods, there are two major periods when the surveyed resources were built include the period between 1920-1929 "Late New South/Roaring Twenties" and 1950-1959 "Cold War" (Table 2). Significant development occurred during the World War II era, however was concentrated adjacent to the survey area in the Carver Village subdivision.



Tell me your story...

Decade	Number of Resources
1880-1899	1
1900-1909	2
1910-1919	28
1920-1929	29
1930-1939	15
1940-1949	27
1950-1959	48
1960-1969	37
1970-1979	5
Grand Total	192

Table 2: Resources Surveyed by Period of Construction.



Figures 45 and 46: 1012 Hearn Street (top left) and 1013 Hearn Street (top right) are the oldest houses on the street (Ethos), which was previously known as W Henry Street as shown on this 1916 Sanborn Map excerpt (*Figure 47*).



Tell me your story...

The architectural styles in the survey area can mostly be classified as vernacular, where no academic architectural style could be determined. However, Plain-Style Ranch houses and Commercial Plain buildings accounted for a small portion of those with an expressed architectural style as defined by the Georgia Historic Preservation Division (Table 3).

Architectural Style	Number of Resources
Colonial Revival	1
Commercial Plain (early 20th Century)	8
Craftsman	2
Folk Victorian	2
No Academic Style	165
Plain-style (Ranch)	14
Richardsonian Romanesque	1

Table 3: Architectural Style of Resources Surveyed



Figure 48: Savannah Water Works Pump House at 1204 W Gwinnett Street built 1892 in the Romanesque Revival style (Ethos).





Figure 49: Savannah Water Works Pump House around 1895. The building once had a taller chimney, image looking northwest (Felder).



Figure 50: 615 Stiles Avenue built circa 1920 in the Colonial Revival style (Ethos).



Tell me your story...

There were a number of building types found in the survey area, although the majority were single family residences of various sub types.

Building Type	Number of Resources
1 TO 1.5 Story American Small House	6
1 TO 1.5 Story Bungalow (cross gable, front	60
1 TO 1.5 Story Central Hallway Cottage	7
1 TO 1.5 Story Extended Hall-Parlor	1
1 TO 1.5 Story Ranch House (alphabet, ar-	62
1 TO 1.5 Story Shotgun	12
1 TO 1.5 Story Side Hallway	1
2 Story Apartment Building	1
2 Story Mid-20th Century	1
2 Story Side Hallway	2
Unable to Determine Type	4

Table 4: Single Family House Types Surveyed.

Ranch House Type	Number of Resources
Bungalow Ranch	44
Compact Ranch	10
Linear Ranch	8

Table 5: Ranch House Types Surveyed.



Tell me your story...

House Types



Figure 51: 1002 Stiles Avenue, built circa 1910 as a Center Hall Cottage (Ethos).



Figure 52: 1111 Springfield Street built circa 1920 as a Front Gable Bungalow (Ethos).





Figure 53: 1112 Springfield Street built circa 1910 as a hip roof Shotgun House (Ethos).



Figure 54: 12 Rothwell Street, the Samuel Fuller Sr. House, built circa 1910 as a two-story Side Hall House with a later two-story shed roof addition (Ethos).





Figure 55: 1406 W Gwinnett Street, built circa 1920 as a Side Gable Duplex (Ethos).



Figure 56: 1004 Hearn Street built circa 1962 as a Linear Ranch house. The house is constructed in stamped concrete block indicative of the Modern Movement (Ethos).



Tell me your story...

Railroad Related Buildings



Figure 57: Savannah and Atlanta Railway Office and Transfer Station at 307 Louisville Road built circa 1920 (Ethos).



Figure 58: Seaboard Freight Station at 703 Louisville Road, built 1929 (Ethos).



Tell me your story...



Figure 59: Savannah & Northwestern Railroad Depot Office and Freight Depot, built circa 1910, 415 Boundary Street (Ethos).

Commercial Buildings



Figure 60: Gulf Service Station built circa 1930 at 62 Louisville Road. Similar station designs for the company can be found throughout the southeast (Ethos).





Figure 61: 1402 W Gwinnett Street built circa 1920 as a corner store. The building has been significantly modified and is today being used as a church (Ethos).



Figure 62: Commercial Building at 1416 W Gwinnett Street built circa 1940 (Ethos).





Figure 63: 615 Stiles Avenue built circa 1920 as a warehouse (Ethos).



Figure 64: Carter Memorial Laboratory at 702 Stiles Avenue built in 1938 (Ethos).



6 Recommendations for Historical Interpretation

CANAL DISTRICT HISTORIC AND CULTURAL RESOURCES REPORT


Tell me your story...

The history of the Canal District is rich, spanning many centuries and covering a wide range of historical narratives. This provides an excellent opportunity for multi-faceted historical interpretation to better share the stories of the area through interpretive signage, exhibits, public art, oral histories, and archaeological studies. The following recommendations for historical interpretation are supported by best practices in municipal preservation and community input on the places and spaces the local residents value.

Interpretive Signage

It is recommended that the walking trails associated with the Heritage Trail of the Canal District (Action Step 6) incorporate interpretive signage to allow for passersby to learn about the area's history through a series of progressive and/or chronological display panels. This could likewise be paired with a walking tour mobile phone application that could incorporate audio and visual histories, activated based on the user's real time location. The interpretation plan envisions two complementary thematic threads for educational signage: site and area history and pre-history, and natural features of the area including native flora and fauna.

Natural site features to be demarcated should be based on onsite observation along the proposed walking trail. It is recommended that interpretive markers follow the National Park Service's Wayside Exhibits: A Guide to Developing Outdoor Interpretive Exhibits.



Ne conel feir secure (from the centre (11, edition (of orealises)

Figure 65: National Park Service Wayside Exhibits guide (NPS).



Tell me your story...

Based on the historic research and stakeholder input, the following list of interpretive signage themes and potential locations is a suggested starting point for the educational signage for the survey area.

Interpretive Signage Theme (not exhaustive)	Marker Location
Native American history	Canal trail
Rice cultivation and culture	Canal trail
Rail road history	Along Louisville Road
Urban plantations and urban slavery; and Industrial slavery	Canal trail
Role of the mosquito (Yellow fever, malaria clinic, 1950s Operation May Day)	Canal trail
Evolution of the Brickyard Neighborhood	Louisville Road at Brickyard
Immigrant community and local businesses	Canal trail
Industry- lumber mills, railroad, brickyards	Canal trail
Geological evolution of area	Canal trail
Canal history- transportation, drainage, baptism, diversion	Canal trail
Evolution of place names-Springfield Terrace, Water Works, Brickyard, Collats Quarters, Little Mexico, Carver Heights, Flatman Village, Carver Village	Canal trail
Flipper AME Church	At church
Area plantations	Canal trail
Springfield Terrace neighborhood history	At Springfield Terrace
Springfield Terrace School	At school
Municipal Slavery	Canal Trail

Table 6: Historic Marker theme recommendations.

Exhibits

It is recommended that an exhibit detailing the history of the communities surrounding the Arena and Water Works Pump House site be incorporated into the fabric of the principal spaces associated with the rehabilitated Water Works Pump House and Springfield Terrace school buildings. The exhibit should be mixed media, interactive, and allow for the sharing of additional information by visitors.

Public Art/Monuments

It is recommended that public art and monuments proposed for the Canal District incorporate elements of local history, including any future mural walkways.



Tell me your story...

Oral History

It is recommended that the City continue collecting oral histories of the residents for inclusion in the Savannah History Round-Up Program through the Municipal Archives division.

Archaeology

It is recommended that archaeology surveys be conducted in select areas to discover more about lesser -known histories including Native American history, urban slavery, municipal slavery, etc. Potential sites include:

- "Scavenger's Lot" on West Boundary Street
- Savannah-Ogeechee Canal

Luckily, there are numerous public and private grants available to support the implementation of these recommendations. Any sites that are already listed on the National Register of Historic Places, like the Water Works building and Springfield Terrace School, are eligible for grants through the National Park Service. The National Endowment for the Humanities supports gathering and preserving historical information through oral histories. The National Endowment for the Arts provides funding for public art/monuments. The Institute of Museum and Library Services support exhibits and display of information to the public. The City of Savannah's status as a Certified Local Government, is also helpful in applying for federal grants, illustrating the municipality's dedication to preservation.

In the private sector, the African American Cultural Heritage Action Fund from the National Trust for Historic Preservation exists for the uncovering of untold stories specifically tied to Black history in America. The National Trust also supports the National Fund for Sacred Places, which provides financial and technical support for historic houses of worship. The Mellow Foundation offers grants to support a wide grant of programs for the arts and humanities, and currently is looking to fund projects that address historic inequities for which the survey area would be a great candidate.

It is recommended that grants be sought to allow for more comprehensive historic research to be conducted and for the sharing of this information with the public through educational efforts, physical exhibits, trail interpretive panels, and/or a walking tour mobile phone application.



7 Recommendations on Additional Preservation Efforts

CANAL DISTRICT HISTORIC AND CULTURAL RESOURCES REPORT

Tell me your story...

Expand Study Area Boundaries

The survey area is made up of a large number of historic resources that together are significant as some of the oldest houses built for and by African-Americans from the turn of the century west of downtown Savannah. The boundary was determined by the residents participating in the Canal District master planning process. Within the survey area, there are multiple housing clusters. Names associated with communities include Springfield Terrace, Water Works, and Brickyard. Of these, only the Brickyard community is captured entirely by the survey bounds. Both the Springfield Terrace and Water Works communities extend beyond the survey bounds as these names are also applied to the area between the survey bounds and Carver Village to the west, as well as the area west of Magazine Street. While recommendations listed here can be applied to areas beyond the survey's bounds, it is recommended that the study area be expanded to the area previously owned by the Clay family, approximately from the Savannah River to Ogeechee Road. This particularly includes 151 properties in the area west of Stiles Avenue and east of Carver Village, 186 properties area west of Magazine Street, which includes Collat's Quarters and Little Mexico, and all of Cloverdale/Bel-Air.





Tell me your story...

Design Overlay

It is recommended that a design overlay be established for the Canal District, consistent with Action Step 7.

The recent construction of the City of Savannah Enmarket Arena and the anticipated rehabilitation of the Savannah Water Works Pump House will mean greater development interest and pressure along the Stiles Avenue commercial corridor. As properties change hands and the area evolves, it will be important that infill construction along the area's arterial roadways be sensitive to the mass, scale, and density of the surrounding small scale residential communities. The large commercial lot that is located at the southwest corner of Stiles and Gwinnett Street, for example, is ripe for redevelopment. Since the turn of the century, the area has been occupied by dense residential development along side streets paired with clusters of small commercial buildings at major intersections divided by expansive lots with clusters of small industrial buildings. This pattern of development existed along both Stiles Avenue and Gwinnett Street. Overlay standards should consider the restoration of smaller lots at major intersections and limit the mass and scale of new buildings along the commercial corridors as a whole so as to not overwhelm the small-scale residential areas in close proximity to these corridors. A highly used pedestrian corridor, buildings should be oriented to Stiles Avenue with parking relegated to the rear of building lots.

The design overlay should also address the small scale residential clusters in the area by limiting building height, footprint, and lot size.

Conservation Districts

It is recommended that conservation districts be established for the Springfield Terrace, Water Works, and Brickyard neighborhoods west of the Interstate. This will require property owners who wish to demolish buildings over 40 years of age to petition the Savannah Historic Preservation Commission for approval. This would not initiate design review or impose any other regulation of these areas, which may be seen as an undue burden for those with limited incomes. Further, this would not prevent incompatible infill on lots that are currently vacant or on lots with houses that are less than 50 years old. By retaining the historic houses in these areas, the area's remaining historic buildings will be retained and the scale and density of these neighborhoods will remain largely intact. The process for establishing Conservation Districts in Savannah is outlined in Section 3.16 of the City's Zoning Ordinance.



Tell me your story...

Historic Property Overlays

It is recommended that the following resources be designated as a local historic properties, per Section 3.17 of the City's new Zoning Ordinance:

- Flipper Chapel AME Church, 124 Pitt Street
- Springfield Terrace/Pearl Lee Smith School, Hastings Street
- Savannah Water Works Pump House, 1204 W Gwinnett Street
- City Garbage Crematory, 706 Stiles Avenue
- Henry R. Carter Memorial Laboratory, 702 Stiles Avenue
- Gulf Service Station, Louisville Road
- Seaboard Freight Station, 703 Louisville Road
- Savannah and Atlanta Railway Office and Transfer Station, 307 Louisville Road
- Savannah & Northwestern Railroad Depot, 415 Boundary Street

Listing on the National Register of Historic Places

There are three resources within the survey area listed on the National Register of Historic Places: Savannah-Ogeechee Canal, Springfield Terrace/Pearl Lee Smith School, Hastings Street, and the Savannah Water Works Pump House, 1204 W Gwinnett Street.

It is recommended the City of Savannah pursue listing on the National Register of Historic Places for the following properties:

- Springfield Canal
- Henry R. Carter Memorial Laboratory, 702 Stiles Avenue

Additionally, the following privately owned properties have been determined eligible for listing:

• J. Highsmith Lumber Yard and Associated Outbuildings, 615 Stiles Avenue

It is recommended that a Multiple Property Listing on the National Register of Historic Places be pursued for the following non-contiguous, yet historically related, railroad-related historic buildings:

- Seaboard Freight Station, 703 Louisville Road
- Savannah and Atlanta Railway Office and Transfer Station, 307 Louisville Road
- Savannah & Northwestern Railroad Depot, 415 Boundary Street



Tell me your story...

It's important to note that 703 Louisville Road was recently rezoned with conditions, which included allowing the demolition of the historic building. This approval highlights the need for additional preservation measures in the area that contribute to its preservation and limit the erasure of built heritage that tell the story of the area.

Oral History

The research and community engagement associated with this project has shown that there is very little understanding in the wider Savannah community of the evolution and history associated with the survey area. Much of the research associated with this project has connected stories and pieces of research performed by unconnected individuals. Thus, it is clear that much of what has been compiled only "scratches the surface" of the history of the area within the survey bounds. After speaking with many long-time residents who are aging, it is recommended that oral history interviews for inclusion in the Savannah History Round-Up Program be performed with the following people: James Graham and Bobby Lewis of the Brickyard neighborhood and Ms. Freddie of Springfield Terrace. This, paired with more indepth research into the stories related to the area's ties to African-American history, will allow for a complete story to be told. Much of the area's early plantation era history is well documented, whereas the area's early enslaved communities and transition to turn of the century development by and for African-American residential neighborhoods remains less clear. The information gathered through these oral histories would inform the interpretive signage, exhibits, and public art.

"We are still trying to make this a better place to live for people of all ages." - Essie Richards (Richards, 2005)



8A Appendix– Survey Cards

CANAL DISTRICT HISTORIC AND CULTURAL RESOURCES REPORT



Resource Category	Building
Resource Number	1
Property Number	1
Photo 1	
Photo 2	
Photo 3	
Photo 4	
Property Name	
Address	1006 Hearn Street
Use (original, subsequent, current)	Residential
Date of Construction	1967
Building Type	Houses
House Type	Single-family House

Single-Family House Type	1 TO 1.5 STORY Ranch House (alphabet, architect designed,
	bungalow ranch, compact, courtyard, linear, rambling)
If Ranch House (select type)	Compact
Architectural Style	Plain-Style (Ranch & split-level)
Number of Stories	1
Roof Type	Нір
Roof Material	Asphalt (composition) shingle
Chimney (number of)	0
Chimney Material	
Construction System	Masonry
Foundation Type	Slab
Foundation Material	Concrete poured
Exterior Material	Concrete
Window (Type, pattern, material)	1/1 replacement
Porch	1 Story front
Porch 2	
Porch Enclosure	
Back Porch (if visible)	
Carport and/or Garage Form	
Carport/Garage Status	
Carport/Garage Size	
Carport/Garage Enclosure	
Outbuildings	Non-historic outbuilding observed
Outbuilding Records (type, use, exterior material)	Storage shed
Setting/Grounds Notes	Parking pad
Additional Notes	At end of street

Resource Category	Building
Resource Category Resource Number	2
Property Number	2
Photo 1	
Photo 2	<image/>

Photo 3	
Photo 4	
Property Name	
Address	1002 Hearn Street
Use (original, subsequent, current)	Residential
Date of Construction	1968
Building Type	Houses
House Type	Single-family House
Single-Family House Type	1 TO 1.5 STORY Ranch House (alphabet, architect designed, bungalow ranch, compact, courtyard, linear, rambling)
If Ranch House (select type)	Compact
Architectural Style	Plain-Style (Ranch & split-level)
Number of Stories	1
Roof Type	Нір
Roof Material	Asphalt (composition) shingle
Chimney (number of)	1
Chimney Material	Other
Construction System	Masonry
Foundation Type	Continuous
Foundation Material	Concrete Block
Exterior Material	Concrete
Window (Type, pattern, material)	2/2 aluminum and a fixed replacement picture window
Porch	1 Story front
Porch 2	
Porch Enclosure	
Back Porch (if visible)	
Carport and/or Garage Form	Attached
Carport/Garage Status	Non-Historic
Carport/Garage Size	1-car
Carport/Garage Enclosure	
Outbuildings	No outbuildings

Ethos Preservation

Outbuilding Records (type, use,	
exterior material)	
Setting/Grounds Notes	
Additional Notes	

Resource Category Resource Number	Building
Resource Number	3 3
Property Number	3
Property Number Photo 1	
Photo 2	

Photo 3	
	and the second
Photo 4	
Property Name	
Address	1007 Hearn Street
Use (original, subsequent, current)	Residential
Date of Construction	1966
Building Type	Houses
House Type	Single-family House
Single-Family House Type	1 TO 1.5 STORY Ranch House (alphabet, architect designed, bungalow ranch, compact, courtyard, linear, rambling)
If Ranch House (select type)	Bungalow ranch
Architectural Style	No Academic Style
Number of Stories	1
Roof Type	Hip
Roof Type	Hip

Roof Material	
Chimney (number of)	1
Chimney Material	Concrete block
Construction System	Masonry
Foundation Type	Slab
Foundation Material	Concrete poured
Exterior Material	Concrete
Window (Type, pattern, material)	Replacement, fixed, aluminum
Porch	1 Story front
Porch 2	
Porch Enclosure	
Back Porch (if visible)	
Carport and/or Garage Form	
Carport/Garage Status	
Carport/Garage Size	
Carport/Garage Enclosure	
Outbuildings	Non-historic outbuilding observed
Outbuilding Records (type, use,	Small outbuilding with porch
exterior material)	
Setting/Grounds Notes	
Additional Notes	Bungalow ranch

Resource Category	Building
Resource Number	4
Property Number	4
Photo 1	
Photo 2	<image/>

Photo 3	<image/>
Photo 4	
Property Name	1009 1/2 Hearn Street East
Address	1009 Hearn Street
Use (original, subsequent, current)	Residential
Date of Construction	1967
Building Type	Houses
House Type	Single-family House
Single-Family House Type	1 TO 1.5 STORY Ranch House (alphabet, architect designed, bungalow ranch, compact, courtyard, linear, rambling)
If Ranch House (select type)	Bungalow ranch
Architectural Style	No Academic Style
Number of Stories	1
Roof Type	Нір
Roof Material	Asphalt (composition) shingle
Chimney (number of)	0
Chimney Material	
Construction System	Masonry
Foundation Type	Slab
Foundation Material	Concrete poured
Exterior Material	Stucco
Window (Type, pattern, material)	Metal, double hung,
Porch	1 Story front
Porch 2	
Porch Enclosure	Screened
Back Porch (if visible)	
Carport and/or Garage Form	None Present
Carport/Garage Status	
Carport/Garage Size	
Carport/Garage Enclosure	
Outbuildings	No outbuildings

Ethos Preservation

Outbuilding Records (type, use, exterior material)	
Setting/Grounds Notes	Last house before canal
Additional Notes	

Resource Category	Building
Resource Number	5
Property Number	5
Photo 1	<image/>
Photo 2	
Photo 3	
Photo 4	
Property Name	
Address	1005 Hearn Street
Use (original, subsequent, current)	Residential
Date of Construction	1963
Building Type	Houses
House Type	Single-family House
Single-Family House Type	1 TO 1.5 STORY Ranch House (alphabet, architect designed, bungalow ranch, compact, courtyard, linear, rambling)
If Ranch House (select type)	Bungalow ranch
Architectural Style	No Academic Style
Number of Stories	1
Roof Type	Нір
Roof Material	Asphalt (composition) shingle
Chimney (number of)	1
Chimney Material	Concrete block
Construction System	Masonry
Foundation Type	Slab
Foundation Material	Concrete Block
Exterior Material	Brick, Concrete
Window (Type, pattern, material)	Fixed, 2/2 double hung steel
Porch	1 Story front
Porch 2	
Porch Enclosure	
Back Porch (if visible)	

Carport and/or Garage Form	
Carport/Garage Status	
Carport/Garage Size	
Carport/Garage Enclosure	
Outbuildings	
Outbuilding Records (type, use, exterior material)	
Setting/Grounds Notes	
Additional Notes	

Resource Category	Building
Resource Number	6
Property Number	6
Photo 1	
Photo 2	
Photo 3	
Photo 4	
Property Name	
Address	1007 Hearn Street
Use (original, subsequent, current)	Residential
Date of Construction	1968
Building Type	Houses
House Type	Single-family House
Single-Family House Type	1 TO 1.5 STORY Ranch House (alphabet, architect designed, bungalow ranch, compact, courtyard, linear, rambling)
If Ranch House (select type)	Bungalow ranch
Architectural Style	No Academic Style
Number of Stories	1
Roof Type	Нір
Roof Material	Asphalt (composition) shingle
Chimney (number of)	0
Chimney Material	
Construction System	Masonry
Foundation Type	Slab
Foundation Material	Concrete Block
Exterior Material	Concrete
Window (Type, pattern, material)	2/2 double hung Streeteel
Porch	1 Story front
Porch 2	
Porch Enclosure	
Back Porch (if visible)	

No outbuildings
-

Resource Category	Building
Resource Number	7
Property Number	7
Photo 1	
Photo 2	
Photo 3	
Photo 4	
Property Name	1009 Hearn Street West
Address	1009 Hearn Street
Use (original, subsequent, current)	Residential
Date of Construction	1950
Building Type	Houses
House Type	Single-family House
Single-Family House Type	1 TO 1 STORY Bungalow (cross gable, front gable, side gable, or hip)
If Ranch House (select type)	
Architectural Style	No Academic Style
Number of Stories	1
Roof Type	Gable (cross, front, multi or side)
Roof Material	Asphalt (composition) shingle
Chimney (number of)	1
Chimney Material	Concrete block
Construction System	Masonry
Foundation Type	Continuous
Foundation Material	Concrete Block
Exterior Material	Concrete
Window (Type, pattern, material)	6/1 double hung vinyl
Porch	1 Story front
Porch 2	
Porch Enclosure	Screened

Back Porch (if visible)	
Carport and/or Garage Form	Attached
Carport/Garage Status	Non-Historic
Carport/Garage Size	
Carport/Garage Enclosure	
Outbuildings	
Outbuilding Records (type, use, exterior material)	
Setting/Grounds Notes	
Additional Notes	

Resource Category	Building
Resource Number	8
Property Number	8
Property Number Photo 1	
Photo 2	

Photo 3	
FIIOLO S	
Photo 4	
Property Name	
Address	1011 Hearn Street
Use (original, subsequent, current)	Residential
Date of Construction	1950
Building Type	Houses
House Type	Single-family House
Single-Family House Type	1 TO 1.5 STORY Ranch House (alphabet, architect designed,
If Denich House (as lost time)	bungalow ranch, compact, courtyard, linear, rambling)
If Ranch House (select type)	Bungalow ranch
Architectural Style Number of Stories	No Academic Style
Roof Type	Hip
Roof Material	Asphalt (composition) shingle
Chimney (number of)	1
Chimney Material	Concrete block
Construction System	Masonry
Foundation Type	Slab
Foundation Material	Concrete poured
Exterior Material	Concrete
Window (Type, pattern, material)	Double hung, one over one, vinyl
Porch	1 Story front
Porch 2	
Porch Enclosure	
Back Porch (if visible)	
Carport and/or Garage Form	
Carport/Garage Status	
Carport/Garage Size	
Carport/Garage Enclosure	
· · · · · · · · · · · · · · · · · · ·	

Outbuildings	
Outbuilding Records (type, use,	
exterior material)	
Setting/Grounds Notes	
Additional Notes	

Resource Category Resource Number	Building
Resource Number	9
Property Number	9
Photo 1	
Photo 2	<image/>

Photo 3	
	The second s
Photo 4	
Property Name	
Address	1015 Hearn Street
Use (original, subsequent, current)	Residential
Date of Construction	1970
Building Type	Houses
House Type	Single-family House
Single-Family House Type	1 TO 1.5 STORY Ranch House (alphabet, architect designed,
	bungalow ranch, compact, courtyard, linear, rambling)
If Ranch House (select type)	Bungalow ranch
Architectural Style	No Academic Style
Number of Stories	
Roof Type Roof Material	Hip Asphalt (composition) shingle
Chimney (number of)	0
Chimney Material	0
Construction System	Masonry
Foundation Type	Slab
Foundation Material	Concrete poured
Exterior Material	Concrete
Window (Type, pattern, material)	Double hung, aluminum, 2 over 2
Porch	1 Story front
Porch 2	
Porch Enclosure	
Back Porch (if visible)	
Carport and/or Garage Form	
Carport/Garage Status	
Carport/Garage Size	
Carport/Garage Enclosure	

Outbuildings	
Outbuilding Records (type, use,	
exterior material)	
Setting/Grounds Notes	
Additional Notes	

Resource Category	Building
Resource Number	10
Property Number	10
Photo 1	
Photo 2	<image/>
Photo 3	
Photo 4	
Property Name	
Address	1012 Hearn Street
Use (original, subsequent, current)	Residential
Date of Construction	1910
Building Type	Houses
House Type	Single-family House

Single-Family House Type	1 TO 1.5 STORY Shotgun
If Ranch House (select type)	
Architectural Style	Folk Victorian
Number of Stories	1
Roof Type	Нір
Roof Material	Asphalt (composition) shingle
Chimney (number of)	1
Chimney Material	
Construction System	Wood
Foundation Type	Pier/Post (no infill)
Foundation Material	Brick
Exterior Material	"Synthetics (vinyl, tarpaper, asbestos, etc)"
Window (Type, pattern, material)	2/2 replacement aluminum
Porch	1 Story front
Porch 2	
Porch Enclosure	
Back Porch (if visible)	
Carport and/or Garage Form	
Carport/Garage Status	
Carport/Garage Size	
Carport/Garage Enclosure	
Outbuildings	Historic outbuildings observed
Outbuilding Records (type, use,	Streetorage shed
exterior material)	
Setting/Grounds Notes	Chain link fence, brick entryway piers
Additional Notes	Pyramidal roof, asphalt shingle. Foundation covered by corrugated metal

Resource Category	Building
Resource Number	11
Property Number	11
Photo 1	
Photo 2	<image/>

Photo 3	
Photo 4	
Property Name	
Address	1045 Hearn Street
Use (original, subsequent, current)	Residential
Date of Construction	1930
Building Type	Houses
House Type	Single-family House
Single-Family House Type	1 TO 1.5 STORY Bungalow (cross gable, front gable, side gable, or hip)
If Ranch House (select type)	
Architectural Style	No Academic Style
Number of Stories	1
Roof Type	Gable (cross, front, multi or side)
Roof Material	NULLAsphalt (composition) shingle
Chimney (number of)	1
Chimney Material	Stuccoed masonry
Construction System	Wood Disa (Dest (no infill)
Foundation Type Foundation Material	Pier/Post (no infil)
Exterior Material	Brick
Window (Type, pattern, material)	Wood Double hung, 6over6, wood
Porch	1 Story front
Porch 2	
Porch Enclosure	
Back Porch (if visible)	
Carport and/or Garage Form	
Carport/Garage Status	
Carport/Garage Size	
Carport/Garage Enclosure	

Outbuildings	
Outbuilding Records (type, use,	
exterior material)	
Setting/Grounds Notes	
Additional Notes	Front gable roof, original windows. Both concrete block and
	brick piers. Cute cat.

Resource Category	Building
Resource Number	12
Property Number	12
Photo 1	
Photo 2	<image/>
Photo 3	
Photo 4	
Property Name	
Address	1013 Hearn Street
Use (original, subsequent, current)	Residential
Date of Construction	1910
Building Type	Houses
House Type	Single-family House

Single-Family House Type	1 TO 1.5 STORY Shotgun
If Ranch House (select type)	
Architectural Style	No Academic Style
Number of Stories	1
Roof Type	Нір
Roof Material	Asphalt (composition) shingle
Chimney (number of)	1
Chimney Material	Stuccoed masonry
Construction System	Wood
Foundation Type	Pier/PoStreet (with infill)
Foundation Material	Brick
Exterior Material	"Synthetics (vinyl, tarpaper, asbestos, etc)"
Window (Type, pattern, material)	6/6 double hung vinyl
Porch	1 Story front
Porch 2	
Porch Enclosure	
Back Porch (if visible)	
Carport and/or Garage Form	
Carport/Garage Status	
Carport/Garage Size	
Carport/Garage Enclosure	
Outbuildings	No outbuildings
Outbuilding Records (type, use,	
exterior material)	
Setting/Grounds Notes	
Additional Notes	Hipped pyramidal roof

Resource Category	Building
Resource Number	13
Property Number	13
Photo 1	
Photo 2	
Photo 3	
Photo 4	
Property Name	
Address	1147 Hearn Street
Use (original, subsequent, current)	Residential
Date of Construction	1970
Building Type	Houses
House Type	Duplex

If Ranch House (select type) Architectural Style	or hip) No Academic Style
Architectural Style	No Academic Style
	No Academic Style
Number of Stories	1
Roof Type	Gable (cross, front, multi or side)
Roof Material	Asphalt (composition) shingle
Chimney (number of)	0
Chimney Material	
Construction System	Wood
Foundation Type	Continuous
Foundation Material	Concrete Block
Exterior Material	"Synthetics (vinyl, tarpaper, asbestos, etc)"
Window (Type, pattern, material)	1/1 double hung vinyl
Porch	1 Story front
Porch 2	
Porch Enclosure	
Back Porch (if visible)	
Carport and/or Garage Form	None Present
Carport/Garage Status	
Carport/Garage Size	
Carport/Garage Enclosure	
Outbuildings	
Outbuilding Records (type, use,	
exterior material)	
Setting/Grounds Notes	
Additional Notes	Duplex. Front gable asphalt

Resource Category	Building
Resource Number	14
Property Number	14
Photo 1	
Photo 2	<image/>

Photo 3	<image/>
Photo 4	
Property Name	
Address	1150 Hearn Street
Use (original, subsequent, current)	Residential
Date of Construction	1946
Building Type	Houses
House Type	Single-family House
Single-Family House Type	1 TO 1.5 STORY Bungalow (cross gable, front gable, side gable, or hip)
If Ranch House (select type)	
Architectural Style	No Academic Style
Number of Stories	1
Roof Type	Gable (cross, front, multi or side)
Roof Material	Asphalt (composition) shingle
Chimney (number of)	0
Chimney Material	
Construction System	Wood
Foundation Type	Pier/PoStreet (with infill)
Foundation Material	Brick
Exterior Material	Wood
Window (Type, pattern, material)	Double hung, 2 over 2, aluminum
Porch	1 Story front
Porch 2	
Porch Enclosure	
Back Porch (if visible)	
Carport and/or Garage Form	
Carport/Garage Status	
Carport/Garage Size	
Carport/Garage Enclosure	

Outbuildings	
Outbuilding Records (type, use,	
exterior material)	
Setting/Grounds Notes	
Additional Notes	

Resource Category	Building
Resource Number	15
Property Number	15
Photo 1	
Photo 2	
Photo 3	
Photo 4	
Property Name	
Address	1152 Hearn Street
Use (original, subsequent, current)	Residential
Date of Construction	1940
Building Type	Houses
House Type	Single-family House

Single-Family House Type	1 TO 1.5 STORY Bungalow (cross gable, front gable, side gable,
	or hip)
If Ranch House (select type)	
Architectural Style	No Academic Style
Number of Stories	1
Roof Type	Gable (cross, front, multi or side)
Roof Material	Asphalt (composition) shingle
Chimney (number of)	1
Chimney Material	Stuccoed masonry
Construction System	Wood
Foundation Type	Pier/Post (no infill)
Foundation Material	Brick
Exterior Material	Wood
Window (Type, pattern, material)	2/2 replacement aluminum
Porch	1 Story front
Porch 2	
Porch Enclosure	
Back Porch (if visible)	
Carport and/or Garage Form	
Carport/Garage Status	
Carport/Garage Size	
Carport/Garage Enclosure	
Outbuildings	
Outbuilding Records (type, use,	
exterior material)	
Setting/Grounds Notes	
Additional Notes	Historic porch with replacement posts on block foundation. Rear shed roof screen porch. Front gable roof in asphalt shingles

Resource Category	Building
Resource Number	16
Property Number	16
Photo 1	
Photo 2	
Photo 3	
Photo 4	
Property Name	
Address	1146 Hearn Street
Use (original, subsequent, current)	Residential
Date of Construction	1946
Building Type	Houses
House Type	Single-family House

Single-Family House Type	1 TO 1.5 STORY Ranch House (alphabet, architect designed,
	bungalow ranch, compact, courtyard, linear, rambling)
If Ranch House (select type)	Bungalow ranch
Architectural Style	No Academic Style
Number of Stories	1
Roof Type	Gable (cross, front, multi or side)
Roof Material	Asphalt (composition) shingle
Chimney (number of)	0
Chimney Material	
Construction System	Masonry
Foundation Type	Continuous
Foundation Material	Concrete Block
Exterior Material	Concrete , Wood
Window (Type, pattern, material)	6/6 double hung sash wood
Porch	1 Story front
Porch 2	
Porch Enclosure	Screened
Back Porch (if visible)	
Carport and/or Garage Form	
Carport/Garage Status	
Carport/Garage Size	
Carport/Garage Enclosure	
Outbuildings	Historic outbuildings observed
Outbuilding Records (type, use,	Storage shed
exterior material)	
Setting/Grounds Notes	
Additional Notes	Second entry on side facade. Porch is recessed on front facade. Front gable roof in asphalt shingle.

Resource Category	Building
Resource Number	17
Property Number	17
Photo 1	
Photo 2	
Photo 3	
Photo 4	
Property Name	
Address	1151 Hearn Street
Use (original, subsequent, current)	Residential
Date of Construction	1940
Building Type	Houses
House Type	Single-family House

Style ront, multi or side) osition) shingle
ront, multi or side)
ront, multi or side)
osition) shingle
ics (vinyl, tarpaper, asbestos, etc)"
ble hung

Resource Category	Building
Resource Number	18
Property Number	15
Photo 1	
Photo 2	
Photo 3	
Photo 4	
Property Name	
Address	1216 Stiles Avenue
Use (original, subsequent, current)	Residential
Date of Construction	1918
Building Type	Houses
House Type	Single-family House

Single-Family House Type	1 TO 1.5 STORY Bungalow (cross gable, front gable, side gable,
	or hip)
If Ranch House (select type)	
Architectural Style	No Academic Style
Number of Stories	1
Roof Type	Gable (cross, front, multi or side)
Roof Material	Asphalt (composition) shingle
Chimney (number of)	1
Chimney Material	Brick
Construction System	Wood
Foundation Type	Pier/Post (no infill)
Foundation Material	Brick
Exterior Material	"Synthetics (vinyl, tarpaper, asbestos, etc)", Wood
Window (Type, pattern, material)	Boarded
Porch	1 Story front
Porch 2	
Porch Enclosure	Infilled with walls
Back Porch (if visible)	
Carport and/or Garage Form	
Carport/Garage Status	
Carport/Garage Size	
Carport/Garage Enclosure	
Outbuildings	
Outbuilding Records (type, use,	
exterior material)	
Setting/Grounds Notes	Corner lot
Additional Notes	Front gable asphalt shingle. Front Corner addition. Condemned.

Resource Category	Building
Resource Number	19
Property Number	17
Photo 1	
Photo 2	<image/>

Photo 3	
Photo 4	
Property Name	
Address	1149 Hearn Street
Use (original, subsequent, current)	Residential
Date of Construction	1940
Building Type	Houses
House Type	Single-family House
Single-Family House Type	1 TO 1.5 STORY Bungalow (cross gable, front gable, side gable, or hip)
If Ranch House (select type)	
Architectural Style	No Academic Style
Number of Stories	1
Roof Type	Gable (cross, front, multi or side)
Roof Material	Asphalt (composition) shingle
Chimney (number of)	0
Chimney Material	
Construction System	
Foundation Type Foundation Material	Pier/PoStreet (with infill)
	Brick
Exterior Material	Wood 6:6 wood
Window (Type, pattern, material) Porch	1 Story front
Porch 2	
Porch Enclosure	
Back Porch (if visible)	
Carport and/or Garage Form	
Carport/Garage Status	
Carport/Garage Size	
Carport/Garage Enclosure	

Outbuildings	
Outbuilding Records (type, use,	
exterior material)	
Setting/Grounds Notes	
Additional Notes	

Resource Category	Building
Resource Number	20
Property Number	18
Photo 1	
Photo 2	<image/>
Photo 3	Randara Marina Variana, and a contract and an an
Photo 4	
Dronorty Nomo	
Property Name	
Property Name Address	1004 Hearn Street
Address	1004 Hearn Street Residential
Address Use (original, subsequent, current)	Residential
Address	

Single-Family House Type	1 TO 1.5 STORY Ranch House (alphabet, architect designed,
	bungalow ranch, compact, courtyard, linear, rambling)
If Ranch House (select type)	Compact
Architectural Style	Plain-Style (Ranch & split-level)
Number of Stories	1
Roof Type	Нір
Roof Material	Asphalt (composition) shingle
Chimney (number of)	0
Chimney Material	
Construction System	Masonry
Foundation Type	Continuous
Foundation Material	Concrete Block
Exterior Material	Concrete
Window (Type, pattern, material)	1/1 replacement
Porch	1 Story front
Porch 2	1 Story front
Porch Enclosure	
Back Porch (if visible)	
Carport and/or Garage Form	
Carport/Garage Status	
Carport/Garage Size	
Carport/Garage Enclosure	
Outbuildings	
Outbuilding Records (type, use,	
exterior material)	
Setting/Grounds Notes	Handicap accessible ramp and chain link fence. Rear porch.
Additional Notes	Great geometric block

Resource Category	Building
Resource Number	21
Property Number	19
Property Number Photo 1	
Photo 2	<image/>

Photo 3	<image/>
Photo 4	
Property Name	
Address	1210 Stiles Avenue
Use (original, subsequent, current)	Residential
Date of Construction	1910
Building Type	Houses
House Type	Single-family House
Single-Family House Type	1 TO 1 STORY Bungalow (cross gable, front gable, side gable, or hip)
If Ranch House (select type)	
Architectural Style	No Academic Style
Number of Stories	1
Roof Type	Gable (cross, front, multi or side)
Roof Material	Asphalt (composition) shingle
Chimney (number of)	1
Chimney Material	Brick
Construction System	Wood
Foundation Type	Pier/PoStreet (with infill)
Foundation Material	Brick
Exterior Material	"Synthetics (vinyl, tarpaper, asbestos, etc)"
Window (Type, pattern, material) Porch	6over6, vinyl, double hung 1 Story front
Porch 2	
Porch Enclosure	
Back Porch (if visible)	Rear porch
Carport and/or Garage Form	None Present
Carport/Garage Status	
Carport/Garage Size	
Carport/Garage Enclosure	
Carport Garage Enclosure	

Outbuildings	
Outbuilding Records (type, use,	
exterior material)	
Setting/Grounds Notes	Next to a lane
Additional Notes	

Resource Category	Building
Resource Category Resource Number	22
Property Number	20
Property Number Photo 1	

Photo 2	<image/>
Photo 3	
Photo 4	
Property Name	
Address	1208 Stiles Avenue
Use (original, subsequent, current)	Residential
Date of Construction	1962
Building Type	Houses
House Type	Single-family House
Single-Family House Type	1 TO 1.5 STORY Ranch House (alphabet, architect designed, bungalow ranch, compact, courtyard, linear, rambling)
If Ranch House (select type)	Compact
Architectural Style	No Academic Style
Number of Stories	1
Roof Type	Hip
Roof Material	Asphalt (composition) shingle
Chimney (number of)	0
Chimney Material	Maganny
Construction System Foundation Type	Masonry Continuous
Foundation Type	Brick
Exterior Material	Concrete
Window (Type, pattern, material)	Aluminum 2over 2
Porch	1 Story front
Porch 2	
Porch Enclosure	
Back Porch (if visible)	
Carport and/or Garage Form	
Carport/Garage Status	
Carport/Garage Size	

Carport/Garage Enclosure	
Outbuildings	
Outbuilding Records (type, use,	
exterior material)	
Setting/Grounds Notes	
Additional Notes	Exterior walls are Decorative concrete block with brick skirt up to
	the windows.

Resource Category	Building
Resource Number	23
Property Number	21
Photo 1	<image/>
Photo 2	
Photo 3	
Photo 4	
Property Name	
Address	1145 Darwin Street
Use (original, subsequent, current)	Residential
Date of Construction	1958
Building Type	Houses
House Type	Single-family House

Single-Family House Type	1 TO 1.5 STORY Bungalow (cross gable, front gable, side gable,
	or hip)
If Ranch House (select type)	
Architectural Style	No Academic Style
Number of Stories	1
Roof Type	Gable (cross, front, multi or side)
Roof Material	Asphalt (composition) shingle
Chimney (number of)	1
Chimney Material	Concrete block
Construction System	Wood
Foundation Type	Pier/PoStreet (with infill)
Foundation Material	Unknown/obscured
Exterior Material	"Synthetics (vinyl, tarpaper, asbestos, etc)"
Window (Type, pattern, material)	Double hung, vinyl, 1over 1
Porch	1 Story front
Porch 2	
Porch Enclosure	
Back Porch (if visible)	
Carport and/or Garage Form	
Carport/Garage Status	
Carport/Garage Size	
Carport/Garage Enclosure	
Outbuildings	
Outbuilding Records (type, use,	
exterior material)	
Setting/Grounds Notes	
Additional Notes	

Resource Category	Building
Resource Number	24
Property Number	22
Photo 1	
Photo 2	<image/>
Photo 3	
Photo 4	
Property Name	
Address	1143 Darwin Street
Use (original, subsequent, current)	Residential
Date of Construction	1940
Building Type	Houses
House Type	Single-family House

Single-Family House Type	1 TO 1.5 STORY Bungalow (cross gable, front gable, side gable,
	or hip)
If Ranch House (select type)	
Architectural Style	No Academic Style
Number of Stories	1
Roof Type	Gable (cross, front, multi or side)
Roof Material	Asphalt (composition) shingle
Chimney (number of)	1
Chimney Material	Brick
Construction System	Masonry
Foundation Type	Continuous
Foundation Material	Brick
Exterior Material	Brick
Window (Type, pattern, material)	Original, two over two, wood, surrounding picture window.
Porch	1 Story front
Porch 2	
Porch Enclosure	
Back Porch (if visible)	
Carport and/or Garage Form	
Carport/Garage Status	
Carport/Garage Size	
Carport/Garage Enclosure	
Outbuildings	
Outbuilding Records (type, use,	
exterior material)	
Setting/Grounds Notes	
Additional Notes	Maybe original door

Resource Category	Building
Resource Number	25
Property Number	23
Photo 1	
Photo 2	<image/>
Photo 3	
Photo 4	
Property Name	
Address	1135 Darwin Street
Use (original, subsequent, current)	Residential
Date of Construction	1950
Building Type	Houses
House Type	Single-family House

Single-Family House Type	1 TO 1.5 STORY Ranch House (alphabet, architect designed,
	bungalow ranch, compact, courtyard, linear, rambling)
If Ranch House (select type)	Bungalow ranch
Architectural Style	No Academic Style
Number of Stories	1
Roof Type	Gable (cross, front, multi or side)
Roof Material	Asphalt (composition) shingle
Chimney (number of)	0
Chimney Material	
Construction System	Masonry
Foundation Type	Slab
Foundation Material	Concrete poured
Exterior Material	Concrete
Window (Type, pattern, material)	Boarded up
Porch	1 Story front
Porch 2	
Porch Enclosure	
Back Porch (if visible)	
Carport and/or Garage Form	
Carport/Garage Status	
Carport/Garage Size	
Carport/Garage Enclosure	
Outbuildings	
Outbuilding Records (type, use,	
exterior material)	
Setting/Grounds Notes	
Additional Notes	Vacant and abandoned city condemned

Resource Category	Building
Resource Number	26
Property Number	24
Photo 1	
Photo 2	
Photo 3	
Photo 4	
Property Name	
Address	1118 Darwin Street
Use (original, subsequent, current)	Residential
Date of Construction	1958
Building Type	Houses
House Type	Single-family House
Single-Family House Type	1 TO 1.5 STORY Bungalow (cross gable, front gable, side gable, or hip)
If Ranch House (select type)	
Architectural Style	No Academic Style
Number of Stories	1
Roof Type	Gable (cross, front, multi or side)
Roof Material	Asphalt (composition) shingle
Chimney (number of)	0
Chimney Material	
Construction System	Concrete
Foundation Type	Continuous
Foundation Material	Concrete Block
Exterior Material	Concrete
Window (Type, pattern, material)	4 horizontal pane metal
Porch	1 Story front
Porch 2	
Porch Enclosure	

Back Porch (if visible)	
Carport and/or Garage Form	None Present
Carport/Garage Status	
Carport/Garage Size	
Carport/Garage Enclosure	
Outbuildings	
Outbuilding Records (type, use, exterior material)	
Setting/Grounds Notes	
Additional Notes	

Resource Category	Building
Resource Number	27
Property Number	25
Photo 1	<image/>
Photo 2	<image/>
Photo 3	
Photo 4	
Property Name	
Address	1120 Darwin Street
Use (original, subsequent, current)	Residential
Date of Construction	1959
Building Type	Houses
House Type	Single-family House

Single-Family House Type	1 TO 1.5 STORY Ranch House (alphabet, architect designed,
	bungalow ranch, compact, courtyard, linear, rambling)
If Ranch House (select type)	Bungalow ranch
Architectural Style	No Academic Style
Number of Stories	1
Roof Type	Нір
Roof Material	Asphalt (composition) shingle
Chimney (number of)	0
Chimney Material	
Construction System	Concrete
Foundation Type	Slab
Foundation Material	Concrete Block
Exterior Material	Concrete
Window (Type, pattern, material)	1/1 single hung aluminum
Porch	1 Story front
Porch 2	
Porch Enclosure	
Back Porch (if visible)	
Carport and/or Garage Form	
Carport/Garage Status	
Carport/Garage Size	
Carport/Garage Enclosure	
Outbuildings	
Outbuilding Records (type, use,	
exterior material)	
Setting/Grounds Notes	Fallen tree limb, property maintenance code violations
Additional Notes	

Resource Category	Building
Resource Number	28
Property Number	26
Photo 1	
Photo 2	
Photo 2	
Photo 3	
Photo 4	
Property Name	
Address	1125 Darwin Street
Use (original, subsequent, current)	Residential
Date of Construction	1959
Building Type	Houses
House Type	Single-family House

Single-Family House Type	1 TO 1.5 STORY Ranch House (alphabet, architect designed,
	bungalow ranch, compact, courtyard, linear, rambling)
If Ranch House (select type)	Bungalow ranch
Architectural Style	No Academic Style
Number of Stories	1
Roof Type	Нір
Roof Material	Asphalt (composition) shingle
Chimney (number of)	0
Chimney Material	
Construction System	Masonry
Foundation Type	Continuous
Foundation Material	Unknown/obscured
Exterior Material	Stucco
Window (Type, pattern, material)	2/2 aluminum
Porch	1 Story front
Porch 2	
Porch Enclosure	
Back Porch (if visible)	
Carport and/or Garage Form	Integral
Carport/Garage Status	Historic
Carport/Garage Size	1-car
Carport/Garage Enclosure	
Outbuildings	Historic outbuildings observed
Outbuilding Records (type, use,	Metal shed
exterior material)	
Setting/Grounds Notes	
Additional Notes	Two carports - one historic and one new

Resource Category	Building
Resource Number	29
Property Number	27
Photo 1	
Photo 2	
Photo 3	
Photo 4	
Property Name	
Address	1133 Darwin Street
Use (original, subsequent, current)	Residential
Date of Construction	1950
	1750
Building Type	Houses

Single-Family House Type	1 TO 1.5 STORY Ranch House (alphabet, architect designed,
	bungalow ranch, compact, courtyard, linear, rambling)
If Ranch House (select type)	Bungalow ranch
Architectural Style	No Academic Style
Number of Stories	1
Roof Type	Нір
Roof Material	Asphalt (composition) shingle
Chimney (number of)	0
Chimney Material	
Construction System	Masonry
Foundation Type	Slab
Foundation Material	Concrete poured
Exterior Material	Concrete
Window (Type, pattern, material)	6over 6, double hung, vinyl
Porch	1 Story front
Porch 2	
Porch Enclosure	
Back Porch (if visible)	
Carport and/or Garage Form	
Carport/Garage Status	
Carport/Garage Size	
Carport/Garage Enclosure	
Outbuildings	
Outbuilding Records (type, use,	
exterior material)	
Setting/Grounds Notes	
Additional Notes	

Resource Category	Building
Resource Number	30
Property Number	28
Photo 1	<image/>
Photo 2	<image/>
Photo 3	
Photo 4	
Property Name	Emma Sims and General Sanders House
Address	1121 Darwin Street
Use (original, subsequent, current)	Residential
Date of Construction	1959
Building Type	Houses

2/18/2022

Single-Family House Type	1 TO 1.5 STORY Ranch House (alphabet, architect designed,
	bungalow ranch, compact, courtyard, linear, rambling)
If Ranch House (select type)	Bungalow ranch
Architectural Style	Plain-Style (Ranch & split-level)
Number of Stories	1
Roof Type	Нір
Roof Material	Asphalt (composition) shingle
Chimney (number of)	0
Chimney Material	
Construction System	Masonry
Foundation Type	Continuous
Foundation Material	Concrete Block
Exterior Material	Concrete
Window (Type, pattern, material)	2/2 aluminum
Porch	1 Story front
Porch 2	
Porch Enclosure	Screened
Back Porch (if visible)	
Carport and/or Garage Form	
Carport/Garage Status	
Carport/Garage Size	
Carport/Garage Enclosure	
Outbuildings	
Outbuilding Records (type, use,	
exterior material)	
Setting/Grounds Notes	End lot
Additional Notes	Used to have neighbors - houses lost after flooding from storm 27 years ago. House was her grandmothers (Emma).

Resource Category	Building
Resource Number	31
Property Number	29
Photo 1	
Photo 2	<image/>
Photo 3	
Photo 4	
Property Name	
Address	1123 Darwin Street
Use (original, subsequent, current)	Residential
Date of Construction	1959
Building Type	Houses
House Type	Single-family House

Single-Family House Type	1 TO 1.5 STORY Ranch House (alphabet, architect designed,
	bungalow ranch, compact, courtyard, linear, rambling)
If Ranch House (select type)	Bungalow ranch
Architectural Style	Plain-Style (Ranch & split-level)
Number of Stories	1
Roof Type	Нір
Roof Material	Asphalt (composition) shingle
Chimney (number of)	0
Chimney Material	
Construction System	Masonry
Foundation Type	Continuous
Foundation Material	Concrete Block
Exterior Material	Concrete
Window (Type, pattern, material)	2/2 aluminum
Porch	1 Story front
Porch 2	
Porch Enclosure	
Back Porch (if visible)	
Carport and/or Garage Form	
Carport/Garage Status	
Carport/Garage Size	
Carport/Garage Enclosure	
Outbuildings	
Outbuilding Records (type, use,	
exterior material)	
Setting/Grounds Notes	
Additional Notes	Brick porch post piers

Resource Category	Building
Resource Number	32
Property Number	30
Photo 1	
Photo 2	
Photo 3	
Photo 4	
Property Name	
Address	1129 Darwin Street
Use (original, subsequent, current)	Residential
Date of Construction	1955
Building Type	Houses
House Type	Single-family House

Single-Family House Type	1 TO 1.5 STORY Ranch House (alphabet, architect designed,
	bungalow ranch, compact, courtyard, linear, rambling)
If Ranch House (select type)	Bungalow ranch
Architectural Style	No Academic Style
Number of Stories	1
Roof Type	Нір
Roof Material	Asphalt (composition) shingle
Chimney (number of)	1
Chimney Material	Stuccoed masonry
Construction System	Unknown
Foundation Type	Continuous
Foundation Material	Unknown/obscured
Exterior Material	"Synthetics (vinyl, tarpaper, asbestos, etc)"
Window (Type, pattern, material)	1/1 and Sliding vinyl
Porch	1 Story front
Porch 2	
Porch Enclosure	
Back Porch (if visible)	
Carport and/or Garage Form	
Carport/Garage Status	
Carport/Garage Size	
Carport/Garage Enclosure	
Outbuildings	
Outbuilding Records (type, use,	
exterior material)	
Setting/Grounds Notes	
Additional Notes	Wrought iron porch posts

Resource Category	Building
Resource Number	33
Property Number	31
Photo 1	
Photo 2	
Photo 3	
Photo 4	
Property Name	
Address	1124 Darwin Street
Use (original, subsequent, current)	Residential
Date of Construction	1948
Building Type	Houses
House Type	Single-family House
Single-Family House Type	1 TO 1.5 STORY Ranch House (alphabet, architect designed, bungalow ranch, compact, courtyard, linear, rambling)
If Ranch House (select type)	Bungalow ranch
Architectural Style	No Academic Style
Number of Stories	1
Roof Type	Нір
Roof Material	Asphalt (composition) shingle
Chimney (number of)	0
Chimney Material	
Construction System	Masonry
Foundation Type	Continuous
Foundation Material	Concrete Block
Exterior Material	Concrete , Brick
Window (Type, pattern, material)	6/7 vinyl double hung, picture
Porch	1 Story front
Porch 2	
Porch Enclosure	

Back Porch (if visible)	
Carport and/or Garage Form	
Carport/Garage Status	
Carport/Garage Size	
Carport/Garage Enclosure	
Outbuildings	
Outbuilding Records (type, use,	
exterior material)	
Setting/Grounds Notes	
Additional Notes	

Resource Category	Building
Resource Number	34
Property Number	32
Photo 1	
Photo 2	
Photo 3	
Photo 4	
Property Name	
Address	1126 Darwin Street
Use (original, subsequent, current)	Residential
Date of Construction	1954
Building Type	Houses
House Type	Single-family House
Single-Family House Type	1 TO 1.5 STORY Bungalow (cross gable, front gable, side gable, or hip)
If Ranch House (select type)	
Architectural Style	No Academic Style
Number of Stories	1
Roof Type	Нір
Roof Material	Asphalt (composition) shingle
Chimney (number of)	0
Chimney Material	
Construction System	Concrete
Foundation Type	Continuous
Foundation Material	Concrete Block
Exterior Material	Stucco
Window (Type, pattern, material)	6/6 double hung wood, picture
Porch	1 Story front
Porch 2	
Porch Enclosure	

Back Porch (if visible)	
Carport and/or Garage Form	
Carport/Garage Status	
Carport/Garage Size	
Carport/Garage Enclosure	
Outbuildings	
Outbuilding Records (type, use, exterior material)	
Setting/Grounds Notes	
Additional Notes	

Resource Category	Building
Resource Number	35
Property Number	33
Photo 1	
Photo 2	<image/>
Photo 3	
Photo 4	
Property Name	
Address	1131 Darwin Street
Use (original, subsequent, current)	Residential
Date of Construction	1964
Building Type	Houses
House Type	Single-family House

Single-Family House Type	1 TO 1.5 STORY Ranch House (alphabet, architect designed,
	bungalow ranch, compact, courtyard, linear, rambling)
If Ranch House (select type)	Bungalow ranch
Architectural Style	Plain-Style (Ranch & split-level)
Number of Stories	1
Roof Type	Нір
Roof Material	Asphalt (composition) shingle
Chimney (number of)	1
Chimney Material	Concrete block
Construction System	Masonry
Foundation Type	Continuous
Foundation Material	Concrete Block
Exterior Material	Concrete
Window (Type, pattern, material)	2/2 aluminum
Porch	1 Story front
Porch 2	
Porch Enclosure	
Back Porch (if visible)	
Carport and/or Garage Form	
Carport/Garage Status	
Carport/Garage Size	
Carport/Garage Enclosure	
Outbuildings	
Outbuilding Records (type, use,	
exterior material)	
Setting/Grounds Notes	
Additional Notes	

Resource Category	Building
Resource Number	36
Property Number	34
Photo 1	
Photo 2	
Photo 3	
Photo 4	
Property Name	
Address	1138 Darwin Street
Use (original, subsequent, current)	Residential
Date of Construction	1964
Building Type	Houses
House Type	Single-family House

Single-Family House Type	1 TO 1.5 STORY Ranch House (alphabet, architect designed,
	bungalow ranch, compact, courtyard, linear, rambling)
If Ranch House (select type)	Bungalow ranch
Architectural Style	Plain-Style (Ranch & split-level)
Number of Stories	1
Roof Type	Нір
Roof Material	Asphalt (composition) shingle
Chimney (number of)	0
Chimney Material	
Construction System	Masonry
Foundation Type	Continuous
Foundation Material	Concrete Block
Exterior Material	Concrete
Window (Type, pattern, material)	1/1 vinyl and 1 fixed aluminum picture window
Porch	1 Story front
Porch 2	
Porch Enclosure	
Back Porch (if visible)	
Carport and/or Garage Form	Attached
Carport/Garage Status	Non-Historic
Carport/Garage Size	1-car
Carport/Garage Enclosure	
Outbuildings	
Outbuilding Records (type, use,	
exterior material)	
Setting/Grounds Notes	
Additional Notes	Wrought iron porch posts

Resource Category	Building
Resource Number	37
Property Number	35
Photo 1	<image/>
Photo 2	
Photo 3	
Photo 4	
Property Name	
Address	1150 Darwin Street
Use (original, subsequent, current)	Residential
Date of Construction	1920
Building Type	Houses
House Type	Single-family House

Single-Family House Type	1 TO 1.5 STORY Bungalow (cross gable, front gable, side gable,
	or hip)
If Ranch House (select type)	
Architectural Style	No Academic Style
Number of Stories	1
Roof Type	Нір
Roof Material	Asphalt (composition) shingle
Chimney (number of)	2
Chimney Material	Brick
Construction System	Wood
Foundation Type	Pier/Post (no infill)
Foundation Material	Brick
Exterior Material	Wood
Window (Type, pattern, material)	Boarded
Porch	1 Story front
Porch 2	
Porch Enclosure	
Back Porch (if visible)	
Carport and/or Garage Form	
Carport/Garage Status	
Carport/Garage Size	
Carport/Garage Enclosure	
Outbuildings	
Outbuilding Records (type, use,	
exterior material)	
Setting/Grounds Notes	
Additional Notes	Replacement wrought iron porch posts

Resource Category	Building
Resource Number	38
Property Number	36
Photo 1	
Photo 2	
Photo 3	
Photo 4	
Property Name	
Address	1132 Darwin Street
Use (original, subsequent, current)	Residential
Date of Construction	1964
Building Type	Houses
House Type	Single-family House
Single-Family House Type	1 TO 1.5 STORY Bungalow (cross gable, front gable, side gable, or hip)
If Ranch House (select type)	
Architectural Style	No Academic Style
Number of Stories	1
Roof Type	Нір
Roof Material	Asphalt (composition) shingle
Chimney (number of)	0
Chimney Material	
Construction System	Concrete
Foundation Type	Continuous
Foundation Material	Concrete Block
Exterior Material	Concrete
Window (Type, pattern, material)	1/1 double hung aluminum
Porch	1 Story front
Porch 2	
Porch Enclosure	

Back Porch (if visible)	
Carport and/or Garage Form	
Carport/Garage Status	
Carport/Garage Size	
Carport/Garage Enclosure	
Outbuildings	
Outbuilding Records (type, use,	
exterior material)	
Setting/Grounds Notes	
Additional Notes	

Resource Category	Building
Resource Number	39
Property Number	32
Photo 1	<image/>
Photo 2	
Photo 3	
Photo 4	
Property Name	
Address	1128 Darwin Street
Use (original, subsequent, current)	Residential
Date of Construction	1920
Building Type	Houses
House Type	Single-family House
Single-Family House Type	1 TO 1.5 STORY Bungalow (cross gable, front gable, side gable, or hip)
If Ranch House (select type)	
Architectural Style	No Academic Style
Number of Stories	1
Roof Type	Gable (cross, front, multi or side)
Roof Material	Asphalt (composition) shingle
Chimney (number of)	0
Chimney Material	
Construction System	Masonry
Foundation Type	Continuous
Foundation Material	Concrete Block
Exterior Material	Stucco, "Synthetics (vinyl, tarpaper, asbestos, etc)"
Window (Type, pattern, material)	1/1 double hung vinyl
Porch	1 Story front
Porch 2	
Porch Enclosure	

Back Porch (if visible)	
Carport and/or Garage Form	
Carport/Garage Status	
Carport/Garage Size	
Carport/Garage Enclosure	
Outbuildings	
Outbuilding Records (type, use, exterior material)	
Setting/Grounds Notes	
Additional Notes	Exposed rafters on sides- may have originally been wood sides

Resource Category	Building
Resource Category Resource Number	40
Property Number	37
Property Number Photo 1	



Photo 3	<image/>
Photo 4	
Property Name	
Address	1120 Stiles Avenue
Use (original, subsequent, current)	Residential
Date of Construction	1910
Building Type	Houses
House Type	Single-family House
Single-Family House Type	2 STORY Side Hallway
If Ranch House (select type) Architectural Style	No Acadomic Style
Number of Stories	No Academic Style 2
Roof Type	Gable (cross, front, multi or side)
Roof Material	Asphalt (composition) shingle
Chimney (number of)	1
Chimney Material	
Chimney waterial	Brick

Construction System	Wood
Foundation Type	Pier/PoStreet (with infill)
Foundation Material	Brick
Exterior Material	"Synthetics (vinyl, tarpaper, asbestos, etc)"
Window (Type, pattern, material)	6/6 double hung vinyl
Porch	1 Story front
Porch 2	
Porch Enclosure	
Back Porch (if visible)	Yes 1 Story
Carport and/or Garage Form	
Carport/Garage Status	
Carport/Garage Size	
Carport/Garage Enclosure	
Outbuildings	
Outbuilding Records (type, use,	
exterior material)	
Setting/Grounds Notes	
Additional Notes	

Resource Category	Building
Resource Number	41
Property Number	38
Photo 1	
Photo 2	
Photo 3	
Photo 4	
Property Name	1126 Felder Street
Address	1126 Felder Street
Use (original, subsequent, current)	Residential
Date of Construction	1955
Building Type	Houses
House Type	•

Single-Family House Type	1 TO 1.5 STORY Bungalow (cross gable, front gable, side gable,
	or hip)
If Ranch House (select type)	
Architectural Style	No Academic Style
Number of Stories	1
Roof Type	Gable (cross, front, multi or side)
Roof Material	Asphalt (composition) shingle
Chimney (number of)	0
Chimney Material	
Construction System	Masonry
Foundation Type	Continuous
Foundation Material	Concrete Block
Exterior Material	Concrete , Wood
Window (Type, pattern, material)	Vinyl sliding
Porch	1 Story front
Porch 2	Side Porch
Porch Enclosure	Infilled with walls
Back Porch (if visible)	
Carport and/or Garage Form	
Carport/Garage Status	
Carport/Garage Size	
Carport/Garage Enclosure	
Outbuildings	
Outbuilding Records (type, use,	
exterior material)	
Setting/Grounds Notes	
Additional Notes	

Resource Category	Building
Resource Number	42
Property Number	39
Photo 1	<image/>
Photo 2	<image/>

Photo 3	
Photo 4	
Property Name	
Address	1102 Stiles Avenue
Use (original, subsequent, current)	Residential
Date of Construction	1910
Building Type	Houses
House Type	Single-family House
Single-Family House Type	1 TO 1.5 STORY Bungalow (cross gable, front gable, side gable, or hip)
If Ranch House (select type)	
Architectural Style	No Academic Style
Number of Stories	1
Roof Type	Gable (cross, front, multi or side)
Roof Material	Asphalt (composition) shingle
Chimney (number of)	0
Chimney Material	
Construction System	Unknown
Foundation Type	Pier/PoStreet (with infil)
Foundation Material Exterior Material	Unknown/obscured
	Brick
Window (Type, pattern, material) Porch	1/1 vinyl 1 Story front
Porch 2	
Porch Enclosure	
Back Porch (if visible)	Deck
Carport and/or Garage Form	
Carport/Garage Status	
Carport/Garage Size	
Carport/Garage Enclosure	

Outbuildings	
Outbuilding Records (type, use,	
exterior material)	
Setting/Grounds Notes	Corner lot
Additional Notes	Brick veneer exterior

Resource Category	Building
Resource Number	43
Property Number	40
Photo 1	
Photo 2	
Photo 3	
Photo 4	
Property Name	
Address	1104 Stiles Avenue
Use (original, subsequent, current)	Residential now vacant
Date of Construction	1909
Building Type	Houses
House Type	Single-family House

If Ranch House (select type)Architectural StyleNoNumber of Stories1Roof TypeHip	ohalt (composition) shingle ck ood
Architectural StyleNoNumber of Stories1Roof TypeHipRoof MaterialAspChimney (number of)1	o ohalt (composition) shingle ck ood
Number of Stories1Roof TypeHipRoof MaterialAspChimney (number of)1	o bhalt (composition) shingle ck ood
Roof TypeHipRoof MaterialAspChimney (number of)1	ohalt (composition) shingle ck od
Roof MaterialAspChimney (number of)1	ohalt (composition) shingle ck od
Chimney (number of) 1	ck od
	od
Chimney Material Brid	od
Construction System Wc	r/D = r + (r = i = f(l))
Foundation Type Pie	r/Post (no infill)
Foundation Material Brid	ck
Exterior Material "Sy	nthetics (vinyl, tarpaper, asbestos, etc)"
Window (Type, pattern, material) 1/1	vinyl
Porch 1 S	tory front
Porch 2	
Porch Enclosure	
Back Porch (if visible)	
Carport and/or Garage Form	
Carport/Garage Status	
Carport/Garage Size	
Carport/Garage Enclosure	
Outbuildings	
Outbuilding Records (type, use,	
exterior material)	
Setting/Grounds Notes	
Additional Notes Act	ively being renovated

Resource Category Resource Number	Building
Resource Number	44
Property Number	41
Photo 1	
Photo 2	

Photo 3	<image/>
Photo 4	<image/>
Property Name	
Address	1006 Stiles Avenue
Use (original, subsequent, current)	Residential
Date of Construction	1910
Building Type	Houses
House Type	Multi-family
Single-Family House Type	Unable to Determine Type
If Ranch House (select type)	
Architectural Style	
	No Academic Style
Number of Stories	No Academic Style 2 Hip

Roof Material	Asphalt (composition) shingle
Chimney (number of)	0
Chimney Material	
Construction System	Wood
Foundation Type	Pier/PoStreet (with infill)
Foundation Material	Unknown/obscured
Exterior Material	Concrete , Wood, "Synthetics (vinyl, tarpaper, asbestos, etc)",
	Stucco
Window (Type, pattern, material)	1/1 vinyl, 1/1 wood, 6/6 wood, fixed
Porch	2 Story front
Porch 2	
Porch Enclosure	
Back Porch (if visible)	
Carport and/or Garage Form	
Carport/Garage Status	
Carport/Garage Size	
Carport/Garage Enclosure	
Outbuildings	Historic outbuildings observed
Outbuilding Records (type, use,	Two Story CMU gueStreet house
exterior material)	
Setting/Grounds Notes	Angled differently to Streetreet angle
Additional Notes	Very altered

Resource Category	Building
Resource Number	45
Property Number	42
Photo 1	
Photo 2	
Photo 3	
Photo 4	
Property Name	
Address	1135 Felder Street
Use (original, subsequent, current)	Residential
Date of Construction	1969
Building Type	Houses
House Type	Single-family House
Single-Family House Type	1 TO 1.5 STORY Ranch House (alphabet, architect designed, bungalow ranch, compact, courtyard, linear, rambling)
If Ranch House (select type)	Linear
Architectural Style	No Academic Style
Number of Stories	1
Roof Type	Нір
Roof Material	Asphalt (composition) shingle
Chimney (number of)	0
Chimney Material	
Construction System	Masonry
Foundation Type	Slab
Foundation Material	Concrete poured
Exterior Material	Brick
Window (Type, pattern, material)	Metal sliding
Porch	1 Story front
Porch 2	
Porch Enclosure	

Back Porch (if visible)	
Carport and/or Garage Form	Integral
Carport/Garage Status	
Carport/Garage Size	1-car
Carport/Garage Enclosure	Converted to living space
Outbuildings	
Outbuilding Records (type, use, exterior material)	
Setting/Grounds Notes	
Additional Notes	

Resource Category	Building
Resource Number	46
Property Number	43
Photo 1	<image/>
Photo 2	<image/>
Photo 3	
Photo 4	
Property Name	
Address	1012 Stiles Avenue
Use (original, subsequent, current)	Residential
Date of Construction	1940
Building Type	Houses
House Type	Single-family House

Single-Family House Type	1 TO 1.5 STORY Bungalow (cross gable, front gable, side gable,
	or hip)
If Ranch House (select type)	
Architectural Style	No Academic Style
Number of Stories	1
Roof Type	Grambrel
Roof Material	Asphalt (composition) shingle
Chimney (number of)	1
Chimney Material	Concrete block
Construction System	Concrete
Foundation Type	Continuous
Foundation Material	Concrete Block
Exterior Material	Wood, Concrete
Window (Type, pattern, material)	3/1 wood double hung
Porch	1 Story front
Porch 2	
Porch Enclosure	
Back Porch (if visible)	Uncovered rear Stoop
Carport and/or Garage Form	
Carport/Garage Status	
Carport/Garage Size	
Carport/Garage Enclosure	
Outbuildings	Historic outbuildings observed
Outbuilding Records (type, use,	Metal roof, dilapidated
exterior material)	
Setting/Grounds Notes	
Additional Notes	

Resource Category	Building
Resource Number	47
Property Number	44
Photo 1	
Photo 2	
Photo 3	
Photo 4	
Property Name	
Address	1004 Stiles Avenue
Use (original, subsequent, current)	Residential
Date of Construction	1959
Building Type	Houses
House Type	Single-family House
Single-Family House Type	1 TO 1.5 STORY Bungalow (cross gable, front gable, side gable, or hip)
If Ranch House (select type)	
Architectural Style	No Academic Style
Number of Stories	1
Roof Type	Gable (cross, front, multi or side)
Roof Material	Asphalt (composition) shingle
Chimney (number of)	0
Chimney Material	
Construction System	Concrete
Foundation Type	Continuous
Foundation Material	Brick
Exterior Material	Brick, Concrete
Window (Type, pattern, material)	Picture, 2/2 double hung aluminum
Porch	1 Story front
Porch 2	
Porch Enclosure	

Back Porch (if visible)	
Carport and/or Garage Form	
Carport/Garage Status	
Carport/Garage Size	
Carport/Garage Enclosure	
Outbuildings	
Outbuilding Records (type, use,	
exterior material)	
Setting/Grounds Notes	
Additional Notes	

Resource Category	Building
Resource Number	48
Property Number	45
Photo 1	
Photo 2	
Photo 3	
Photo 4	
Property Name	
Address	1002 Stiles Avenue
Use (original, subsequent, current)	Residential
Date of Construction	1920
Building Type	Houses
House Type	Single-family House

Single-Family House Type	1 TO 1.5 STORY Central Hallway Cottage
If Ranch House (select type)	
Architectural Style	Folk Victorian
Number of Stories	1
Roof Type	Нір
Roof Material	Asphalt (composition) shingle
Chimney (number of)	2
Chimney Material	Brick
Construction System	Wood
Foundation Type	Continuous
Foundation Material	Concrete Block
Exterior Material	Wood
Window (Type, pattern, material)	4/4 wood double hung
Porch	1 Story front
Porch 2	
Porch Enclosure	
Back Porch (if visible)	
Carport and/or Garage Form	
Carport/Garage Status	
Carport/Garage Size	
Carport/Garage Enclosure	
Outbuildings	
Outbuilding Records (type, use,	
exterior material)	
Setting/Grounds Notes	
Additional Notes	Nice turned wood columns

Resource Category	Building
Resource Category Resource Number	49
Property Number	46
Property Number Photo 1	<image/>
Photo 2	<image/>

Photo 3	<image/>
Photo 4	
Property Name	
Address	1111 Springfield Street
Use (original, subsequent, current)	Residential
Date of Construction	1920
Building Type	Houses
House Type	Single-family House
Single-Family House Type	1 TO 1.5 STORY Bungalow (cross gable, front gable, side gable, or hip)
If Ranch House (select type)	
Architectural Style	No Academic Style
Number of Stories	1
Roof Type	Gable (cross, front, multi or side)
Roof Material	Steel/Steel alloy (tin)
Chimney (number of)	1
Chimney Material	Brick
Construction System	Wood
Foundation Type	Pier/Post (no infil)
Foundation Material	Brick
Exterior Material	Wood
Window (Type, pattern, material)	1/1 wood and 2/2 aluminum
Porch Porch 2	1 Story front
Porch Enclosure	
Back Porch (if visible)	
Carport and/or Garage Form	
Carport/Garage Status	
Carport/Garage Size	
Carport/Garage Enclosure	
Carport/Garage Enclosure	

Outbuildings	
Outbuilding Records (type, use,	
exterior material)	
Setting/Grounds Notes	
Additional Notes	Concrete block replacement porch posts

Resource Category	Building
Resource Number	50
Property Number	47
Photo 1	
Photo 2	
Photo 3	
Photo 4 Property Name	
Address	1113 Springfield Street
Use (original, subsequent, current)	Residential
Date of Construction	1960
Building Type	Houses
House Type	Single-family House

Single-Family House Type	1 TO 1.5 STORY Bungalow (cross gable, front gable, side gable,
	or hip)
If Ranch House (select type)	
Architectural Style	No Academic Style
Number of Stories	1
Roof Type	Gable (cross, front, multi or side)
Roof Material	Asphalt (composition) shingle
Chimney (number of)	0
Chimney Material	
Construction System	Wood
Foundation Type	Pier/Post (no infill)
Foundation Material	Unknown/obscured
Exterior Material	"Synthetics (vinyl, tarpaper, asbestos, etc)", Stucco
Window (Type, pattern, material)	1-Jan
Porch	1 Story front
Porch 2	
Porch Enclosure	Infilled with walls
Back Porch (if visible)	
Carport and/or Garage Form	
Carport/Garage Status	
Carport/Garage Size	
Carport/Garage Enclosure	
Outbuildings	
Outbuilding Records (type, use,	
exterior material)	
Setting/Grounds Notes	
Additional Notes	Set back from Street, not in line with other houses in block

Resource Category	Building
Resource Number	51
Property Number	48
Photo 1	
Photo 2	

	and the
Photo 4	
Property Name	
Address 1115 Springfield Street	
Use (original, subsequent, current) Residential	
Date of Construction 1920 Building Type Upwage	
Building Type Houses	
House TypeSingle-family HouseSingle-Family House Type1 TO 1.5 STORY Bungalow (cross gable, front gable)	<u> </u>
or hip)	e, side gable,
If Ranch House (select type)	
Architectural Style No Academic Style	
Number of Stories 1	
Roof TypeGable (cross, front, multi or side)	
Roof MaterialAsphalt (composition) shingle	
Chimney (number of) 0	
Chimney Material	
Construction System Wood	
Foundation Type Pier/Post (no infill)	
Foundation Material Brick	
Exterior Material Wood	
Window (Type, pattern, material) 1/1 vinyl	
Porch 1 Story front Porch 2 1	
Porch 2 Porch Enclosure	
Back Porch (if visible) Yes, now interior living space	
Carport and/or Garage Form	
Carport/Garage Status	
Carport/Garage Size	
Carport/Garage Enclosure	

Outbuildings	
Outbuilding Records (type, use,	
exterior material)	
Setting/Grounds Notes	
Additional Notes	Transom window over front door. Replacement porch poStreets in CMU

Resource Category	Building
Resource Number	52
Property Number	49
Photo 1	
Photo 2	
Photo 3	

Property Name
Address 1110 Springfield Street
Use (original, subsequent, current) Residential
Date of Construction 1920
Building Type Houses
House Type Single-family House
Single-Family House Type 1 TO 1.5 STORY Shotgun
If Ranch House (select type)
Architectural Style No Academic Style
Number of Stories 1
Roof Type Hip
Roof Material Asphalt (composition) shingle
Chimney (number of) 0
Chimney Material
Construction System Wood
Foundation Type Continuous Foundation Material Concrete Block
Exterior Material Brick, Wood
Window (Type, pattern, material) Picture, 2/2 double hung wood
Porch 1 Story front
Porch 2
Porch Enclosure
Back Porch (if visible)
Carport and/or Garage Form
Carport/Garage Status
Carport/Garage Size
Carport/Garage Enclosure
Outbuildings

Outbuilding Records (type, use,	
exterior material)	
Setting/Grounds Notes	
Additional Notes	

Resource Category	Building
Resource Number	53
Property Number	50
Photo 1	<image/>
Photo 2	

Photo 3	<image/>
Photo 4	
Property Name	
Address	1112 Springfield Street
Use (original, subsequent, current)	Residential
Date of Construction	1910
Building Type	Houses
House Type	Single-family House
Single-Family House Type	1 TO 1.5 STORY Shotgun
If Ranch House (select type)	Na Acadamia Stula
Architectural Style Number of Stories	No Academic Style
	Hip
Roof Type Roof Material	Asphalt (composition) shingle
Chimney (number of)	0
Chimney Material	
Construction System	Unknown
Foundation Type	Continuous
Foundation Material	Concrete Block
Exterior Material	"Synthetics (vinyl, tarpaper, asbestos, etc)", Brick
Window (Type, pattern, material)	1/1 double hung wood
Porch	1 Story front
Porch 2	
Porch Enclosure	
Back Porch (if visible)	
Carport and/or Garage Form	
Carport/Garage Status	
Carport/Garage Size	
Carport/Garage Enclosure	
Outbuildings	

Outbuilding Records (type, use,	
exterior material)	
Setting/Grounds Notes	
Additional Notes	

Resource Category	Building
Resource Number	54
Property Number	51
Photo 1	



Photo 3	
Photo 4	
Property Name	
Address	1114 Springfield Street
Use (original, subsequent, current)	Residential
Date of Construction	1925
Building Type	Houses
House Type	Single-family House
Single-Family House Type	1 TO 1.5 STORY Bungalow (cross gable, front gable, side gable, or hip)
If Ranch House (select type)	
Architectural Style	No Academic Style
Number of Stories	1
Roof Type	Нір
Roof Material	Asphalt (composition) shingle
Chimney (number of)	1
Chimney Material	Brick
Construction System	Wood
Foundation Type	Pier/Post (no infil)
Foundation Material	Brick
Exterior Material	Concrete, "Synthetics (vinyl, tarpaper, asbestos, etc)"
Window (Type, pattern, material) Porch	2/2 wood double hung, 6/6 double hung vinyl
Porch 2	1 Story front Side Porch
Porch Enclosure	
Back Porch (if visible)	
Carport and/or Garage Form	
Carport/Garage Status	
Carport/Garage Size	
Carport/Garage Enclosure	
Carport Jarage Linciosure	

Outbuildings	
Outbuilding Records (type, use,	
exterior material)	
Setting/Grounds Notes	
Additional Notes	

Resource Category Resource Number	Building
Resource Number	55
Property Number Photo 1	52
Photo 2	

Photo 3	
Photo 4 Property Name Address	1118 Springfield Street
Use (original, subsequent, current)	Residential
Date of Construction	1910
Building Type	Houses
House Type	Single-family House
Single-Family House Type	1 TO 1.5 STORY Shotgun
If Ranch House (select type)	
Architectural Style	No Academic Style
Number of Stories	1
Roof Type	Hip
Roof Material	Asphalt (composition) shingle
Chimney (number of)	1
Chimney Material	Brick
Construction System	Wood
Foundation Type	Continuous
Foundation Material	Concrete Block
Exterior Material	"Synthetics (vinyl, tarpaper, asbestos, etc)"
Window (Type, pattern, material)	6/6 double hung vinyl
Porch	1 Story front
Porch 2	
Porch Enclosure	Infilled with walls
Back Porch (if visible)	
Carport and/or Garage Form	
Carport/Garage Status	
Carport/Garage Size	
Carport/Garage Enclosure	
Outbuildings	Non-historic outbuilding observed

Outbuilding Records (type, use,	
exterior material)	
Setting/Grounds Notes	
Additional Notes	

Resource Category	Building
Resource Category Resource Number	56
Property Number	53
Photo 1	
Photo 2	

Photo 3	
	sta
	and the second
Photo 4	
Property Name	Seaboard Freight Station
Address	703 Louisville Road
Use (original, subsequent, current)	Industrial, now vacant
Date of Construction	1929
Building Type	Railroad-Related: Freight Depot
House Type	
Single-Family House Type	
If Ranch House (select type)	
Architectural Style	No Academic Style
Number of Stories	1
Roof Type	Flat
Roof Material	Unknown
Chimney (number of)	0
Chimney Material	
Construction System	Masonry
Foundation Type	Continuous
Foundation Material	Brick
Exterior Material	Brick
Window (Type, pattern, material)	1/1 double hung, aluminum
Porch	1 Story front, Side Porch
Porch 2 Porch Enclosure	1 Story front
	Yes
Back Porch (if visible) Carport and/or Garage Form	
Carport and/or Garage Form Carport/Garage Status	
Carport/Garage Size	
Carport/Garage Enclosure	
Outbuildings	
Vatualialitys	

Outbuilding Records (type, use, exterior material)	
Setting/Grounds Notes	Next to canal
Additional Notes	

Resource Category	Building
Resource Number	57
Property Number	54
Photo 1	
Photo 2	<image/>

Photo 3	<image/>
Photo 4	
Property Name	The Prophecy Church
Address	23 Pritchard Street
Use (original, subsequent, current)	Church
Date of Construction	1956
Building Type	Churches/ Places of Worship
House Type	
Single-Family House Type	
If Ranch House (select type)	
Architectural Style	Commercial Plain (early 20th Century)
Number of Stories	
Roof Type Roof Material	Gable (cross, front, multi or side)
	Asphalt (composition) shingle 0
Chimney (number of) Chimney Material	
Construction System	Masonry
Foundation Type	Slab
Foundation Material	Concrete poured
Exterior Material	Concrete
Window (Type, pattern, material)	1/1, aluminum, double hung
Porch	1 Story front
Porch 2	
Porch Enclosure	
Back Porch (if visible)	
Carport and/or Garage Form	
Carport/Garage Status	
Carport/Garage Size	
Carport/Garage Enclosure	
Outbuildings	

Outbuilding Records (type, use,	
exterior material)	
Setting/Grounds Notes	
Additional Notes	

Resource Category	Building
Resource Number	58
Property Number	55
Photo 1	

Photo 2	
Photo 3	
Photo 4	
Property Name	St. Marks Baptist Churc
Address	905 Louisville Road
Use (original, subsequent, current)	Church
Date of Construction	1975
Building Type	Churches/ Places of Worship
House Type	
Single-Family House Type	
If Ranch House (select type)	Commercial Plain (aarly 20th Contury)
Architectural Style	Commercial Plain (early 20th Century)
Number of Stories	1

Roof Type	Gable (cross, front, multi or side)
Roof Material	Asphalt (composition) shingle
Chimney (number of)	0
Chimney Material	
Construction System	Masonry
Foundation Type	Slab
Foundation Material	Concrete poured
Exterior Material	Concrete
Window (Type, pattern, material)	1/1, double hung, screens
Porch	1 Story front
Porch 2	
Porch Enclosure	
Back Porch (if visible)	
Carport and/or Garage Form	
Carport/Garage Status	
Carport/Garage Size	
Carport/Garage Enclosure	
Outbuildings	
Outbuilding Records (type, use,	
exterior material)	
Setting/Grounds Notes	Grass parking lot
Additional Notes	

Resource Category Resource Number	Building
Resource Number	59
Property Number Photo 1	56
Photo 1	
Photo 2	<image/>

Photo 3	<image/>
Photo 4	
Property Name	Gulf Service Station
Address	62 Louisville Road
Use (original, subsequent, current)	Gas Station now car wash
Date of Construction	1930
Building Type	Commercial Buildings (retail & office)
House Type	
Single-Family House Type	
If Ranch House (select type)	
Architectural Style	No Academic Style
Number of Stories	1
Roof Type	Flat
Roof Material	Unknown
Chimney (number of)	0
Chimney Material	
Construction System	Masonry
Foundation Type Foundation Material	Slab Unknown/obscured
Exterior Material	Brick
Window (Type, pattern, material)	Boarded
Porch	1 Story front
Porch 2	
Porch Enclosure	
Back Porch (if visible)	
Carport and/or Garage Form	
Carport/Garage Status	
Carport/Garage Size	
Carport/Garage Enclosure	
Outbuildings	

Outbuilding Records (type, use, exterior material)	
Setting/Grounds Notes	
Additional Notes	Mr. Brown owns it, Mr Allen runs car wash

Resource Category	Building
Resource Number	60
Property Number	57
Photo 1	
Photo 2	<image/>
Photo 3	
Photo 4	
Property Name	
Address	8-10 Rothwell Street
Use (original, subsequent, current)	Residential duplex
Date of Construction	1910
Building Type	Houses
House Type	Duplex

Single-Family House Type	1 TO 1.5 STORY Central Hallway Cottage
If Ranch House (select type)	
Architectural Style	No Academic Style
Number of Stories	1
Roof Type	Gable (cross, front, multi or side)
Roof Material	Asphalt (composition) shingle
Chimney (number of)	1
Chimney Material	Stuccoed masonry
Construction System	Masonry
Foundation Type	Pier/Post (no infill)
Foundation Material	Concrete Block
Exterior Material	Concrete , "Synthetics (vinyl, tarpaper, asbestos, etc)"
Window (Type, pattern, material)	1:1, double hung, aluminum
Porch	1 Story front
Porch 2	Side Porch
Porch Enclosure	
Back Porch (if visible)	
Carport and/or Garage Form	
Carport/Garage Status	
Carport/Garage Size	
Carport/Garage Enclosure	
Outbuildings	
Outbuilding Records (type, use,	
exterior material)	
Setting/Grounds Notes	
Additional Notes	

Resource Category	Building
Resource Number	61
Property Number	58
Photo 1	




Photo 3	
Photo 3	<image/>
Property Name	Samuel Fuller Sr House
Address	12 and 1/2 Rothwell Street
Use (original, subsequent, current)	Residential
Date of Construction	1910 Houses
Building Type	Houses Single family House
House Type Single Family House Type	Single-family House 2 STORY Side Hallway
Single-Family House Type	
If Ranch House (select type) Architectural Style	No Academic Style
Number of Stories	2
Roof Type	Hip
Roof Material	Asphalt (composition) shingle
Chimney (number of)	0
Chimney Material	
Similey Material	

Construction System	Wood
Foundation Type	Pier/PoStreet (with infill)
Foundation Material	Stucco
Exterior Material	Wood
Window (Type, pattern, material)	2:2 wood, variety of picture windows
Porch	2 Story front
Porch 2	
Porch Enclosure	
Back Porch (if visible)	
Carport and/or Garage Form	
Carport/Garage Status	
Carport/Garage Size	
Carport/Garage Enclosure	
Outbuildings	
Outbuilding Records (type, use,	
exterior material)	
Setting/Grounds Notes	
Additional Notes	Addition with shed roof attached. Said to be the Samuel Fuller Jr. House

Resource Category	Building
Resource Number	62
Property Number	59
Photo 1	
Photo 2	<image/>

Photo 3	
	the subtration of
	The William W. Walter
	- The first and the first of th
Photo 4	
Property Name	
Address	12 Rothwell Street
Use (original, subsequent, current)	Residential
Date of Construction	1910
Building Type	Houses
House Type	Duplex
Single-Family House Type	1 TO 1.5 STORY Side Gable Cottage
If Ranch House (select type)	
Architectural Style	No Academic Style
Number of Stories	1
Roof Type	Нір
Roof Material	Steel/Steel alloy (tin)
Chimney (number of)	0
Chimney Material	
Construction System	Wood
Foundation Type	Pier/PoStreet (with infill)
Foundation Material	Brick
Exterior Material	"Synthetics (vinyl, tarpaper, asbestos, etc)", Brick, Wood
Window (Type, pattern, material)	6/6 double hung, boarded
Porch	1 Story front
Porch 2	
Porch Enclosure	
Back Porch (if visible)	
Carport and/or Garage Form	
Carport/Garage Status	
Carport/Garage Size	

Outbuilding Records (type, use,	
exterior material)	
Setting/Grounds Notes	
Additional Notes	

Resource Category	Building
Resource Category Resource Number	63
Property Number	60
Property Number Photo 1	

Photo 2	<image/>
Photo 3	
Photo 4	
Property Name	
Address	14 Rothwell Street
Use (original, subsequent, current)	Residential
Date of Construction	1910
Building Type	Houses
House Type	Single-family House
Single-Family House Type	1 TO 1 STORY Bungalow (cross gable, front gable, side gable, or hip)
If Ranch House (select type)	
Architectural Style	No Academic Style

Number of Stories	1
Roof Type	Gable (cross, front, multi or side)
Roof Material	Asphalt (composition) shingle
Chimney (number of)	0
Chimney Material	
Construction System	Wood
Foundation Type	Pier/Post (no infill)
Foundation Material	Brick
Exterior Material	Wood
Window (Type, pattern, material)	1:1, aluminum
Porch	1 Story front
N 1 4	

Window (Type, pattern, material)	1:1, aluminum
Porch	1 Story front
Porch 2	Side Porch
Porch Enclosure	
Back Porch (if visible)	
Carport and/or Garage Form	
Carport/Garage Status	
Carport/Garage Size	
Carport/Garage Enclosure	
Outbuildings	
Outbuilding Records (type, use,	
exterior material)	
Setting/Grounds Notes	
Additional Notes	

Resource Category	Building
Resource Category Resource Number	64
Property Number	61
Property Number Photo 1	<image/>

Photo 2
Photo 3
Photo 4
Property Name
Address 9 Rothwell Street
Address 9 Rothwell Street Jse (original, subsequent, current) Residential
Address9 Rothwell StreetJse (original, subsequent, current)ResidentialDate of Construction1910
Address9 Rothwell StreetJse (original, subsequent, current)ResidentialDate of Construction1910Building TypeHouses
Address9 Rothwell StreetJse (original, subsequent, current)ResidentialDate of Construction1910Building TypeHousesHouse TypeSingle-family House
Address9 Rothwell StreetJse (original, subsequent, current)ResidentialDate of Construction1910Building TypeHousestouse TypeSingle-family HouseSingle-Family House Type1 TO 1 STORY Bungalow (cross gable, front gable, side gable, or hip)
Address9 Rothwell StreetJse (original, subsequent, current)ResidentialDate of Construction1910Building TypeHousesHouse TypeSingle-family HouseSingle-Family House Type1 TO 1 STORY Bungalow (cross gable, front gable, side gable,

2/18/2022

Number of Stories	1
Roof Type	Gable (cross, front, multi or side)
Roof Material	Asphalt (composition) shingle
Chimney (number of)	0
Chimney Material	
Construction System	Wood
Foundation Type	Pier/Post (no infill)
Foundation Material	Concrete Block
Exterior Material	Wood
Window (Type, pattern, material)	2:2, aluminum
Porch	1 Story front
Porch 2	
Porch Enclosure	
Back Porch (if visible)	
Carport and/or Garage Form	
Carport/Garage Status	
Carport/Garage Size	
Carport/Garage Enclosure	
Outbuildings	
Outbuilding Records (type, use,	
exterior material)	
Setting/Grounds Notes	
Additional Notes	

Resource Category	Building
Resource Category Resource Number	65
Property Number	62
Property Number Photo 1	

Photo 2	<image/>
Photo 3	
Photo 4	
Property Name	
Address	7 Rothwell Street
Use (original, subsequent, current)	Residential
Date of Construction	1910
Building Type	Houses
House Type	Single-family House
Single-Family House Type	1 TO 1 STORY Bungalow (cross gable, front gable, side gable, or hip)
If Ranch House (select type)	
Architectural Style	No Academic Style
Number of Stories	1
Roof Type	Gable (cross, front, multi or side)
Roof Material	Asphalt (composition) shingle
Chimney (number of)	0
Chimney Material	
Construction System	Masonry
Foundation Type	Pier/Post (no infil)
Foundation Material	Concrete Block
Exterior Material Window (Type, pattern, material)	Metal 2:2 aluminum
Porch	1 Story front
Porch 2	
Porch Enclosure	
Back Porch (if visible)	
Carport and/or Garage Form	
Carport/Garage Status	
Carport/Garage Size	
Carport Garage Size	

Carport/Garage Enclosure	
Outbuildings	
Outbuilding Records (type, use, exterior material)	
Setting/Grounds Notes	
Additional Notes	

Resource Category Resource Number	Building
Resource Number	66
Property Number	63
Resource Number Property Number Photo 1	

Photo 2	<image/>
Photo 3	
Photo 4	
Property Name	
Address	6 Rothwell Street
Use (original, subsequent, current)	Residential
Date of Construction	1910
Building Type	Houses
House Type	Single-family House
Single-Family House Type	1 TO 1 STORY Bungalow (cross gable, front gable, side gable, or hip)
If Ranch House (select type)	
Architectural Style	No Academic Style
Number of Stories	1
Roof Type	Gable (cross, front, multi or side)
Roof Material	Asphalt (composition) shingle
Chimney (number of)	0
Chimney Material	
Construction System	Wood
Foundation Type	Continuous
Foundation Material	Concrete poured
Exterior Material	"Synthetics (vinyl, tarpaper, asbestos, etc)"
Window (Type, pattern, material)	1:2vinyl
Porch	1 Story front
Porch 2 Porch Enclosure	
Back Porch (if visible)	
Carport and/or Garage Form	
Carport/Garage Status	
Carport/Garage Size	

Carport/Garage Enclosure	
Outbuildings	
Outbuilding Records (type, use, exterior material)	
Setting/Grounds Notes	
Additional Notes	

Building
67
64

Photo 2	<image/>
Photo 3	
Photo 4	
Property Name	
Address	3 Rothwell Street
Use (original, subsequent, current)	Residential
Date of Construction	1910
Building Type	Houses
House Type	Single-family House
Single-Family House Type	1 TO 1 STORY Bungalow (cross gable, front gable, side gable, or hip)
If Ranch House (select type)	
Architectural Style	No Academic Style
Number of Stories	1
Roof Type	Gable (cross, front, multi or side)
Roof Material	Asphalt (composition) shingle
Chimney (number of)	0
Chimney Material	
Construction System	Unknown
Foundation Type	Pier/PoStreet (with infill)
Foundation Material	Brick
Exterior Material	"Synthetics (vinyl, tarpaper, asbestos, etc)"
Window (Type, pattern, material)	6:6 vinyl
Porch	1 Story front
Porch 2	
Porch Enclosure	
Back Porch (if visible)	
Carport and/or Garage Form	
Carport/Garage Status	
Carport/Garage Size	

Carport/Garage Enclosure	
Outbuildings	
Outbuilding Records (type, use, exterior material)	
Setting/Grounds Notes	
Additional Notes	

Resource Category	Building
Resource Category Resource Number	68 65
Property Number	65
Property Number Photo 1	

Photo 2	<image/>
Photo 3	
Photo 4	
Property Name	
Address	1 Rothwell Street
Use (original, subsequent, current)	Residential
Date of Construction	1910
Building Type	Houses
House Type	Single-family House
Single-Family House Type	1 TO 1 STORY Bungalow (cross gable, front gable, side gable, or hip)
If Ranch House (select type)	
Architectural Style	No Academic Style
Number of Stories	
Roof Type	Gable (cross, front, multi or side)
Roof Material	Asphalt (composition) shingle
Chimney (number of)	0
Chimney Material	
Construction System	Wood Disr/Dest (no infill)
Foundation Type Foundation Material	Pier/Post (no infill) Concrete Block
Exterior Material	Metal
Window (Type, pattern, material)	1:1 vinyl
Porch	1 Story front
Porch 2	
Porch Enclosure	
Back Porch (if visible)	
Carport and/or Garage Form	
Carport/Garage Status	
Carport/Garage Size	

Carport/Garage Enclosure	
Outbuildings	
Outbuilding Records (type, use, exterior material)	
Setting/Grounds Notes	
Additional Notes	

Resource Category	Building
Resource Number	69
Property Number	66
Photo 1	
Photo 2	<image/>
Photo 3	
Photo 4	
Property Name	
Address	4 Miliken Street
Use (original, subsequent, current)	Residential
Date of Construction	1920
Building Type	Houses
House Type	Duplex

Single-Family House Type	1 TO 1.5 STORY Bungalow (cross gable, front gable, side gable,
	or hip)
If Ranch House (select type)	
Architectural Style	No Academic Style
Number of Stories	1
Roof Type	Нір
Roof Material	Asphalt (composition) shingle
Chimney (number of)	1
Chimney Material	Stuccoed masonry
Construction System	Wood
Foundation Type	Pier/Post (no infill)
Foundation Material	Brick
Exterior Material	Wood
Window (Type, pattern, material)	6:6, wood
Porch	1 Story front
Porch 2	
Porch Enclosure	
Back Porch (if visible)	
Carport and/or Garage Form	
Carport/Garage Status	
Carport/Garage Size	
Carport/Garage Enclosure	
Outbuildings	
Outbuilding Records (type, use,	
exterior material)	
Setting/Grounds Notes	
Additional Notes	

Resource Category	Building
Resource Number	70
Property Number	67
Photo 1	
Photo 2	<image/>

Photo 3	<image/>
Photo 4	
Property Name	
Address	36 Miliken Street
Use (original, subsequent, current)	Residential
Date of Construction	1956
Building Type	Houses
House Type	Single-family House
Single-Family House Type	1 TO 1.5 STORY Ranch House (alphabet, architect designed, bungalow ranch, compact, courtyard, linear, rambling)
If Ranch House (select type)	Bungalow ranch
Architectural Style	No Academic Style
Number of Stories	1
Roof Type	Hip
Roof Material	Asphalt (composition) shingle
Chimney (number of)	1
Chimney Material	Concrete block
Construction System	Masonry
Foundation Type	Continuous
Foundation Material	Concrete Block
Exterior Material	Concrete
Window (Type, pattern, material)	2:2 Elwood, original, picture window
Porch	1 Story front
Porch 2	
Porch Enclosure	
Back Porch (if visible)	
Carport and/or Garage Form	
Carport/Garage Status	
Carport/Garage Size	
Carport/Garage Enclosure	

Outbuildings	
Outbuilding Records (type, use,	
exterior material)	
Setting/Grounds Notes	
Additional Notes	

Resource Category	Building
Resource Number	71
Property Number	68
Photo 1	

Photo 2	<image/>
Photo 3	
Photo 4	
Property Name	
Address	9 Miliken Street
Use (original, subsequent, current)	Residential
Date of Construction	1920
Building Type	Houses
House Type	Single-family House
Single-Family House Type	1 TO 1.5 STORY Bungalow (cross gable, front gable, side gable, or hip)
If Ranch House (select type)	
Architectural Style	No Academic Style
Number of Stories	1
Roof Type	Gable (cross, front, multi or side)
Roof Material	Asphalt (composition) shingle
Chimney (number of)	0
Chimney Material	
Construction System	Wood
Foundation Type	Pier/Post (no infil)
Foundation Material	Brick
Exterior Material	"Synthetics (vinyl, tarpaper, asbestos, etc)"
Window (Type, pattern, material) Porch	6:6 vinyl 1 Story front
Porch 2	
Porch Enclosure	- <u> </u>
Back Porch (if visible)	-
Carport and/or Garage Form	-
Carport/Garage Status	+
Carport/Garage Size	-
Saipoir Jaiage Jize	

Carport/Garage Enclosure	
Outbuildings	
Outbuilding Records (type, use, exterior material)	
Setting/Grounds Notes	
Additional Notes	

Resource Category	Building
Resource Number	72
Property Number	69
Photo 1	

Photo 3 Photo 4	
Photo 4	
Property Name	
Address 7 Miliken Street	
Use (original, subsequent, current) Residential	
Date of Construction 1920	
Building Type Houses	
House Type Single-family House	
Single-Family House Type1 TO 1.5 STORY Bungalow (cross gable, front gable, side gabl or hip)	e,
If Ranch House (select type)	
Architectural Style No Academic Style	
Number of Stories 1	
Roof Type Gable (cross, front, multi or side)	
Roof Material Asphalt (composition) shingle	
Chimney (number of) 0	
Chimney Material	
Construction System Wood Foundation Type Pier/Post (no infill)	
Foundation Type Pier/Post (no infill) Foundation Material Brick	
Exterior Material Brick "Synthetics (vinyl, tarpaper, asbestos, etc)"	
Exterior MaterialSynthetics (Miy), tarpaper, asbestos, etc)Window (Type, pattern, material)Vinyl 1:1	
Porch 1 Story front	
Porch 2	
Porch Enclosure	
Back Porch (if visible)	
Carport and/or Garage Form	
Carport/Garage Status	
Carport/Garage Size	

Carport/Garage Enclosure	
Outbuildings	
Outbuilding Records (type, use, exterior material)	
Setting/Grounds Notes	
Additional Notes	

Resource Category	Building
Resource Number	73
Property Number	70
Property Number Photo 1	<image/>
Photo 2	<image/>

Photo 3	
Photo 4	
Property Name	
Address	69 Clay Street
Use (original, subsequent, current)	Residential
Date of Construction	1945
Building Type	Houses
House Type	Single-family House
Single-Family House Type	1 TO 1.5 STORY Ranch House (alphabet, architect designed,
	bungalow ranch, compact, courtyard, linear, rambling)
If Ranch House (select type)	Bungalow ranch
Architectural Style	No Academic Style
Number of Stories	1
Roof Type	Gable (cross, front, multi or side)
Roof Material	Asphalt (composition) shingle
Chimney (number of)	0
Chimney Material	Masaan
Construction System Foundation Type	Masonry Continuous
Foundation Material	Concrete Block
Exterior Material	Concrete
Window (Type, pattern, material)	6:06
Porch	1 Story front
Porch 2	
Porch Enclosure	
Back Porch (if visible)	
Carport and/or Garage Form	
Carport/Garage Status	
Carport/Garage Size	
Carport/Garage Enclosure	

Outbuildings	
Outbuilding Records (type, use,	
exterior material)	
Setting/Grounds Notes	
Additional Notes	

Resource Category Resource Number	Building
Resource Number	74
Property Number	71
Property Number Photo 1	

Photo 2	<image/>
Photo 3	
Photo 4	
Property Name	
Address	11 Clay Street
Use (original, subsequent, current)	Residential
Date of Construction	1945
Building Type	Houses
House Type	Single-family House
Single-Family House Type	1 TO 1 STORY Bungalow (cross gable, front gable, side gable, or hip)
If Ranch House (select type)	Bungalow ranch
Architectural Style	No Academic Style
Number of Stories	1
Roof Type	Gable (cross, front, multi or side)
Roof Material	Asphalt (composition) shingle
Chimney (number of)	0
Chimney Material	
Construction System	Masonry
Foundation Type	Continuous
Foundation Material	Concrete Block
Exterior Material	Brick
Window (Type, pattern, material)	1:1 vinyl
Porch	1 Story front
Porch 2	
Porch Enclosure	
Back Porch (if visible)	
Carport and/or Garage Form	
Carport/Garage Status	
Carport/Garage Size	

Carport/Garage Enclosure	
Outbuildings	
Outbuilding Records (type, use, exterior material)	
Setting/Grounds Notes	
Additional Notes	Grandma knows history of the block

Resource Category	Building
Resource Number	75
Property Number	73
Property Number Photo 1	

Photo 2	<image/>
Photo 3	
Photo 4	
Property Name	
Address	5 Clay Street
Use (original, subsequent, current)	Residential
Date of Construction	1920
Building Type	Houses
House Type	Single-family House
Single-Family House Type	1 TO 1.5 STORY Ranch House (alphabet, architect designed, bungalow ranch, compact, courtyard, linear, rambling)
If Ranch House (select type)	Bungalow ranch
Architectural Style	No Academic Style
Number of Stories	1
Roof Type	Gable (cross, front, multi or side)
Roof Material	Asphalt (composition) shingle
Chimney (number of)	0
Chimney Material	
Construction System	Masonry
Foundation Type	Continuous
Foundation Material	Concrete Block
Exterior Material	Concrete , Brick
Window (Type, pattern, material) Porch	Boarded
Porch 2	1 Story front
Porch Enclosure	
Back Porch (if visible)	
Carport and/or Garage Form	
Carport/Garage Status	
Carport/Garage Size	
Sarport Sarage Size	

Carport/Garage Enclosure	
Outbuildings	
Outbuilding Records (type, use, exterior material)	
Setting/Grounds Notes	
Additional Notes	

Resource Category	Building
Resource Category Resource Number	76
Property Number	74
Photo 1	
Photo 2	

Photo 3	<image/>
Photo 4	
Property Name	
Address	20 Clay Street
Use (original, subsequent, current)	Residential
Date of Construction	1960
Building Type	Houses
House Type	Single-family House
Single-Family House Type	1 TO 1.5 STORY Ranch House (alphabet, architect designed,
	bungalow ranch, compact, courtyard, linear, rambling)
If Ranch House (select type)	Bungalow ranch
Architectural Style	No Academic Style
Number of Stories	1
Roof Type	Hip
Roof Material	Asphalt (composition) shingle
Chimney (number of)	
Chimney Material	Concrete block
Construction System	Masonry
Foundation Type Foundation Material	Continuous Concrete Block
Exterior Material	
Window (Type, pattern, material)	Concrete , "Synthetics (vinyl, tarpaper, asbestos, etc)" Mix of original wood 2:2 and picture window
Porch	1 Story front
Porch 2	
Porch Enclosure	
Back Porch (if visible)	
Carport and/or Garage Form	
Carport/Garage Status	
Carport/Garage Size	
Carport/Garage Enclosure	

Outbuildings	
Outbuilding Records (type, use,	
exterior material)	
Setting/Grounds Notes	
Additional Notes	

Resource Category	Building
Resource Number	77
Property Number	75
Photo 1	
Photo 2	<image/>
Photo 3	
Photo 4	
Property Name	
Address	16 Clay Street
Use (original, subsequent, current)	Residential
Date of Construction	1951
Building Type	Houses
House Type	Single-family House

Single-Family House Type	1 TO 1.5 STORY Ranch House (alphabet, architect designed,
	bungalow ranch, compact, courtyard, linear, rambling)
If Ranch House (select type)	Bungalow ranch
Architectural Style	No Academic Style
Number of Stories	1
Roof Type	Нір
Roof Material	Asphalt (composition) shingle
Chimney (number of)	0
Chimney Material	
Construction System	Masonry
Foundation Type	Continuous
Foundation Material	Concrete Block
Exterior Material	Brick, Concrete
Window (Type, pattern, material)	2:2 and picture window aluminum and wood
Porch	1 Story front
Porch 2	
Porch Enclosure	
Back Porch (if visible)	
Carport and/or Garage Form	
Carport/Garage Status	
Carport/Garage Size	
Carport/Garage Enclosure	
Outbuildings	
Outbuilding Records (type, use,	
exterior material)	
Setting/Grounds Notes	
Additional Notes	

Building
78
76

Photo 2	
	<image/>
Photo 3	<image/>
Photo 4	
Property Name	
Address	68 Louisville Road
Use (original, subsequent, current)	Residential
Date of Construction	1938
Building Type	Houses
House Type	Single-family House
Single-Family House Type	1 TO 1.5 STORY Bungalow (cross gable, front gable, side gable, or hip)
If Ranch House (select type)	
Architectural Style	No Academic Style
J	

Number of Stories	1
Roof Type	Clipped Gable/Jerkinhead
Roof Material	Asphalt (composition) shingle
Chimney (number of)	0
Chimney Material	
Construction System	Unknown
Foundation Type	Continuous
Foundation Material	Concrete Block
Exterior Material	"Synthetics (vinyl, tarpaper, asbestos, etc)"
Window (Type, pattern, material)	1:1 aluminum
Porch	1 Story front
Porch 2	
Porch Enclosure	
Back Porch (if visible)	Yes
Carport and/or Garage Form	
Carport/Garage Status	
Carport/Garage Size	
Carport/Garage Enclosure	
Outbuildings	
Outbuilding Records (type, use,	
exterior material)	
Setting/Grounds Notes	
Additional Notes	

Photo 2	<image/>
Photo 3	<image/>
Photo 4	
Property Name	
Address	3 Brickyard Street
Use (original, subsequent, current)	Residential
Date of Construction	1938
Building Type	Houses Single family House
House Type	Single-family House
Single-Family House Type	1 TO 1.5 STORY Bungalow (cross gable, front gable, side gable, or hip)
If Ranch House (select type)	
Architectural Style	No Academic Style

Number of Stories	1
Roof Type	Gable (cross, front, multi or side)
Roof Material	Asphalt (composition) shingle
Chimney (number of)	1
Chimney Material	Brick
Construction System	Masonry
Foundation Type	Continuous
Foundation Material	Concrete Block
Exterior Material	Concrete
Window (Type, pattern, material)	6:6 wood
Porch	1 Story front
Porch 2	
Porch Enclosure	
Back Porch (if visible)	
Carport and/or Garage Form	
Carport/Garage Status	
Carport/Garage Size	
Carport/Garage Enclosure	
Outbuildings	
Outbuilding Records (type, use,	

exterior material)

Additional Notes

Setting/Grounds Notes

Resource Category	Building
Resource Number	80
Property Number	78
Photo 1	<image/>




Photo 3	<image/>
Photo 4	
Property Name	
Address	13 Brickyard Street
Use (original, subsequent, current)	Residential
Date of Construction	1951
Building Type	Houses
House Type	Single-family House
Single-Family House Type	1 TO 1.5 STORY Bungalow (cross gable, front gable, side gable, or hip)
If Ranch House (select type)	
Architectural Style	No Academic Style
Number of Stories	1
Roof Type	Gable (cross, front, multi or side)
Roof Material	Asphalt (composition) shingle
Chimney (number of)	0
Chimney Material	
Construction System	Masonry
Foundation Type	Continuous
Foundation Material	Concrete Block
Exterior Material	Concrete , Wood
Window (Type, pattern, material)	6:6 vinyl
Porch	1 Story front
Porch 2	
Porch Enclosure	
Back Porch (if visible)	
Carport and/or Garage Form	
Carport/Garage Status	
Carport/Garage Size	
Carport/Garage Enclosure	

Outbuildings	
Outbuilding Records (type, use,	
exterior material)	
Setting/Grounds Notes	
Additional Notes	1.5 Story house, raised

Resource Category	Building
Resource Number	81
Property Number	79
Photo 1	<image/>
Photo 2	<image/>
Photo 3	
Photo 4	
Property Name	
Address	15 Brickyard Street
Use (original, subsequent, current)	Residential
Date of Construction	1951
Building Type	Houses
House Type	Single-family House

Single-Family House Type	1 TO 1.5 STORY Ranch House (alphabet, architect designed,
	bungalow ranch, compact, courtyard, linear, rambling)
If Ranch House (select type)	Bungalow ranch
Architectural Style	No Academic Style
Number of Stories	1
Roof Type	Нір
Roof Material	Asphalt (composition) shingle
Chimney (number of)	1
Chimney Material	Concrete block
Construction System	Masonry
Foundation Type	Continuous
Foundation Material	Concrete Block
Exterior Material	Concrete
Window (Type, pattern, material)	2:2 aluminum
Porch	1 Story front
Porch 2	
Porch Enclosure	
Back Porch (if visible)	
Carport and/or Garage Form	
Carport/Garage Status	
Carport/Garage Size	
Carport/Garage Enclosure	
Outbuildings	
Outbuilding Records (type, use,	
exterior material)	
Setting/Grounds Notes	Front Stoop
Additional Notes	Geometric pattern concrete block

Resource Category	Building
Resource Number	82
Property Number	80
Photo 1	
Photo 2	<image/>

Photo 3	
	an and
	MAL SHARE
	All and the second of the seco
	A REAL PROPERTY OF A REAL PROPER
	March 1997
Photo 4	
Property Name	
Address	17 Brickyard Street
Use (original, subsequent, current)	Residential
Date of Construction	1951
Building Type	Houses
House Type	Single-family House
Single-Family House Type	1 TO 1.5 STORY Ranch House (alphabet, architect designed,
	bungalow ranch, compact, courtyard, linear, rambling)
If Ranch House (select type)	Bungalow ranch
Architectural Style	No Academic Style
Number of Stories	1
Roof Type	Hip
Roof Material	Asphalt (composition) shingle
Chimney (number of)	
Chimney Material	Concrete block
Construction System	Masonry
Foundation Type	Continuous
Foundation Material Exterior Material	Concrete Block
	Concrete
Window (Type, pattern, material) Porch	2:2 aluminum 1 Story front, Side Porch
Porch 2	Side Porch
Porch Enclosure	Side Forch
Back Porch (if visible)	
Carport and/or Garage Form	
Carport/Garage Status	
Carport/Garage Size	
Carport/Garage Enclosure	
Carport/Garage Enclosure	

Outbuildings	
Outbuilding Records (type, use,	
exterior material)	
Setting/Grounds Notes	
Additional Notes	Geometric pattern concrete block

Resource Category	Building
Resource Number	83
Property Number	81
Photo 1	<image/>
Photo 2	<image/>

Photo 3	
	The second second second
Photo 4	
Property Name	
Address	19 Brickyard Street
Use (original, subsequent, current)	Residential, now a duplex
Date of Construction	1951
Building Type	Houses
House Type	Single-family House
Single-Family House Type	1 TO 1.5 STORY Ranch House (alphabet, architect designed,
	bungalow ranch, compact, courtyard, linear, rambling)
If Ranch House (select type)	Bungalow ranch
Architectural Style	No Academic Style
Number of Stories	1
Roof Type	Hip
Roof Material	Asphalt (composition) shingle
Chimney (number of)	1 Concerts black
Chimney Material Construction System	Concrete block
Foundation Type	Masonry Continuous
Foundation Material	Concrete Block
Exterior Material	Concrete , Brick
Window (Type, pattern, material)	1:1 aluminum
Porch	1 Story front
Porch 2	
Porch Enclosure	
Back Porch (if visible)	
Carport and/or Garage Form	Attached
Carport/Garage Status	Historic
Carport/Garage Size	1-car
Carport/Garage Enclosure	Converted to living space

Outbuildings	
Outbuilding Records (type, use,	
exterior material)	
Setting/Grounds Notes	
Additional Notes	

Resource Category	Building
Resource Number	84
Property Number	82
Photo 1	



Photo 3	
Photo 4	
Property Name	
Address	14 Brickyard Street
Use (original, subsequent, current)	Residential
Date of Construction	1950
Building Type	Houses
House Type	Single-family House
Single-Family House Type	1 TO 1.5 STORY Bungalow (cross gable, front gable, side gable, or hip)
If Ranch House (select type)	
Architectural Style	No Academic Style
Number of Stories	1
Roof Type	Gable (cross, front, multi or side)
Roof Material	Asphalt (composition) shingle
Chimney (number of)	0
Chimney Material	
Construction System	Masonry
Foundation Type	Continuous
Foundation Material	Concrete Block
Exterior Material	Brick, "Synthetics (vinyl, tarpaper, asbestos, etc)"
Window (Type, pattern, material)	2:2 aluminum
Porch	1 Story front
Porch 2 Porch Enclosure	
Back Porch (if visible)	
Carport and/or Garage Form Carport/Garage Status	
Carport/Garage Status	
Carport/Garage Size	
Carport/Garage Enclosure	

Outbuildings	
Outbuilding Records (type, use,	
exterior material)	
Setting/Grounds Notes	
Additional Notes	

Resource Category	Building
Resource Category Resource Number	85
Property Number	83
Property Number Photo 1	

Photo 2	<image/>
Photo 3	
Photo 4	
Property Name	
Address	12 Brickyard Street
Use (original, subsequent, current)	Residential
Date of Construction	1940
Building Type	Houses
House Type	Single-family House
Single-Family House Type	1 TO 1.5 STORY Shotgun
If Ranch House (select type)	
Architectural Style	No Academic Style
Number of Stories	1
Roof Type	Gable (cross, front, multi or side)
Roof Material	Steel/Steel alloy (tin)
Chimney (number of)	1
Chimney Material	Brick
Construction System	Unknown
Foundation Type	Pier/Post (no infill)
Foundation Material	Concrete Block
Exterior Material	"Synthetics (vinyl, tarpaper, asbestos, etc)", Wood
Window (Type, pattern, material)	Streeteel casement and 2:2 aluminum
Porch	1 Story front
Porch 2 Porch Enclosure	
Back Porch (if visible) Carport and/or Garage Form	
Carport and/or Garage Form Carport/Garage Status	
Carport/Garage Status Carport/Garage Size	
Carport/Garage Size Carport/Garage Enclosure	
Carport/Garage Enclosure	

Outbuildings	
Outbuilding Records (type, use,	
exterior material)	
Setting/Grounds Notes	
Additional Notes	

Resource Category	Building
Resource Number	86
Property Number	84
Property Number Photo 1	
Photo 2	<image/>

Photo 3	<image/>
Photo 4	
Property Name	
Address	4 Brickyard Street
Use (original, subsequent, current)	Residential
Date of Construction	1968
Building Type	Houses
House Type	Single-family House
Single-Family House Type	1 TO 1.5 STORY Ranch House (alphabet, architect designed, bungalow ranch, compact, courtyard, linear, rambling)
If Ranch House (select type)	Bungalow ranch
Architectural Style	No Academic Style
Number of Stories	1
Roof Type	Hip
Roof Material	Asphalt (composition) shingle
Chimney (number of)	0
Chimney Material	
Construction System	Masonry
Foundation Type	Slab
Foundation Material	Concrete poured
Exterior Material	Concrete
Window (Type, pattern, material)	6:6 aluminum and fixed single, awnings
Porch	1 Story front
Porch 2	
Porch Enclosure	Infilled with glass
Back Porch (if visible)	
Carport and/or Garage Form	
Carport/Garage Status	
Carport/Garage Size	
Carport/Garage Enclosure	

Outbuildings	
Outbuilding Records (type, use,	
exterior material)	
Setting/Grounds Notes	
Additional Notes	

Resource Category	Building
Resource Category Resource Number	87
Property Number	85
Property Number Photo 1	

Photo 2	
Photo 3	
Photo 4	
Property Name	Savannah and Atlanta Railway Office and Transfer Station
Address	307 Louisville Road
Use (original, subsequent, current)	Industrial
Date of Construction	1920
Building Type	Railroad-Related: Freight Depot
House Type	
Single-Family House Type	
If Ranch House (select type)	No Acadomic Style
Architectural Style	No Academic Style
Number of Stories	2

Roof Type	Hip
Roof Material	Asphalt (composition) shingle
Chimney (number of)	0
Chimney Material	
Construction System	Masonry
Foundation Type	Continuous
Foundation Material	Brick
Exterior Material	Brick
Window (Type, pattern, material)	6:6 wood, double hung
Porch	1 Story front
Porch 2	
Porch Enclosure	
Back Porch (if visible)	Loading dock on side
Carport and/or Garage Form	
Carport/Garage Status	
Carport/Garage Size	
Carport/Garage Enclosure	
Outbuildings	
Outbuilding Records (type, use,	
exterior material)	
Setting/Grounds Notes	
Additional Notes	

Resource Category	Building
Resource Category Resource Number	88
Property Number	86
Photo 1	
Photo 2	

Photo 3	
Photo 4	
Property Name	
Address	309 Stiles Avenue
Use (original, subsequent, current)	Transitional housing, commercial
Date of Construction	1943
Building Type	Commercial Buildings (retail & office)
House Type	
Single-Family House Type	
If Ranch House (select type)	
Architectural Style	No Academic Style
Number of Stories	1
Roof Type	Gable (cross, front, multi or side)
Roof Material	Asphalt (composition) shingle
Chimney (number of)	0
Chimney Material	
Construction System	Masonry
Foundation Type	Continuous
Foundation Material Exterior Material	Brick
	Brick, Metal Fixed or boarded
Window (Type, pattern, material) Porch	1 Story front
Porch 2	
Porch Enclosure	
Back Porch (if visible)	
Carport and/or Garage Form	
Carport/Garage Status	
Carport/Garage Size	
Carport/Garage Enclosure	
Outbuildings	

Outbuilding Records (type, use, exterior material)	
Setting/Grounds Notes	More than one building on the site
Additional Notes	

Resource Category	Building
Resource Number	89
Property Number	87
Photo 1	
Photo 2	
Photo 3	
Photo 4	
Property Name	
Address	1125 Springfield Street
Use (original, subsequent, current)	Residential
Date of Construction	1920
Building Type	Houses
House Type	Single-family House

Single-Family House Type	1 TO 1.5 STORY Central Hallway Cottage
If Ranch House (select type)	
Architectural Style	No Academic Style
Number of Stories	1
Roof Type	Нір
Roof Material	Asphalt (composition) shingle
Chimney (number of)	0
Chimney Material	
Construction System	Wood
Foundation Type	Pier/PoStreet (with infill)
Foundation Material	Unknown/obscured
Exterior Material	Wood, Brick
Window (Type, pattern, material)	2/2 wood
Porch	1 Story front
Porch 2	
Porch Enclosure	
Back Porch (if visible)	Yes, screened
Carport and/or Garage Form	
Carport/Garage Status	
Carport/Garage Size	
Carport/Garage Enclosure	
Outbuildings	
Outbuilding Records (type, use,	
exterior material)	
Setting/Grounds Notes	Large lot
Additional Notes	Good architectural integrity

Resource Category	Building
Resource Number	90
Property Number	88
Photo 1	
Photo 2	
Photo 3	
Photo 4	
Property Name	
Address	1133 Springfield Street
Use (original, subsequent, current)	Residential
Date of Construction	1940
	1, 10
Building Type	Houses

Single-Family House Type	1 TO 1.5 STORY American Small House
If Ranch House (select type)	
Architectural Style	No Academic Style
Number of Stories	1
Roof Type	Нір
Roof Material	Asphalt (composition) shingle
Chimney (number of)	0
Chimney Material	
Construction System	Masonry
Foundation Type	Continuous
Foundation Material	Unknown/obscured
Exterior Material	Stucco
Window (Type, pattern, material)	1-Jan
Porch	1 Story front
Porch 2	
Porch Enclosure	
Back Porch (if visible)	
Carport and/or Garage Form	
Carport/Garage Status	
Carport/Garage Size	
Carport/Garage Enclosure	
Outbuildings	
Outbuilding Records (type, use,	
exterior material)	
Setting/Grounds Notes	
Additional Notes	

Resource Category	Building
Resource Number	91
Property Number	89
Photo 1	<image/>
Photo 2	
Photo 3	
Photo 4	
Property Name	
Address	1136 Springfield Street
Use (original, subsequent, current)	Residential
Date of Construction	1920
Building Type	Houses
House Type	Single-family House

Single-Family House Type	1 TO 1.5 STORY Bungalow (cross gable, front gable, side gable,
	or hip)
If Ranch House (select type)	
Architectural Style	No Academic Style
Number of Stories	1
Roof Type	Gable (cross, front, multi or side)
Roof Material	Asphalt (composition) shingle
Chimney (number of)	0
Chimney Material	
Construction System	Masonry
Foundation Type	Continuous
Foundation Material	Brick
Exterior Material	Brick
Window (Type, pattern, material)	1:1 double hung, aluminum, one picture window
Porch	1 Story front
Porch 2	
Porch Enclosure	
Back Porch (if visible)	
Carport and/or Garage Form	
Carport/Garage Status	
Carport/Garage Size	
Carport/Garage Enclosure	
Outbuildings	Historic outbuildings observed
Outbuilding Records (type, use,	Stuccoed shed
exterior material)	
Setting/Grounds Notes	
Additional Notes	

Resource Category	Building
Resource Number	92
Property Number	90
Photo 1	
Photo 2	
Photo 3	
Photo 4	
Property Name	
Address	1142 Springfield Street
Use (original, subsequent, current)	Residential
Date of Construction	1920
Building Type	Houses
House Type	Single-family House

Single-Family House Type	1 TO 1.5 STORY Bungalow (cross gable, front gable, side gable,
	or hip)
If Ranch House (select type)	
Architectural Style	No Academic Style
Number of Stories	1
Roof Type	Gable (cross, front, multi or side)
Roof Material	Asphalt (composition) shingle
Chimney (number of)	0
Chimney Material	
Construction System	Wood
Foundation Type	Pier/Post (no infill)
Foundation Material	Brick
Exterior Material	Wood
Window (Type, pattern, material)	6:6 vinyl
Porch	1 Story front
Porch 2	
Porch Enclosure	
Back Porch (if visible)	
Carport and/or Garage Form	
Carport/Garage Status	
Carport/Garage Size	
Carport/Garage Enclosure	
Outbuildings	
Outbuilding Records (type, use,	
exterior material)	
Setting/Grounds Notes	
Additional Notes	Was once a duplex
Additional Notes	was once a duplex

Resource Category	Building
Resource Number	93
Property Number	91
Photo 1	<image/>
Photo 2	
Photo 3	
Photo 4	
Property Name	
Address	1120 Springfield Street
Use (original, subsequent, current)	Residential
Date of Construction	1910
Building Type	Houses
House Type	Single-family House

Single-Family House Type	1 TO 1.5 STORY Shotgun
If Ranch House (select type)	
Architectural Style	No Academic Style
Number of Stories	1
Roof Type	Нір
Roof Material	Asphalt (composition) shingle
Chimney (number of)	0
Chimney Material	
Construction System	Wood
Foundation Type	Pier/PoStreet (with infill)
Foundation Material	Concrete Block
Exterior Material	"Synthetics (vinyl, tarpaper, asbestos, etc)"
Window (Type, pattern, material)	Double hung, 6/1, vinyl
Porch	1 Story front
Porch 2	
Porch Enclosure	
Back Porch (if visible)	
Carport and/or Garage Form	
Carport/Garage Status	
Carport/Garage Size	
Carport/Garage Enclosure	
Outbuildings	
Outbuilding Records (type, use,	
exterior material)	
Setting/Grounds Notes	
Additional Notes	Older building covered with vinyl

Resource Category	Building
Resource Number	94
Property Number	92
Photo 1	<image/>
Photo 2	
Photo 3	
Photo 4	
Property Name	
Address	1122 Springfield Street
Use (original, subsequent, current)	Residential
Date of Construction	1967
Building Type	Houses
House Type	Single-family House

Single-Family House Type	1 TO 1.5 STORY Ranch House (alphabet, architect designed,
	bungalow ranch, compact, courtyard, linear, rambling)
If Ranch House (select type)	Bungalow ranch
Architectural Style	No Academic Style
Number of Stories	1
Roof Type	Нір
Roof Material	Asphalt (composition) shingle
Chimney (number of)	0
Chimney Material	
Construction System	Concrete
Foundation Type	Slab
Foundation Material	Concrete Block
Exterior Material	Concrete
Window (Type, pattern, material)	Double hung 6/6 vinyl
Porch	1 Story front
Porch 2	
Porch Enclosure	
Back Porch (if visible)	
Carport and/or Garage Form	Attached
Carport/Garage Status	Non-Historic
Carport/Garage Size	1-car
Carport/Garage Enclosure	
Outbuildings	
Outbuilding Records (type, use,	
exterior material)	
Setting/Grounds Notes	
Additional Notes	Free Streetanding car port

Resource Category	Building
Resource Number	95
Property Number	93
Photo 1	<image/>
Photo 2	<image/>

Photo 3	
Photo 4	
Property Name	
Address	1124 Springfield Street
Use (original, subsequent, current)	Residential
Date of Construction	1930
Building Type	Houses
House Type	Single-family House
Single-Family House Type	1 TO 1.5 STORY Bungalow (cross gable, front gable, side gable,
If Densh House (select type)	or hip)
If Ranch House (select type) Architectural Style	No Acadomic Style
Number of Stories	No Academic Style
	Cable (areas front multier side)
Roof Type Roof Material	Gable (cross, front, multi or side)
Chimney (number of)	Asphalt (composition) shingle 0
Chimney Material	
Construction System	Wood
Foundation Type	Continuous
Foundation Material	Concrete Block
Exterior Material	Wood
Window (Type, pattern, material)	Double hung Streeteel 2/2
Porch	1 Story front
Porch 2	
Porch Enclosure	Infilled with walls
Back Porch (if visible)	
Carport and/or Garage Form	
Carport/Garage Status	
Carport/Garage Size	
Carport/Garage Enclosure	
Carport/Garage Enclosure	

Outbuildings	
Outbuilding Records (type, use,	
exterior material)	
Setting/Grounds Notes	
Additional Notes	Lower half porch enclosed with concrete block

Resource Category	Building
Resource Number	96
Property Number	94
Photo 1	

Photo 2	
Photo 3	
Photo 4	
Property Name	
Address	996 Stiles Avenue
Use (original, subsequent, current)	Residential
Date of Construction	1910
Building Type	Houses
House Type	Single-family House
Single-Family House Type	1 TO 1.5 STORY Shotgun
If Ranch House (select type)	
Architectural Style	No Academic Style
Number of Stories	
Roof Type	Gable (cross, front, multi or side)
Roof Material	Asphalt (composition) shingle
Chimney (number of) Chimney Material	0
Construction System	Unknown
Foundation Type	Continuous
Foundation Material	Brick
Exterior Material	Brick
Window (Type, pattern, material)	6:6 vinyl
Porch	1 Story front
Porch 2	
Porch Enclosure	
Back Porch (if visible)	
Carport and/or Garage Form	
Carport/Garage Status	
Carport/Garage Size	
Carport/Garage Enclosure	

Outbuildings	
Outbuilding Records (type, use,	
exterior material)	
Setting/Grounds Notes	
Additional Notes	

Resource Category	Building
Resource Number	97
Property Number	94
Photo 1	

Photo 2	
Photo 3	
Photo 4	
Property Name	
Address	996 and 1/2 Stiles Avenue
Use (original, subsequent, current)	Residential
Date of Construction	1920
Building Type	Houses
House Type	Single-family House
Single-Family House Type	1 TO 1.5 STORY Shotgun
If Ranch House (select type)	
Architectural Style	No Academic Style
Number of Stories	
Roof Type	Gable (cross, front, multi or side)
Roof Material	Steel/Steel alloy (tin)
Chimney (number of) Chimney Material	0
Construction System	Wood
Foundation Type	Continuous
Foundation Material	Brick
Exterior Material	Wood
Window (Type, pattern, material)	1:1 double hung aluminum
Porch	1 Story front
Porch 2	
Porch Enclosure	
Back Porch (if visible)	
Carport and/or Garage Form	
Carport/Garage Status	
Carport/Garage Size	
Carport/Garage Enclosure	

Outbuildings	
Outbuilding Records (type, use,	
exterior material)	
Setting/Grounds Notes	
Additional Notes	

Resource Category	Building
Resource Number	98
Property Number	95
Photo 1	
Photo 2	<image/>
Photo 3	
Photo 4	
Property Name	
Address	1320 W Gwinnett Street
Use (original, subsequent, current)	Residential
Date of Construction	1952
Building Type	Houses
House Type	Single-family House

Single-Family House Type	1 TO 1.5 STORY Bungalow (cross gable, front gable, side gable,
	or hip)
If Ranch House (select type)	
Architectural Style	No Academic Style
Number of Stories	1
Roof Type	Gable (cross, front, multi or side)
Roof Material	Asphalt (composition) shingle
Chimney (number of)	1
Chimney Material	Stuccoed masonry
Construction System	Concrete
Foundation Type	Slab
Foundation Material	Unknown/obscured
Exterior Material	Stucco
Window (Type, pattern, material)	6:6 aluminum and picture window
Porch	
Porch 2	
Porch Enclosure	
Back Porch (if visible)	
Carport and/or Garage Form	Integral
Carport/Garage Status	Historic
Carport/Garage Size	1-car
Carport/Garage Enclosure	
Outbuildings	Historic outbuildings observed
Outbuilding Records (type, use,	Residential unit in back
exterior material)	
Setting/Grounds Notes	
Additional Notes	Shed on property too

Resource Category	Building
Resource Number	99
Property Number	96
Photo 1	
Photo 2	

Photo 3	<image/>
Photo 4	
Property Name	
Address	1326 W Gwinnett Street
Use (original, subsequent, current)	Residential
Date of Construction	1930
Building Type	Houses
House Type	Single-family House
Single-Family House Type	1 TO 1.5 STORY American Small House
If Ranch House (select type)	
Architectural Style	No Academic Style
Number of Stories	1
Roof Type	Hip
Roof Material	Asphalt (composition) shingle
Chimney (number of)	
Chimney Material Construction System	Brick Masonry
Foundation Type	Continuous
Foundation Material	Brick
Exterior Material	Brick
Window (Type, pattern, material)	2/2 aluminum
Porch	1 Story front
Porch 2	
Porch Enclosure	Infilled with walls
Back Porch (if visible)	Enclosed with walls
Carport and/or Garage Form	
Carport/Garage Status	
Carport/Garage Size	
Carport/Garage Enclosure	
Outbuildings	Non-historic outbuilding observed

Outbuilding Records (type, use,	
exterior material)	
Setting/Grounds Notes	
Additional Notes	

Resource Category	Building
Resource Number	100
Property Number	97
Photo 1	
Photo 2	<image/>

Photo 3	
Photo 4	
Property Name	Gospel of Light Deliverence Center
Address	1402 W Gwinnett Street
Use (original, subsequent, current)	Mixed use Corner Store, now church
Date of Construction	1920
Building Type	Churches/ Places of Worship
House Type	
Single-Family House Type	
If Ranch House (select type)	
Architectural Style	Commercial Plain (early 20th Century)
Number of Stories	2
Roof Type	Hip
Roof Material	Asphalt (composition) shingle
Chimney (number of)	0
Chimney Material	Massan
Construction System	Masonry
Foundation Type Foundation Material	Slab Concrete poured
Exterior Material	Concrete poured Brick, "Synthetics (vinyl, tarpaper, asbestos, etc)"
Window (Type, pattern, material)	1:1 vinyl
Porch	1 Story front
Porch 2	
Porch Enclosure	
Back Porch (if visible)	
Carport and/or Garage Form	
Carport/Garage Status	
Carport/Garage Size	
Carport/Garage Enclosure	
Outbuildings	

Outbuilding Records (type, use,	
exterior material)	
Setting/Grounds Notes	
Additional Notes	

Resource Category	Building
Resource Number	101
Property Number	98
Photo 1	
Photo 2	<image/>
Photo 3	
Photo 4	
Property Name	
Address	1406 W Gwinnett Street
Use (original, subsequent, current)	Residential duplex
Date of Construction	1920
Building Type	
Bullaina i vde	Houses

Single-Family House Type	1 TO 1.5 STORY Central Hallway Cottage
If Ranch House (select type)	
Architectural Style	No Academic Style
Number of Stories	1
Roof Type	Gable (cross, front, multi or side)
Roof Material	Steel/Steel alloy (tin)
Chimney (number of)	0
Chimney Material	
Construction System	Wood
Foundation Type	Pier/Post (no infill)
Foundation Material	Concrete Block
Exterior Material	"Synthetics (vinyl, tarpaper, asbestos, etc)"
Window (Type, pattern, material)	4:4 aluminum
Porch	1 Story front
Porch 2	
Porch Enclosure	
Back Porch (if visible)	
Carport and/or Garage Form	
Carport/Garage Status	
Carport/Garage Size	
Carport/Garage Enclosure	
Outbuildings	
Outbuilding Records (type, use,	
exterior material)	
Setting/Grounds Notes	
Additional Notes	

Resource Category	Building
Resource Number	102
Property Number	99
Photo 1	
Photo 2	<image/>

Photo 3	
Photo 4	
Property Name	
Address	125 Pitt Street
Use (original, subsequent, current)	Residential
Date of Construction	1958
Building Type	Houses
House Type	Single-family House
Single-Family House Type	1 TO 1.5 STORY Ranch House (alphabet, architect designed,
	bungalow ranch, compact, courtyard, linear, rambling)
If Ranch House (select type)	Bungalow ranch
Architectural Style	Plain-Style (Ranch & split-level)
Number of Stories	
Roof Type	Hip
Roof Material	Asphalt (composition) shingle
Chimney (number of) Chimney Material	0
Construction System	Masonry
Foundation Type	Continuous
Foundation Material	Concrete Block
Exterior Material	Concrete
Window (Type, pattern, material)	2/2 aluminum
Porch	1 Story front
Porch 2	
Porch Enclosure	
Back Porch (if visible)	Yes
Carport and/or Garage Form	
Carport/Garage Status	
Carport/Garage Size	
Carport/Garage Enclosure	

Outbuildings	
Outbuilding Records (type, use,	
exterior material)	
Setting/Grounds Notes	
Additional Notes	

Resource Category	Building
Resource Number	103
Property Number	98
Photo 1	<image/>
Photo 2	
Photo 3	
Photo 4	
Property Name	
Address	1408 W Gwinnett Street
Use (original, subsequent, current)	
Use (original, subsequent, current) Date of Construction	Automotive garage, vacant
Use (original, subsequent, current) Date of Construction Building Type	

Single-Family House Type	
If Ranch House (select type)	
Architectural Style	Commercial Plain (early 20th Century)
Number of Stories	1
Roof Type	Gable (cross, front, multi or side)
Roof Material	
Chimney (number of)	0
Chimney Material	
Construction System	Concrete
Foundation Type	Slab
Foundation Material	Unknown/obscured
Exterior Material	Concrete
Window (Type, pattern, material)	Fixed
Porch	
Porch 2	
Porch Enclosure	
Back Porch (if visible)	
Carport and/or Garage Form	
Carport/Garage Status	
Carport/Garage Size	
Carport/Garage Enclosure	
Outbuildings	
Outbuilding Records (type, use,	
exterior material)	
Setting/Grounds Notes	
Additional Notes	Great murals on the front

Resource Category	Building
Resource Number	104
Property Number	100
Photo 1	
Photo 2	
Photo 3	
Photo 4	
Property Name	
Address	1410 W Gwinnett Street
Use (original, subsequent, current)	Commercial
Date of Construction	1947
Building Type	Commercial Buildings (retail & office)
House Type	

Single-Family House Type	
If Ranch House (select type)	
Architectural Style	Commercial Plain (early 20th Century)
Number of Stories	1
Roof Type	Flat
Roof Material	Clay (terra cotta) tile
Chimney (number of)	0
Chimney Material	
Construction System	Concrete
Foundation Type	Slab
Foundation Material	Concrete poured
Exterior Material	Concrete
Window (Type, pattern, material)	1:1 screens
Porch	
Porch 2	
Porch Enclosure	
Back Porch (if visible)	
Carport and/or Garage Form	
Carport/Garage Status	
Carport/Garage Size	
Carport/Garage Enclosure	
Outbuildings	
Outbuilding Records (type, use,	
exterior material)	
Setting/Grounds Notes	
Additional Notes	

Resource Category	Building
Resource Number	105
Property Number	101
Photo 1	
Photo 2	<image/>
Photo 3	
Photo 4	
Property Name	
Address	1418 W Gwinnett Street
Use (original, subsequent, current)	Residential now vacant
Date of Construction	1920
Building Type	Houses
House Type	Single-family House

Single-Family House Type	1 TO 1.5 STORY Central Hallway Cottage
If Ranch House (select type)	
Architectural Style	No Academic Style
Number of Stories	1
Roof Type	Gable (cross, front, multi or side)
Roof Material	Asphalt (composition) shingle
Chimney (number of)	1
Chimney Material	Stuccoed masonry
Construction System	Wood
Foundation Type	Pier/Post (no infill)
Foundation Material	Brick
Exterior Material	"Synthetics (vinyl, tarpaper, asbestos, etc)"
Window (Type, pattern, material)	Boarded
Porch	1 Story front
Porch 2	
Porch Enclosure	
Back Porch (if visible)	
Carport and/or Garage Form	
Carport/Garage Status	
Carport/Garage Size	
Carport/Garage Enclosure	
Outbuildings	
Outbuilding Records (type, use,	
exterior material)	
Setting/Grounds Notes	Faces Gwinnett Street, set back from street
Additional Notes	

Resource Category	Building
Resource Number	106
Property Number	102
Photo 1	
Photo 2	

Photo 3	<image/>
Photo 4	
Property Name	
Address	1308 W Gwinnett Street
Use (original, subsequent, current)	Residential
Date of Construction	1945
Building Type	Houses
House Type	Single-family House
Single-Family House Type	1 TO 1.5 STORY Bungalow (cross gable, front gable, side gable, or hip)
If Ranch House (select type)	
Architectural Style	No Academic Style
Number of Stories	1
Roof Type	Нір
Roof Material	Asphalt (composition) shingle
Chimney (number of)	0
Chimney Material	
Construction System	Concrete
Foundation Type	Slab
Foundation Material	Concrete Block
Exterior Material	Concrete
Window (Type, pattern, material)	Not visible
Porch Porch 2	
Porch Enclosure	
Back Porch (if visible)	
Carport and/or Garage Form	
Carport/Garage Status	
Carport/Garage Size	
Carport/Garage Enclosure	
Carport/Garage Enclosure	

Outbuildings	
Outbuilding Records (type, use,	
exterior material)	
Setting/Grounds Notes	
Additional Notes	Abandoned

Resource Category	Building
Resource Number	107
Property Number	103
Photo 1	
Photo 2	
Photo 3	
Photo 4	
Property Name	
Address	1416 W Gwinnett Street
Use (original, subsequent, current)	Commercial
Date of Construction	1940
Building Type	Commercial Buildings (retail & office)
House Type	

Single-Family House Type	
If Ranch House (select type)	
Architectural Style	No Academic Style
Number of Stories	2
Roof Type	Flat
Roof Material	Unknown
Chimney (number of)	0
Chimney Material	
Construction System	Masonry
Foundation Type	Slab
Foundation Material	Concrete Block
Exterior Material	Concrete
Window (Type, pattern, material)	Double hung vinyl 1/1, wood picture
Porch	
Porch 2	
Porch Enclosure	
Back Porch (if visible)	
Carport and/or Garage Form	
Carport/Garage Status	
Carport/Garage Size	
Carport/Garage Enclosure	
Outbuildings	
Outbuilding Records (type, use,	
exterior material)	
Setting/Grounds Notes	
Additional Notes	2 entrances

Resource Category	Building
Resource Number	108
Property Number	104
Photo 1	
Photo 2	
Photo 3	
Photo 4	
Property Name	
Address	1414 W Gwinnett Street
Use (original, subsequent, current)	Residential
Date of Construction	1957
Building Type	Houses
House Type	Single-family House

Single-Family House Type	1 TO 1.5 STORY American Small House
If Ranch House (select type)	
Architectural Style	No Academic Style
Number of Stories	1
Roof Type	Gable (cross, front, multi or side)
Roof Material	Asphalt (composition) shingle
Chimney (number of)	1
Chimney Material	Concrete block
Construction System	Masonry
Foundation Type	Slab
Foundation Material	Concrete Block
Exterior Material	Concrete
Window (Type, pattern, material)	Double hung 2/2 steel
Porch	1 Story front
Porch 2	
Porch Enclosure	
Back Porch (if visible)	
Carport and/or Garage Form	
Carport/Garage Status	
Carport/Garage Size	
Carport/Garage Enclosure	
Outbuildings	
Outbuilding Records (type, use,	
exterior material)	
Setting/Grounds Notes	
Additional Notes	

Resource Category	Building
Resource Number	109
Property Number	105
Photo 1	
Photo 2	

Photo 3	<image/>
Photo 4	
Property Name	Legacy
Address	1412 W Gwinnett Street
Use (original, subsequent, current)	Church
Date of Construction	1940
Building Type	Churches/ Places of Worship
House Type	
Single-Family House Type	
If Ranch House (select type)	
Architectural Style	No Academic Style
Number of Stories	1
Roof Type	Gable (cross, front, multi or side)
Roof Material	Asphalt (composition) shingle
Chimney (number of)	0
Chimney Material	
Construction System	Masonry
Foundation Type	Continuous
Foundation Material	Concrete Block
Exterior Material	
Window (Type, pattern, material)	Double hung 1/1 and 6/6 wood
Porch Porch 2	1 Story front
Porch 2 Porch Enclosure	
Back Porch (if visible)	
Carport and/or Garage Form	
Carport/Garage Status	-
Carport/Garage Size	
Carport/Garage Enclosure	
Outbuildings	
vatsananys	

Outbuilding Records (type, use,	
exterior material)	
Setting/Grounds Notes	
Additional Notes	

Resource Category	Building
Resource Number	110
Property Number	106
Photo 1	
Photo 2	
Photo 3	
Photo 4	
Property Name	
Address	1510 W Gwinnett Street
Use (original, subsequent, current)	Residential
Date of Construction	1958
Building Type	Houses
House Type	Single-family House

2/18/2022

Single-Family House Type	1 TO 1.5 STORY Ranch House (alphabet, architect designed,
	bungalow ranch, compact, courtyard, linear, rambling)
If Ranch House (select type)	Compact
Architectural Style	No Academic Style
Number of Stories	1
Roof Type	Gable (cross, front, multi or side)
Roof Material	Asphalt (composition) shingle
Chimney (number of)	0
Chimney Material	
Construction System	Masonry
Foundation Type	Continuous
Foundation Material	Concrete Block
Exterior Material	Concrete
Window (Type, pattern, material)	sliders 1:1
Porch	1 Story front
Porch 2	
Porch Enclosure	Infilled with walls
Back Porch (if visible)	
Carport and/or Garage Form	
Carport/Garage Status	
Carport/Garage Size	
Carport/Garage Enclosure	
Outbuildings	
Outbuilding Records (type, use,	Shed
exterior material)	
Setting/Grounds Notes	
Additional Notes	

Resource Category	Building
Resource Number	111
Property Number	107
Photo 1	
Photo 2	
Photo 3	
Photo 4	
Property Name	Duplex
Address	1506 W Gwinnett Street
Use (original, subsequent, current)	Residential
Date of Construction	1966
Building Type	Houses
House Type	Duplex

Single-Family House Type	1 TO 1.5 STORY Ranch House (alphabet, architect designed,
	bungalow ranch, compact, courtyard, linear, rambling)
If Ranch House (select type)	Linear
Architectural Style	Plain-Style (Ranch & split-level)
Number of Stories	1
Roof Type	Нір
Roof Material	Asphalt (composition) shingle
Chimney (number of)	0
Chimney Material	
Construction System	Masonry
Foundation Type	Continuous
Foundation Material	Concrete Block
Exterior Material	Concrete
Window (Type, pattern, material)	2/2 aluminum
Porch	1 Story front
Porch 2	
Porch Enclosure	
Back Porch (if visible)	
Carport and/or Garage Form	
Carport/Garage Status	
Carport/Garage Size	
Carport/Garage Enclosure	
Outbuildings	
Outbuilding Records (type, use,	
exterior material)	
Setting/Grounds Notes	
Additional Notes	Mirror image of same duplex to the north facing Pitt Street

Resource Category	Building
Resource Number	112
Property Number	108
Photo 1	Image: mail of the second se
Photo 2	RUDSON'S DAVR CARE RUDSON'S DAVR CARE USING Signs Sign
Photo 3	
Photo 4	
Property Name	Hudsons Hair Care Center
Address	1526 W Gwinnett Street
Use (original, subsequent, current)	Commercial
Date of Construction	1958
Building Type	Commercial Buildings (retail & office)
House Type	

Single-Family House Type	
If Ranch House (select type)	
Architectural Style	Commercial Plain (early 20th Century)
Number of Stories	1
Roof Type	Flat
Roof Material	Unknown
Chimney (number of)	0
Chimney Material	
Construction System	Concrete
Foundation Type	Continuous
Foundation Material	Concrete Block
Exterior Material	Concrete
Window (Type, pattern, material)	Boarded
Porch	
Porch 2	
Porch Enclosure	
Back Porch (if visible)	
Carport and/or Garage Form	
Carport/Garage Status	
Carport/Garage Size	
Carport/Garage Enclosure	
Outbuildings	
Outbuilding Records (type, use,	
exterior material)	
Setting/Grounds Notes	Corner lot
Additional Notes	

Resource Category	Building
Resource Number	113
Property Number	109
Photo 1	
Photo 2	
Photo 3	
Photo 4	
Property Name	
Address	1524 W Gwinnett Street
Use (original, subsequent, current)	Residential
Date of Construction	1965
Building Type	Houses
House Type	Single-family House
Single-Family House Type	1 TO 1.5 STORY American Small House
If Ranch House (select type)	
Architectural Style	No Academic Style
Number of Stories	1
Roof Type	Gable (cross, front, multi or side)
Roof Material	Steel/Steel alloy (tin)
Chimney (number of)	0
Chimney Material	
Construction System	Concrete
Foundation Type	Continuous
Foundation Material	Concrete Block
Exterior Material	"Synthetics (vinyl, tarpaper, asbestos, etc)"
Window (Type, pattern, material)	1:1 vinyl
Porch	
Porch 2	
Porch Enclosure	
Back Porch (if visible)	

Carport and/or Garage Form	
Carport/Garage Status	
Carport/Garage Size	
Carport/Garage Enclosure	
Outbuildings	
Outbuilding Records (type, use, exterior material)	
Setting/Grounds Notes	
Additional Notes	

Resource Category	Building
Resource Number	114
Property Number	110
Photo 1	<image/>
Photo 2	<image/>
Photo 3	
Photo 4	
Property Name	
Address	206 Pitt Street
Use (original, subsequent, current)	Residential
Date of Construction	1961
Building Type	Houses
House Type	Single-family House

2/18/2022

Single-Family House Type	1 TO 1.5 STORY Ranch House (alphabet, architect designed,
	bungalow ranch, compact, courtyard, linear, rambling)
If Ranch House (select type)	Linear
Architectural Style	No Academic Style
Number of Stories	1
Roof Type	Gable (cross, front, multi or side)
Roof Material	Asphalt (composition) shingle
Chimney (number of)	0
Chimney Material	
Construction System	Unknown
Foundation Type	Continuous
Foundation Material	Concrete Block
Exterior Material	"Synthetics (vinyl, tarpaper, asbestos, etc)"
Window (Type, pattern, material)	1:1 vinyl
Porch	1 Story front
Porch 2	
Porch Enclosure	
Back Porch (if visible)	
Carport and/or Garage Form	
Carport/Garage Status	
Carport/Garage Size	
Carport/Garage Enclosure	
Outbuildings	
Outbuilding Records (type, use,	
exterior material)	
Setting/Grounds Notes	
Additional Notes	

Resource Category	Building 115
Resource Number	115
Property Number	109
Photo 1	
Photo 2	

Photo 3	
Photo 4	
Property Name	
Address	225 Pitt Street
Use (original, subsequent, current)	Residential
Date of Construction	1965
Building Type	Houses
House Type	Single-family House
Single-Family House Type	1 TO 1.5 STORY Ranch House (alphabet, architect designed, bungalow ranch, compact, courtyard, linear, rambling)
If Ranch House (select type)	Linear
Architectural Style	Plain-Style (Ranch & split-level)
Number of Stories	1
Roof Type	Gable (cross, front, multi or side)
Roof Material	Asphalt (composition) shingle
Chimney (number of)	0
Chimney Material	
Construction System	Masonry
Foundation Type	Continuous
Foundation Material	Concrete poured
Exterior Material	Brick
Window (Type, pattern, material)	2/2 and 6/6 aluminum
Porch	1 Story front
Porch 2 Porch Enclosure	1 Story front
Back Porch (if visible)	
Carport and/or Garage Form	None Present
Carport and/or Garage Form Carport/Garage Status	
Carport/Garage Size	
Carport/Garage Enclosure	

Outbuildings	Non-historic outbuilding observed
Outbuilding Records (type, use,	
exterior material)	
Setting/Grounds Notes	Detached carport, non-historic
Additional Notes	Possibly a duplex

Resource Category	Building
Resource Number	116
Property Number	111
Photo 1	
Photo 2	

Photo 3	<image/>
Photo 4	
Property Name	
Address	204 Pitt Street
Use (original, subsequent, current)	Residential
Date of Construction	1961
Building Type	Houses
House Type	Single-family House
Single-Family House Type	1 TO 1.5 STORY Bungalow (cross gable, front gable, side gable, or hip)
If Ranch House (select type)	
Architectural Style	No Academic Style
Number of Stories	1
Roof Type	Gable (cross, front, multi or side)
Roof Material	Asphalt (composition) shingle
Chimney (number of)	0
Chimney Material	
Construction System	Concrete
Foundation Type Foundation Material	Pier/Post (no infill) Concrete Block
Exterior Material	
Window (Type, pattern, material)	"Synthetics (vinyl, tarpaper, asbestos, etc)" 1:1 vinyl
Porch	1 Story front
Porch 2	
Porch Enclosure	
Back Porch (if visible)	
Carport and/or Garage Form	
Carport/Garage Status	
Carport/Garage Size	
Carport/Garage Enclosure	

Outbuildings	
Outbuilding Records (type, use,	
exterior material)	
Setting/Grounds Notes	
Additional Notes	

Resource Category	Building
Resource Number	117
Property Number	107
Photo 1	
Photo 2	
Photo 3	
Photo 4	
Property Name	
Address	201-203 Pitt Street
Use (original, subsequent, current)	Residential
Date of Construction	1966
Building Type	Houses
House Type	Duplex

Single-Family House Type	1 TO 1.5 STORY Ranch House (alphabet, architect designed,
	bungalow ranch, compact, courtyard, linear, rambling)
If Ranch House (select type)	Linear
Architectural Style	Plain-Style (Ranch & split-level)
Number of Stories	1
Roof Type	Нір
Roof Material	Asphalt (composition) shingle
Chimney (number of)	0
Chimney Material	
Construction System	Masonry
Foundation Type	Continuous
Foundation Material	Concrete Block
Exterior Material	Concrete
Window (Type, pattern, material)	2/2 aluminum
Porch	1 Story front
Porch 2	
Porch Enclosure	
Back Porch (if visible)	
Carport and/or Garage Form	
Carport/Garage Status	
Carport/Garage Size	
Carport/Garage Enclosure	
Outbuildings	
Outbuilding Records (type, use,	
exterior material)	
Setting/Grounds Notes	
Additional Notes	Mirror image of duplex to south facing Gwinnett. Breeze block duplex dividing wall

Resource Category	Building
Resource Number	118
Property Number	112
Photo 1	
Photo 2	<image/>

Photo 3	<text></text>
Photo 4	
Property Name	Flipper Chapel AME Church
Address	124 Pitt Street
Use (original, subsequent, current)	Church
Date of Construction	1975
Building Type	Churches/ Places of Worship
House Type	
Single-Family House Type	
If Ranch House (select type)	
Architectural Style	No Academic Style
Number of Stories	1
Roof Type	Gable (cross, front, multi or side)
Roof Material	Asphalt (composition) shingle
Chimney (number of)	0
Chimney Material	

Construction System	Masonry
Foundation Type	Continuous
Foundation Material	Concrete Block
Exterior Material	Stucco
Window (Type, pattern, material)	stained glass, fixed
Porch	1 Story front
Porch 2	
Porch Enclosure	
Back Porch (if visible)	
Carport and/or Garage Form	
Carport/Garage Status	
Carport/Garage Size	
Carport/Garage Enclosure	
Outbuildings	
Outbuilding Records (type, use,	
exterior material)	
Setting/Grounds Notes	
Additional Notes	Organized 1926

Resource Category	Building
Resource Number	119
Property Number	113
Photo 1	<image/>
Photo 2	<image/>
Photo 3	
Photo 4	
Property Name	
Address	115 Pitt Street
Use (original, subsequent, current)	Residential
Date of Construction	1930
Building Type	Houses

Single-Family House Type	1 TO 1.5 STORY Bungalow (cross gable, front gable, side gable,
	or hip)
If Ranch House (select type)	
Architectural Style	Craftsman
Number of Stories	1
Roof Type	Gable (cross, front, multi or side)
Roof Material	Asphalt (composition) shingle
Chimney (number of)	1
Chimney Material	Brick
Construction System	Wood
Foundation Type	Pier/Post (no infill)
Foundation Material	Brick
Exterior Material	"Synthetics (vinyl, tarpaper, asbestos, etc)"
Window (Type, pattern, material)	1-Jan
Porch	1 Story front
Porch 2	
Porch Enclosure	
Back Porch (if visible)	
Carport and/or Garage Form	
Carport/Garage Status	
Carport/Garage Size	
Carport/Garage Enclosure	
Outbuildings	
Outbuilding Records (type, use,	
exterior material)	
Setting/Grounds Notes	
Additional Notes	

Resource Category	Building
Resource Number	120
Property Number	114
Photo 1	<image/>
Photo 2	<image/>
Photo 3	
Photo 4	
Property Name	
Address	120 Pitt Street
Use (original, subsequent, current)	Residential
Date of Construction	1961
Building Type	Houses
House Type	Single-family House

Single-Family House Type	1 TO 1.5 STORY Ranch House (alphabet, architect designed,
	bungalow ranch, compact, courtyard, linear, rambling)
If Ranch House (select type)	Bungalow ranch
Architectural Style	No Academic Style
Number of Stories	1
Roof Type	Gable (cross, front, multi or side)
Roof Material	Asphalt (composition) shingle
Chimney (number of)	0
Chimney Material	
Construction System	Masonry
Foundation Type	Continuous
Foundation Material	Concrete Block
Exterior Material	Brick, Concrete
Window (Type, pattern, material)	1:1 aluminum picture window
Porch	1 Story front
Porch 2	
Porch Enclosure	
Back Porch (if visible)	
Carport and/or Garage Form	
Carport/Garage Status	
Carport/Garage Size	
Carport/Garage Enclosure	
Outbuildings	
Outbuilding Records (type, use,	
exterior material)	
Setting/Grounds Notes	
Additional Notes	

Resource Category	Building
Resource Number	121
Property Number	115
Photo 1	<image/>
Photo 2	<image/>
Photo 3	
Photo 4	
Property Name	
Address	114 Pitt Street
Use (original, subsequent, current)	Residential
Date of Construction	1961
Building Type	Houses
House Type	Single-family House

or hip)If Ranch House (select type)Architectural StyleNo Academic StyleNumber of Stories1Roof TypeGable (cross, front, multi or side)Roof MaterialAsphalt (composition) shingleChinney (number of)0Chinney MaterialContrucusFoundation TypeContinuousFoundation MaterialConcrete BlockExterior MaterialConcreteWindow (Type, pattern, material)Wood, picture windowPorch 2PorchPorch 52Story frontBack Porch (if visible)Story frontCarport/Garage StatusCarport/Garage StatusCarport/Garage SizeCallOutbuilding Records (type, use, exterior material)Gendation store sto	Single-Family House Type	1 TO 1.5 STORY Bungalow (cross gable, front gable, side gable,
Architectural StyleNo Academic StyleNumber of Stories1Roof TypeGable (cross, front, multi or side)Roof MaterialAsphalt (composition) shingleChimney (number of)0Chimney MaterialConstruction SystemConstruction SystemMasonryFoundation TypeContinuousFoundation MaterialConcrete BlockExterior MaterialConcreteWindow (Type, pattern, material)Wood, picture windowPorch 2PorchPorch 5Exterjor formBack Porch (if visible)Carport/Garage FormCarport/Garage StatusCarport/Garage SizeCarport/Garage EnclosureOutbuildingsOutbuilding Records (type, use,Exterior style		or hip)
Number of Stories1Roof TypeGable (cross, front, multi or side)Roof MaterialAsphalt (composition) shingleChimney (number of)0Chimney Material0Construction SystemMasonryFoundation TypeContinuousFoundation MaterialConcrete BlockExterior MaterialConcreteWindow (Type, pattern, material)Wood, picture windowPorch1 Story frontPorch EnclosureEach Porch (if visible)Garport/Garage FormCarport/Garage SizeCarport/Garage EnclosureOutbuildingsOutbuilding Records (type, use,	If Ranch House (select type)	
Roof TypeGable (cross, front, multi or side)Roof MaterialAsphalt (composition) shingleChimney (number of)0Chimney Material0Construction SystemMasonryFoundation TypeContinuousFoundation MaterialConcrete BlockExterior MaterialConcreteWindow (Type, pattern, material)Wood, picture windowPorch1 Story frontPorch 2Porch 1Porch 5Carport and/or Garage FormCarport/Garage StatusCarport/Garage SizeCarport/Garage EnclosureOutbuildingsOutbuilding Records (type, use,East Porce Port Porce (type, use, Porte Porce)	Architectural Style	No Academic Style
Roof MaterialAsphalt (composition) shingleChimney (number of)0Chimney Material0Construction SystemMasonryFoundation TypeContinuousFoundation MaterialConcrete BlockExterior MaterialConcreteWindow (Type, pattern, material)Wood, picture windowPorch1 Story frontPorch 2Porch 1Porch EnclosureEack Porch (if visible)Garport and/or Garage FormCarport/Garage StatusCarport/Garage SizeCarport/Garage EnclosureOutbuildingsOutbuilding Records (type, use,	Number of Stories	1
Chimney (number of)0Chimney Material0Construction SystemMasonryFoundation TypeContinuousFoundation MaterialConcrete BlockExterior MaterialConcreteWindow (Type, pattern, material)Wood, picture windowPorch1 Story frontPorch 2Porch 1Porch EnclosureBack Porch (if visible)Carport and/or Garage FormCarport/Garage StatusCarport/Garage SizeCarport/Garage EnclosureOutbuildingsOutbuilding Records (type, use,	Roof Type	Gable (cross, front, multi or side)
Chimney MaterialMasonryConstruction SystemMasonryFoundation TypeContinuousFoundation MaterialConcrete BlockExterior MaterialConcreteWindow (Type, pattern, material)Wood, picture windowPorch1 Story frontPorch 2Porch EnclosureBack Porch (if visible)Carport and/or Garage FormCarport/Garage StatusCarport/Garage SizeCarport/Garage EnclosureOutbuildingsOutbuilding Records (type, use,	Roof Material	Asphalt (composition) shingle
Construction SystemMasonryFoundation TypeContinuousFoundation MaterialConcrete BlockExterior MaterialConcreteWindow (Type, pattern, material)Wood, picture windowPorch1 Story frontPorch 2Porch EnclosureBack Porch (if visible)Carport and/or Garage FormCarport/Garage StatusCarport/Garage SizeCarport/Garage EnclosureOutbuildingsOutbuilding Records (type, use,Masonry	Chimney (number of)	0
Foundation TypeContinuousFoundation MaterialConcrete BlockExterior MaterialConcreteWindow (Type, pattern, material)Wood, picture windowPorch1 Story frontPorch 2Porch EnclosureBack Porch (if visible)Carport and/or Garage FormCarport/Garage StatusCarport/Garage SizeCarport/Garage EnclosureOutbuildingsOutbuilding Records (type, use,Content of type, use,		
Foundation MaterialConcrete BlockExterior MaterialConcreteWindow (Type, pattern, material)Wood, picture windowPorch1 Story frontPorch 2Porch EnclosureBack Porch (if visible)Carport and/or Garage FormCarport/Garage StatusCarport/Garage SizeCarport/Garage EnclosureOutbuildingsOutbuilding Records (type, use,Enclosure	Construction System	Masonry
Exterior MaterialConcreteWindow (Type, pattern, material)Wood, picture windowPorch1 Story frontPorch 2Porch EnclosureBack Porch (if visible)Carport and/or Garage FormCarport/Garage StatusCarport/Garage SizeCarport/Garage SizeCarport/Garage EnclosureOutbuildingsOutbuilding Records (type, use,	Foundation Type	Continuous
Window (Type, pattern, material)Wood, picture windowPorch1 Story frontPorch 2Porch EnclosureBack Porch (if visible)Carport and/or Garage FormCarport/Garage StatusCarport/Garage StatusCarport/Garage SizeCarport/Garage SizeOutbuildingsOutbuilding Records (type, use,	Foundation Material	Concrete Block
Porch1 Story frontPorch 21Porch Enclosure1Back Porch (if visible)1Carport and/or Garage Form1Carport/Garage Status1Carport/Garage Status1Carport/Garage Size1Carport/Garage Enclosure1Outbuildings1Outbuilding Records (type, use,1	Exterior Material	Concrete
Porch 2 Porch Enclosure Back Porch (if visible) Carport and/or Garage Form Carport/Garage Status Carport/Garage Size Carport/Garage Enclosure Outbuildings Outbuilding Records (type, use,	Window (Type, pattern, material)	
Porch Enclosure Back Porch (if visible) Carport and/or Garage Form Carport/Garage Status Carport/Garage Size Carport/Garage Enclosure Outbuildings Outbuilding Records (type, use,	Porch	1 Story front
Back Porch (if visible) Carport and/or Garage Form Carport/Garage Status Carport/Garage Size Carport/Garage Size Carport/Garage Enclosure Outbuildings Outbuilding Records (type, use,	Porch 2	
Carport and/or Garage Form Carport/Garage Status Carport/Garage Size Carport/Garage Enclosure Outbuildings Outbuilding Records (type, use,	Porch Enclosure	
Carport/Garage Status Carport/Garage Size Carport/Garage Enclosure Outbuildings Outbuilding Records (type, use,	Back Porch (if visible)	
Carport/Garage Size Carport/Garage Enclosure Outbuildings Outbuilding Records (type, use,	Carport and/or Garage Form	
Carport/Garage Enclosure Outbuildings Outbuilding Records (type, use,		
Outbuildings Outbuilding Records (type, use,	Carport/Garage Size	
Outbuilding Records (type, use,		
exterior material)		
	· · · · · · · · · · · · · · · · · · ·	
Setting/Grounds Notes		
Additional Notes	Additional Notes	

Resource Category	Building
Resource Number	122
Property Number	116
Photo 1	
Photo 2	<image/>
Photo 3	
Photo 4	
Property Name	
Address	113 Pitt Street
Use (original, subsequent, current)	Residential
Date of Construction	1925
Building Type	Houses
House Type	Single-family House

Single-Family House Type	1 TO 1.5 STORY Bungalow (cross gable, front gable, side gable,
	or hip)
If Ranch House (select type)	
Architectural Style	No Academic Style
Number of Stories	1
Roof Type	Gable (cross, front, multi or side)
Roof Material	Asphalt (composition) shingle
Chimney (number of)	2
Chimney Material	Brick
Construction System	Wood
Foundation Type	Pier/Post (no infill)
Foundation Material	Brick
Exterior Material	"Synthetics (vinyl, tarpaper, asbestos, etc)"
Window (Type, pattern, material)	2/2 wood and 2/2 aluminum
Porch	1 Story front
Porch 2	
Porch Enclosure	
Back Porch (if visible)	
Carport and/or Garage Form	
Carport/Garage Status	
Carport/Garage Size	
Carport/Garage Enclosure	
Outbuildings	
Outbuilding Records (type, use,	
exterior material)	
Setting/Grounds Notes	
Additional Notes	

Resource Category	Building
Resource Number	123
Property Number	117
Photo 1	<image/>
Photo 2	<image/>
Photo 3	
Photo 4	
Property Name	
Address	112 Pitt Street
Use (original, subsequent, current)	Residential
Date of Construction	1960
Building Type	Houses
House Type	Single-family House

Single-Family House Type	1 TO 1.5 STORY Ranch House (alphabet, architect designed,
	bungalow ranch, compact, courtyard, linear, rambling)
If Ranch House (select type)	Bungalow ranch
Architectural Style	No Academic Style
Number of Stories	1
Roof Type	Нір
Roof Material	Steel/Steel alloy (tin)
Chimney (number of)	0
Chimney Material	
Construction System	Concrete
Foundation Type	Continuous
Foundation Material	Brick
Exterior Material	Brick, Concrete
Window (Type, pattern, material)	Aluminum
Porch	1 Story front
Porch 2	
Porch Enclosure	
Back Porch (if visible)	
Carport and/or Garage Form	
Carport/Garage Status	
Carport/Garage Size	
Carport/Garage Enclosure	
Outbuildings	
Outbuilding Records (type, use,	
exterior material)	
Setting/Grounds Notes	
Additional Notes	

Resource Category	Building
Resource Number	124
Property Number	118
Photo 1	<image/>
Photo 2	<image/>
Photo 3	
Photo 4	
Property Name	
Address	104 Pitt Street
Use (original, subsequent, current)	Residential
Date of Construction	1967
Building Type	Houses
House Type	Single-family House

Single-Family House Type	1 TO 1.5 STORY Ranch House (alphabet, architect designed,
	bungalow ranch, compact, courtyard, linear, rambling)
If Ranch House (select type)	Bungalow ranch
Architectural Style	No Academic Style
Number of Stories	1
Roof Type	Нір
Roof Material	Asphalt (composition) shingle
Chimney (number of)	0
Chimney Material	
Construction System	Masonry
Foundation Type	Continuous
Foundation Material	Brick
Exterior Material	Brick
Window (Type, pattern, material)	2:2 aluminum picture window
Porch	1 Story front
Porch 2	
Porch Enclosure	
Back Porch (if visible)	
Carport and/or Garage Form	
Carport/Garage Status	
Carport/Garage Size	
Carport/Garage Enclosure	
Outbuildings	
Outbuilding Records (type, use,	
exterior material)	
Setting/Grounds Notes	
Additional Notes	

Resource Category	Building 125
Resource Number	125
Property Number	119
Photo 1	
Photo 2	



Photo 4	
Property Name	
Address	105 Pitt Street Residential
Use (original, subsequent, current) Date of Construction	1920
	Houses
Building Type	
House Type	Single-family House
Single-Family House Type	1 TO 1.5 STORY Bungalow (cross gable, front gable, side gable, or hip)
If Ranch House (select type)	
Architectural Style	No Academic Style
Number of Stories	1
Roof Type	Нір
Roof Material	Asphalt (composition) shingle
Chimney (number of)	0
Chimney Material	

Construction System	Wood
Foundation Type	Pier/Post (no infill)
Foundation Material	Concrete Block
Exterior Material	Wood
Window (Type, pattern, material)	1/1 wood
Porch	1 Story front
Porch 2	
Porch Enclosure	Infilled with walls
Back Porch (if visible)	Yes enclosed with walls
Carport and/or Garage Form	
Carport/Garage Status	
Carport/Garage Size	
Carport/Garage Enclosure	
Outbuildings	
Outbuilding Records (type, use, exterior material)	
•	
Setting/Grounds Notes	
Additional Notes	Half of front porch is enclosed with walls and front door used to be larger or have sidelights and transom

Resource Category	Building
Resource Number	126
Property Number	120
Photo 1	<image/>
Photo 2	<image/>
Photo 3	
Photo 4	
Property Name	
Address	1516 W Gwinnett Street
Use (original, subsequent, current)	Residential
Date of Construction	1930
Building Type	Houses
House Type	Single-family House

Single-Family House Type	1 TO 1 STORY Bungalow (cross gable, front gable, side gable,
	or hip)
If Ranch House (select type)	
Architectural Style	No Academic Style
Number of Stories	1
Roof Type	Gable (cross, front, multi or side)
Roof Material	Asphalt (composition) shingle
Chimney (number of)	0
Chimney Material	
Construction System	Wood
Foundation Type	Pier/PoStreet (with infill)
Foundation Material	Brick
Exterior Material	"Synthetics (vinyl, tarpaper, asbestos, etc)"
Window (Type, pattern, material)	Double hung 1/1 aluminum
Porch	1 Story front
Porch 2	
Porch Enclosure	
Back Porch (if visible)	
Carport and/or Garage Form	
Carport/Garage Status	
Carport/Garage Size	
Carport/Garage Enclosure	
Outbuildings	
Outbuilding Records (type, use,	
exterior material)	
Setting/Grounds Notes	
Additional Notes	

Resource Category	Building
Resource Number	127
Property Number	121
Photo 1	<image/>
Photo 2	<image/>

Photo 3	<image/>
Photo 4	
Property Name	
Address	710 Magazine Avenue
Use (original, subsequent, current)	Residential
Date of Construction	1966
Building Type	Houses
House Type	Single-family House
Single-Family House Type	1 TO 1.5 STORY Ranch House (alphabet, architect designed,
	bungalow ranch, compact, courtyard, linear, rambling)
If Ranch House (select type)	
Architectural Style	Plain-Style (Ranch & split-level)
Number of Stories	
Roof Type	Gable (cross, front, multi or side)
Roof Material	Asphalt (composition) shingle
Chimney (number of) Chimney Material	0
Construction System	Masonry
Foundation Type	Slab
Foundation Material	Concrete poured
Exterior Material	Brick
Window (Type, pattern, material)	Sliding metal 1/1
Porch	1 Story front
Porch 2	
Porch Enclosure	
Back Porch (if visible)	
Carport and/or Garage Form	Attached
Carport/Garage Status	
Carport/Garage Size	1-car
Carport/Garage Enclosure	

Outbuildings	
Outbuilding Records (type, use,	
exterior material)	
Setting/Grounds Notes	
Additional Notes	Detached car port

Building
128
122

Photo 3	
	and the matter of
	and the second sec
	A CONTRACTOR OF THE OWNER OWNER OF THE OWNER OWNE
Photo 4	
Property Name	
Address	202 Pitt Street
Use (original, subsequent, current)	Residential
Date of Construction	1940
Building Type	Houses
House Type	Single-family House
Single-Family House Type	1 TO 1.5 STORY American Small House
If Ranch House (select type)	
Architectural Style	No Academic Style
Number of Stories	1
Roof Type	Gable (cross, front, multi or side)
Roof Material	Asphalt (composition) shingle
Chimney (number of)	0
Chimney Material	
Construction System	Wood
Foundation Type	Pier/Post (no infil)
Foundation Material	Concrete Block
Exterior Material	"Synthetics (vinyl, tarpaper, asbestos, etc)"
Window (Type, pattern, material)	6/6 vinyl single hung
Porch	1 Story front
Porch 2	
Porch Enclosure	
Back Porch (if visible)	
Carport and/or Garage Form	
Carport/Garage Status	
Carport/Garage Size	
Carport/Garage Enclosure	
Outbuildings	

Outbuilding Records (type, use, exterior material)	
Setting/Grounds Notes	
Additional Notes	Tax assessor says 1940- appears to be much newer

Resource Category	Building
Resource Number	129
Property Number	123
Photo 1	
Photo 2	<image/>
Photo 3	
Photo 4	
Property Name	
Address	122 Pitt Street
Use (original, subsequent, current)	Residential
Date of Construction	1961
Building Type	
	Houses

Circula Familia Ilanca Tara	
Single-Family House Type	1 TO 1.5 STORY American Small House
If Ranch House (select type)	
Architectural Style	No Academic Style
Number of Stories	1
Roof Type	Gable (cross, front, multi or side)
Roof Material	Asphalt (composition) shingle
Chimney (number of)	0
Chimney Material	
Construction System	Masonry
Foundation Type	Continuous
Foundation Material	Concrete Block
Exterior Material	Concrete
Window (Type, pattern, material)	Double hung 2/2 aluminum
Porch	1 Story front
Porch 2	
Porch Enclosure	
Back Porch (if visible)	
Carport and/or Garage Form	
Carport/Garage Status	
Carport/Garage Size	
Carport/Garage Enclosure	
Outbuildings	
Outbuilding Records (type, use,	

exterior material) Setting/Grounds Notes

Additional Notes

Resource Category	Building
Resource Number	130
Property Number	124
Photo 1	




Photo 3	
Photo 4	
Property Name Address	118 Pitt Street
Use (original, subsequent, current)	Residential
Date of Construction	1961
Building Type	Houses
House Type	Single-family House
Single-Family House Type	1 TO 1.5 STORY Ranch House (alphabet, architect designed,
	bungalow ranch, compact, courtyard, linear, rambling)
If Ranch House (select type)	Bungalow ranch
Architectural Style	No Academic Style
Number of Stories	1
Roof Type	Нір
Roof Material	Asphalt (composition) shingle
Chimney (number of)	0
chilliney (humber of)	0

Chimney Material	
Construction System	Masonry
Foundation Type	Continuous
Foundation Material	Concrete Block
Exterior Material	Concrete
Window (Type, pattern, material)	Double hung 2/2 aluminum
Porch	1 Story front
Porch 2	
Porch Enclosure	
Back Porch (if visible)	
Carport and/or Garage Form	
Carport/Garage Status	
Carport/Garage Size	
Carport/Garage Enclosure	
Outbuildings	
Outbuilding Records (type, use,	
exterior material)	
Setting/Grounds Notes	
Additional Notes	

Resource Category	Building
Resource Number	131
Property Number	125
Photo 1	<image/>
Photo 2	<image/>

Photo 3	<image/>
Photo 4	<image/>
Property Name	
Address	116 Pitt Street
Use (original, subsequent, current)	Residential
Date of Construction	1961
Building Type	Houses
House Type	Single-family House
Single-Family House Type	1 TO 1.5 STORY Ranch House (alphabet, architect designed, bungalow ranch, compact, courtyard, linear, rambling)
If Ranch House (select type)	Bungalow ranch
Architectural Style	No Academic Style
Number of Stories	1

Roof Type	Gable (cross, front, multi or side)
Roof Material	Asphalt (composition) shingle
Chimney (number of)	0
Chimney Material	
Construction System	Masonry
Foundation Type	Continuous
Foundation Material	Concrete Block
Exterior Material	Concrete
Window (Type, pattern, material)	6/6 double hung vinyl
Porch	1 Story front
Porch 2	
Porch Enclosure	Infilled with walls
Back Porch (if visible)	
Carport and/or Garage Form	
Carport/Garage Status	
Carport/Garage Size	
Carport/Garage Enclosure	
Outbuildings	
Outbuilding Records (type, use,	
exterior material)	
Setting/Grounds Notes	
Additional Notes	

Resource Category	Building
Resource Number	132
Property Number	126
Property Number Photo 1	
Photo 2	<image/>

Photo 3	
Photo 4	
Property Name	
Address	107 Pitt Street
Use (original, subsequent, current)	Residential
Date of Construction	1918
Building Type	Houses
House Type	Single-family House
Single-Family House Type	1 TO 1.5 STORY Bungalow (cross gable, front gable, side gable, or hip)
If Ranch House (select type)	
Architectural Style	No Academic Style
Number of Stories	1
Roof Type	Hip Analysis (and a state of the state of th
Roof Material	Asphalt (composition) shingle
Chimney (number of) Chimney Material	1 Brick
Construction System	Wood
Foundation Type	Continuous
Foundation Material	Concrete Block
Exterior Material	Wood
Window (Type, pattern, material)	6/6 vinyl double hung
Porch	1 Story front
Porch 2	
Porch Enclosure	Infilled with walls
Back Porch (if visible)	
Carport and/or Garage Form	Attached
Carport/Garage Status	Non-Historic
Carport/Garage Size	More than 2 cars
Carport/Garage Enclosure	

Outbuildings	
Outbuilding Records (type, use,	
exterior material)	
Setting/Grounds Notes	
Additional Notes	Half porch enclosed

Resource Category Resource Number	Building 133
Resource Number	133
Property Number	127
Photo 1	
Photo 2	

Photo 3	
Photo 4	
Property Name	
Address	103 Pitt Street
Use (original, subsequent, current)	Residential
Date of Construction	1920
Building Type	Houses
House Type Single-Family House Type	Single-family House 1 TO 1.5 STORY Bungalow (cross gable, front gable, side gable, or hip)
If Ranch House (select type)	
Architectural Style	Craftsman
Number of Stories	1
Roof Type	Gable (cross, front, multi or side)
Roof Material	Aluminum
Chimney (number of)	1
Chimney Material	Brick
Construction System	Wood
Foundation Type	Pier/PoStreet (with infill)
Foundation Material	Brick
Exterior Material	"Synthetics (vinyl, tarpaper, asbestos, etc)"
Window (Type, pattern, material)	2/2 double hung aluminum
Porch	1 Story front
Porch 2	
Porch Enclosure	Screened
Back Porch (if visible)	
Carport and/or Garage Form	
Carport/Garage Status	
Carport/Garage Size	
Carport/Garage Enclosure	

Outbuildings	
Outbuilding Records (type, use,	
exterior material)	
Setting/Grounds Notes	
Additional Notes	

Resource Category	Building
Resource Number	134
Property Number	128
Photo 1	
Photo 2	

Photo 3	<image/>
Photo 4	
Property Name	Springfield Terrace/Pearl Lee Smith School
Address	707 Hastings Street
Use (original, subsequent, current)	School
Date of Construction	1926
Building Type	Educational Buildings
House Type	
Single-Family House Type	
If Ranch House (select type)	
Architectural Style	No Academic Style
Number of Stories	1
Roof Type	Нір
Roof Material	Asphalt (composition) shingle
Chimney (number of)	
Chimney Material	Brick
Construction System	Masonry
Foundation Type Foundation Material	Continuous
Exterior Material	Unknown/obscured Brick
Window (Type, pattern, material)	Boarded
Porch	1 Story front
Porch 2	
Porch Enclosure	
Back Porch (if visible)	
Carport and/or Garage Form	
Carport/Garage Status	
Carport/Garage Size	
Carport/Garage Enclosure	
Outbuildings	

Outbuilding Records (type, use, exterior material)	
Setting/Grounds Notes	
Additional Notes	Covered walkway in front

Resource Category	Building
Resource Number	135
Property Number	129
Photo 1	
Photo 2	<image/>
Photo 3	
Photo 4	
Property Name	
Address	101 Pitt Street
Use (original, subsequent, current)	Residential
Date of Construction	1967
Building Type	Houses
House Type	Single-family House

Single-Family House Type	1 TO 1.5 STORY Ranch House (alphabet, architect designed,
	bungalow ranch, compact, courtyard, linear, rambling)
If Ranch House (select type)	Bungalow ranch
Architectural Style	Plain-Style (Ranch & split-level)
Number of Stories	1
Roof Type	Нір
Roof Material	Asphalt (composition) shingle
Chimney (number of)	0
Chimney Material	
Construction System	Concrete
Foundation Type	Continuous
Foundation Material	Concrete Block
Exterior Material	Concrete
Window (Type, pattern, material)	2/2 aluminum and sliding
Porch	1 Story front
Porch 2	
Porch Enclosure	
Back Porch (if visible)	
Carport and/or Garage Form	
Carport/Garage Status	
Carport/Garage Size	
Carport/Garage Enclosure	
Outbuildings	Non-historic outbuilding observed
Outbuilding Records (type, use,	Two Streetorage sheds
exterior material)	
Setting/Grounds Notes	Corner lot
Additional Notes	

Resource Category	Building
Resource Number	136
Property Number	130
Photo 1	

Photo 2	<image/>
Photo 3	<image/>
Photo 4	
Property Name	
Address	106 Hadley Street
Use (original, subsequent, current)	Residential
Date of Construction	1930
Building Type	Houses
House Type	Single-family House
Single-Family House Type	1 TO 1.5 STORY Shotgun
If Ranch House (select type)	
Architectural Style	No Academic Style
Number of Stories	1

2/18/2022

Roof Type	Gable (cross, front, multi or side)
Roof Material	Asphalt (composition) shingle
Chimney (number of)	0
Chimney Material	
Construction System	Wood
Foundation Type	Pier/Post (no infill)
Foundation Material	Unknown/obscured
Exterior Material	Wood
Window (Type, pattern, material)	6:6, wood, double hung
Porch	1 Story front
Porch 2	
Porch Enclosure	
Back Porch (if visible)	
Carport and/or Garage Form	
Carport/Garage Status	
Carport/Garage Size	
Carport/Garage Enclosure	
Outbuildings	
Outbuilding Records (type, use,	
exterior material)	
Setting/Grounds Notes	
Additional Notes	

Resource Category	Building
Resource Number	137
Property Number	131
Photo 1	
Photo 2	<image/>
Photo 3	
Photo 4	
Property Name	
Address	1028 Hadley Street
Use (original, subsequent, current)	Residential
Date of Construction	1965
Building Type	Houses
House Type	Single-family House

Single-Family House Type	1 TO 1.5 STORY Ranch House (alphabet, architect designed,
	bungalow ranch, compact, courtyard, linear, rambling)
If Ranch House (select type)	Compact
Architectural Style	No Academic Style
Number of Stories	1
Roof Type	Gable (cross, front, multi or side)
Roof Material	Asphalt (composition) shingle
Chimney (number of)	1
Chimney Material	Concrete block
Construction System	Masonry
Foundation Type	Slab
Foundation Material	Concrete poured
Exterior Material	Concrete
Window (Type, pattern, material)	4:4 Streeteel casement, fixed
Porch	1 Story front
Porch 2	
Porch Enclosure	
Back Porch (if visible)	
Carport and/or Garage Form	
Carport/Garage Status	
Carport/Garage Size	
Carport/Garage Enclosure	
Outbuildings	
Outbuilding Records (type, use,	
exterior material)	
Setting/Grounds Notes	
Additional Notes	

Resource Category Resource Number	Building
Resource Number	138
Property Number	132
Photo 1	
Photo 2	<image/>

Photo 3	2/01/2
Photo 4	
Property Name	
Address	1026 Hadley Street
Use (original, subsequent, current)	Residential
Date of Construction	1955
Building Type	Houses
House Type	Single-family House
Single-Family House Type	2 STORY Mid-20th Century
If Ranch House (select type)	
Architectural Style	No Academic Style
Number of Stories	2
Roof Type	Нір
Roof Material	Asphalt (composition) shingle
Chimney (number of)	0
Chimney Material	
Construction System	Wood
Foundation Type	Slab
Foundation Material	Concrete poured
Exterior Material	Concrete , Wood
Window (Type, pattern, material)	Double hung sash, aluminum, 2/2
Porch	1 Story front
Porch 2	
Porch Enclosure	
Back Porch (if visible) Carport and/or Garage Form	
Carport and/or Garage Form Carport/Garage Status	
Carport/Garage Status	
Carport/Garage Size	
Outbuildings	Historic outbuildings observed
Cuthullullys	

Outbuilding Records (type, use, exterior material)	Pre fab aluminum and pre fab plaStreetic x2
Setting/Grounds Notes	
Additional Notes	

Resource Category	Building
Resource Number	139
Property Number	133
Photo 1	
Photo 2	<image/>
Photo 3	
Photo 4	
Property Name	
Address	1030 Hadley Street
Use (original, subsequent, current)	Residential
Date of Construction	1955
Building Type	Houses
House Type	Single-family House

Single-Family House Type	1 TO 1.5 STORY Ranch House (alphabet, architect designed,
	bungalow ranch, compact, courtyard, linear, rambling)
If Ranch House (select type)	Compact
Architectural Style	No Academic Style
Number of Stories	1
Roof Type	Gable (cross, front, multi or side)
Roof Material	Asphalt (composition) shingle
Chimney (number of)	1
Chimney Material	Concrete block
Construction System	Masonry
Foundation Type	Slab
Foundation Material	Concrete poured
Exterior Material	Concrete
Window (Type, pattern, material)	4:4, Streeteel casement, fixed
Porch	1 Story front
Porch 2	
Porch Enclosure	Screened
Back Porch (if visible)	
Carport and/or Garage Form	
Carport/Garage Status	
Carport/Garage Size	
Carport/Garage Enclosure	
Outbuildings	
Outbuilding Records (type, use,	
exterior material)	
Setting/Grounds Notes	
Additional Notes	

Resource Category	Building
Resource Number	140
Property Number	134
Photo 1	
Photo 2	<image/>

Photo 3	
Photo 3	<image/>
Photo 4 Property Name	
Address	106 Stella Street
Use (original, subsequent, current)	Residential
Date of Construction	1940
Building Type	Houses
House Type	Single-family House
Single-Family House Type	1 TO 1.5 STORY Bungalow (cross gable, front gable, side gable, or hip)
If Ranch House (select type)	
Architectural Style	No Academic Style
Number of Stories	1
Roof Type	Gable (cross, front, multi or side)
Roof Material	Aluminum
Chimney (number of)	1

Chimney Material	Brick
Construction System	Wood
Foundation Type	Pier/PoStreet (with infill)
Foundation Material	Brick
Exterior Material	Wood, "Synthetics (vinyl, tarpaper, asbestos, etc)"
Window (Type, pattern, material)	Sliding, vinyl. 1/1
Porch	1 Story front
Porch 2	
Porch Enclosure	
Back Porch (if visible)	
Carport and/or Garage Form	
Carport/Garage Status	
Carport/Garage Size	
Carport/Garage Enclosure	
Outbuildings	Historic outbuildings observed
Outbuilding Records (type, use,	1 bay detached garage, front facing gable roof, conStreetructed
exterior material)	of CMU
Setting/Grounds Notes	
Additional Notes	Heavily altered

Resource Category	Building
Resource Category Resource Number	141
Property Number	135
Property Number Photo 1	<image/>

y Name
s 706 Magazine Street
iginal, subsequent, current)ResidentialConstruction1930
g Type Houses
Groupe Houses Fype Single-family House
Family House Type 1 TO 1.5 STORY Central Hallway Cottage
n House (select type)
ctural Style No Academic Style
r of Stories 1

Roof Material Chimney (number of)

Roof Type

Нір	
Asphalt (composition) shingle	
2	
Brick	
Wood	

	_
Chimney Material	Brick
Construction System	Wood
Foundation Type	Pier/PoStreet (with infill)
Foundation Material	Brick
Exterior Material	Wood, "Synthetics (vinyl, tarpaper, asbestos, etc)", Stucco
Window (Type, pattern, material)	Boarded- unable to see
Porch	1 Story front
Porch 2	
Porch Enclosure	
Back Porch (if visible)	
Carport and/or Garage Form	
Carport/Garage Status	
Carport/Garage Size	
Carport/Garage Enclosure	
Outbuildings	
Outbuilding Records (type, use,	
exterior material)	
Setting/Grounds Notes	
Additional Notes	

Resource Category	Building
Resource Number	142
Property Number	136
Photo 1	
Photo 2	<image/>
Photo 3	
Photo 4	
Property Name	
Address	1037 Cornwall Street
Use (original, subsequent, current)	Residential
Date of Construction	1956
Building Type	Houses
House Type	Single-family House

Single-Family House Type	1 TO 1.5 STORY Ranch House (alphabet, architect designed,
	bungalow ranch, compact, courtyard, linear, rambling)
If Ranch House (select type)	Bungalow ranch
Architectural Style	No Academic Style
Number of Stories	1
Roof Type	Gable (cross, front, multi or side)
Roof Material	Asphalt (composition) shingle
Chimney (number of)	1
Chimney Material	Concrete block
Construction System	Masonry
Foundation Type	Continuous
Foundation Material	Concrete Block
Exterior Material	Concrete
Window (Type, pattern, material)	2:2 double hung aluminum
Porch	1 Story front
Porch 2	
Porch Enclosure	
Back Porch (if visible)	
Carport and/or Garage Form	
Carport/Garage Status	
Carport/Garage Size	
Carport/Garage Enclosure	
Outbuildings	
Outbuilding Records (type, use,	
exterior material)	
Setting/Grounds Notes	
Additional Notes	

Resource Category	Building
Resource Number	143
Property Number	137
Photo 1	



Photo 3	<image/>
Photo 4 Property Name Address	1040 Cornwall Street
	Residential
Use (original, subsequent, current) Date of Construction	1925
Building Type	Houses
House Type	Single-family House
Single-Family House Type	2 STORY Apartment Building
If Ranch House (select type)	
Architectural Style	No Academic Style
Number of Stories	2
Roof Type	Gable (cross, front, multi or side)
Roof Material	Asphalt (composition) shingle
Chimney (number of)	1
Chimney Material	Brick
Construction System	Masonry
Foundation Type	Continuous
Foundation Material	Brick
Exterior Material	Brick
Window (Type, pattern, material)	Double hung sash, vinyl, 1/1
Porch	2 Story front
Porch 2	Side Porch
Porch Enclosure	
Back Porch (if visible)	
Carport and/or Garage Form	
Carport/Garage Status	
Carport/Garage Size	
Carport/Garage Enclosure	
Outbuildings	

Outbuilding Records (type, use, exterior material)	
Setting/Grounds Notes	
Additional Notes	Converted to single family dwelling

Resource Category	Building
Resource Number	144
Property Number	138
Photo 1	

Photo 2	<image/>
Photo 3	<image/>
Photo 4	
Property Name	
Address	1035 Hadley Street
Use (original, subsequent, current)	Residential
Date of Construction	1955
Building Type	Houses
House Type	Single-family House
Single-Family House Type	1 TO 1.5 STORY Ranch House (alphabet, architect designed,
	bungalow ranch, compact, courtyard, linear, rambling)
If Ranch House (select type)	Bungalow ranch
Architectural Style	No Academic Style

Number of Stories	1
Roof Type	Нір
Roof Material	Asphalt (composition) shingle
Chimney (number of)	1
Chimney Material	Concrete block
Construction System	Masonry
Foundation Type	Continuous
Foundation Material	Concrete Block
Exterior Material	Concrete
Window (Type, pattern, material)	2:2, Streeteel
Porch	1 Story front
Porch 2	
Porch Enclosure	
Back Porch (if visible)	
Carport and/or Garage Form	
Carport/Garage Status	
Carport/Garage Size	
Carport/Garage Enclosure	
Outbuildings	
Outbuilding Records (type, use,	
exterior material)	
Setting/Grounds Notes	
Additional Notes	

Resource Category	Building
Resource Number	145
Property Number	139
Photo 1	
Photo 2	<image/>
Photo 3	
Photo 4	
Property Name	
Address	1033 Cornwall Street
Use (original, subsequent, current)	Church
Date of Construction	1940
Building Type	Churches/ Places of Worship

Single-Family House Type	
If Ranch House (select type)	
Architectural Style	No Academic Style
Number of Stories	1
Roof Type	Gable (cross, front, multi or side)
Roof Material	Asphalt (composition) shingle
Chimney (number of)	0
Chimney Material	
Construction System	Masonry
Foundation Type	Slab
Foundation Material	Concrete poured
Exterior Material	Concrete
Window (Type, pattern, material)	2:2 aluminum
Porch	1 Story front
Porch 2	
Porch Enclosure	
Back Porch (if visible)	
Carport and/or Garage Form	
Carport/Garage Status	
Carport/Garage Size	
Carport/Garage Enclosure	
Outbuildings	
Outbuilding Records (type, use,	
exterior material)	
Setting/Grounds Notes	
Additional Notes	Geometric concrete block

Resource Category	Building
Resource Number	146
Property Number	140
Photo 1	
Photo 2	
Photo 3	
Photo 4	
Property Name	
Address	1028 Cornwall Street
Use (original, subsequent, current)	Residential
Date of Construction	1900
Building Type	Houses
House Type	Single-family House

Single-Family House Type	1 TO 1.5 STORY Extended Hall-Parlor
If Ranch House (select type)	
Architectural Style	No Academic Style
Number of Stories	1
Roof Type	Gable (cross, front, multi or side)
Roof Material	Asphalt (composition) shingle
Chimney (number of)	1
Chimney Material	Brick
Construction System	Wood
Foundation Type	Pier/Post (no infill)
Foundation Material	Brick
Exterior Material	Wood
Window (Type, pattern, material)	Double hung sash, wood, 2/2
Porch	1 Story front
Porch 2	Side Porch
Porch Enclosure	
Back Porch (if visible)	
Carport and/or Garage Form	
Carport/Garage Status	
Carport/Garage Size	
Carport/Garage Enclosure	
Outbuildings	
Outbuilding Records (type, use,	
exterior material)	
Setting/Grounds Notes	
Additional Notes	

Resource Category	Building
Resource Number	147
Property Number	141
Photo 1	<image/>
Photo 2	<image/>
Photo 3	
Photo 4	
Property Name	
Address	1029 Cornwall Street
Use (original, subsequent, current)	Residential
Date of Construction	1955
Building Type	Houses
House Type	Single-family House

Single-Family House Type	1 TO 1.5 STORY Ranch House (alphabet, architect designed,
	bungalow ranch, compact, courtyard, linear, rambling)
If Ranch House (select type)	Compact
Architectural Style	No Academic Style
Number of Stories	1
Roof Type	Gable (cross, front, multi or side)
Roof Material	Aluminum
Chimney (number of)	1
Chimney Material	Concrete block
Construction System	Masonry
Foundation Type	Continuous
Foundation Material	Concrete Block
Exterior Material	Concrete
Window (Type, pattern, material)	Double hung sash, vinyl, 1/1
Porch	1 Story front
Porch 2	
Porch Enclosure	
Back Porch (if visible)	
Carport and/or Garage Form	
Carport/Garage Status	
Carport/Garage Size	
Carport/Garage Enclosure	
Outbuildings	
Outbuilding Records (type, use,	
exterior material)	
Setting/Grounds Notes	
Additional Notes	

Resource Category	Building
Resource Number	148
Property Number	142
Photo 1	
Photo 2	<image/>
Photo 3	
Photo 4	
Property Name	
Address	1027 Cornwall Street
Use (original, subsequent, current)	Residential
Date of Construction	1967
Building Type	Houses
House Type	Single-family House

Single-Family House Type	1 TO 1.5 STORY Ranch House (alphabet, architect designed,
	bungalow ranch, compact, courtyard, linear, rambling)
If Ranch House (select type)	Compact
Architectural Style	No Academic Style
Number of Stories	1
Roof Type	Gable (cross, front, multi or side)
Roof Material	Asphalt (composition) shingle
Chimney (number of)	0
Chimney Material	
Construction System	Masonry
Foundation Type	Continuous
Foundation Material	Concrete Block
Exterior Material	Concrete
Window (Type, pattern, material)	Casement, metal, 4/4
Porch	1 Story front
Porch 2	
Porch Enclosure	
Back Porch (if visible)	
Carport and/or Garage Form	Attached
Carport/Garage Status	Non-Historic
Carport/Garage Size	1-car
Carport/Garage Enclosure	
Outbuildings	
Outbuilding Records (type, use,	
exterior material)	
Setting/Grounds Notes	
Additional Notes	

Resource Category	Building
Resource Number	149
Property Number	143
Resource Number Property Number Photo 1	

Photo 2 Photo 3	<image/>
Photo 4	
Property Name	
Address	1025 Cornwall Street
Use (original, subsequent, current)	Residential
Date of Construction	1967
Building Type	Houses
House Type	Single-family House
Single-Family House Type	1 TO 1.5 STORY Ranch House (alphabet, architect designed,
	bungalow ranch, compact, courtyard, linear, rambling)
If Ranch House (select type)	Bungalow ranch
Architectural Style	No Academic Style

Number of Stories	2
Roof Type	Нір
Roof Material	Asphalt (composition) shingle
Chimney (number of)	0
Chimney Material	
Construction System	Masonry
Foundation Type	Slab
Foundation Material	Concrete poured
Exterior Material	Concrete , "Synthetics (vinyl, tarpaper, asbestos, etc)"
Window (Type, pattern, material)	2:2 casement
Porch	1 Story front
Porch 2	
Porch Enclosure	
Back Porch (if visible)	
Carport and/or Garage Form	
Carport/Garage Status	
Carport/Garage Size	
Carport/Garage Enclosure	
Outbuildings	
Outbuilding Records (type, use, exterior material)	
Setting/Grounds Notes	
Additional Notes	Second story addition; Prefab metal carport

Resource Category	Building 150
Resource Number	150
Property Number	144
Photo 1	
Photo 2	

Photo 3	<image/>
Photo 4	
Property Name	
Address	1026 Cornwall Street
Use (original, subsequent, current)	Residential
Date of Construction	1968
Building Type	Houses
House Type	Single-family House
Single-Family House Type	1 TO 1.5 STORY Ranch House (alphabet, architect designed,
If Panch House (salest time)	bungalow ranch, compact, courtyard, linear, rambling) Linear
If Ranch House (select type) Architectural Style	No Academic Style
Number of Stories	1
Roof Type	Hip
Roof Material	Asphalt (composition) shingle
Chimney (number of)	0
Chimney Material	
Construction System	Masonry
Foundation Type	Continuous
Foundation Material	Concrete Block
Exterior Material	Concrete
Window (Type, pattern, material)	Double hung, Aluminum, 2/2
Porch	1 Story front
Porch 2	
Porch Enclosure	
Back Porch (if visible)	
Carport and/or Garage Form	Integral
Carport/Garage Status	Non-Historic
Carport/Garage Size	
Carport/Garage Enclosure	

Outbuildings	
Outbuilding Records (type, use,	
exterior material)	
Setting/Grounds Notes	
Additional Notes	


Resource Category	Building
Resource Number	151
Property Number	145
Photo 1	
Photo 2	
Photo 3	
Photo 4	
Property Name	
Address	1023 Cornwall Street
Use (original, subsequent, current)	Residential
Date of Construction	1955
Building Type	Houses
House Type	Single-family House

Single-Family House Type	1 TO 1.5 STORY Ranch House (alphabet, architect designed,
	bungalow ranch, compact, courtyard, linear, rambling)
If Ranch House (select type)	Bungalow ranch
Architectural Style	No Academic Style
Number of Stories	1
Roof Type	Нір
Roof Material	Asphalt (composition) shingle
Chimney (number of)	0
Chimney Material	
Construction System	Masonry
Foundation Type	Continuous
Foundation Material	Concrete poured
Exterior Material	Concrete
Window (Type, pattern, material)	1:1 vinyl
Porch	1 Story front
Porch 2	
Porch Enclosure	
Back Porch (if visible)	
Carport and/or Garage Form	
Carport/Garage Status	
Carport/Garage Size	
Carport/Garage Enclosure	
Outbuildings	
Outbuilding Records (type, use,	
exterior material)	
Setting/Grounds Notes	
Additional Notes	

Resource Category	Building
Resource Number	152
Property Number	146
Photo 1	
Photo 2	
Photo 3	
Photo 4	
Property Name	
Address	105 Cornwall Street
Use (original, subsequent, current)	Residential
Date of Construction	1920
Building Type	Houses
House Type	Single-family House
Single-Family House Type	1 TO 1.5 STORY Shotgun
If Ranch House (select type)	
Architectural Style	No Academic Style

Number of Stories	1
Roof Type	Gable (cross, front, multi or side)
Roof Material	Asphalt (composition) shingle
Chimney (number of)	0
Chimney Material	
Construction System	Wood
Foundation Type	Pier/Post (no infill)
Foundation Material	Brick
Exterior Material	Wood
Window (Type, pattern, material)	6:6 double hung wood
Porch	1 Story front
Porch 2	
Porch Enclosure	
Back Porch (if visible)	
Carport and/or Garage Form	
Carport/Garage Status	
Carport/Garage Size	
Carport/Garage Enclosure	
Outbuildings	
Outbuilding Records (type, use,	
exterior material)	
Setting/Grounds Notes	
Additional Notes	

Resource Category	Building
Resource Number	153
Property Number	147
Photo 1	






Photo 4	<image/>
Property Name	
Address	1024 Cornwall Street
Use (original, subsequent, current)	Residential
Date of Construction	1950
Building Type	Houses
House Type	Single-family House
Single-Family House Type	1 TO 1.5 STORY Ranch House (alphabet, architect designed, bungalow ranch, compact, courtyard, linear, rambling)
If Ranch House (select type)	Bungalow ranch
Architectural Style	No Academic Style
Number of Stories	1
Roof Type	Нір
Roof Material	Asphalt (composition) shingle
Chimney (number of)	1
Chimney Material	Brick

Construction System	Masonry
Foundation Type	Continuous
Foundation Material	Concrete Block
Exterior Material	Concrete
Window (Type, pattern, material)	Casement, metal, 4/4 Large metal fixed picture windows
Porch	1 Story front, Side Porch
Porch 2	
Porch Enclosure	
Back Porch (if visible)	
Carport and/or Garage Form	
Carport/Garage Status	
Carport/Garage Size	
Carport/Garage Enclosure	
Outbuildings	
Outbuilding Records (type, use,	
exterior material)	
Setting/Grounds Notes	
Additional Notes	

Resource Category	Building
Resource Category Resource Number	154
Property Number	148
Property Number Photo 1	





Photo 4	
	<image/>
Property Name	
Address	101 Cornwall Street
Use (original, subsequent, current) Date of Construction	Residential- Single family 1930
Building Type	Houses
House Type	Single-family House
Single-Family House Type	1 TO 1.5 STORY Bungalow (cross gable, front gable, side gable,
	or hip)
If Ranch House (select type)	
Architectural Style	No Academic Style
Number of Stories	1
Roof Type	Gable (cross, front, multi or side)
Roof Material	Steel/Steel alloy (tin)
Chimney (number of)	1
Chimney Material	Brick
	DITCK

Construction System	Wood
Foundation Type	Continuous
Foundation Material	Concrete Block
Exterior Material	Wood
Window (Type, pattern, material)	Double hung sash, aluminum, 2/2 double hung sash, vinyl, 1/1
Porch	1 Story front
Porch 2	
Porch Enclosure	
Back Porch (if visible)	
Carport and/or Garage Form	
Carport/Garage Status	
Carport/Garage Size	
Carport/Garage Enclosure	
Outbuildings	
Outbuilding Records (type, use,	
exterior material)	
Setting/Grounds Notes	
Additional Notes	

Resource Category	Building
Resource Number	155
Property Number	149
Photo 1	
Photo 2	<image/>
Photo 3	
Photo 4	
Property Name	Book of Life Outreach Ministry
Address	1010 Cornwall Street
Use (original, subsequent, current)	Commercial
Date of Construction	1950
Building Type	Commercial Buildings (retail & office)
House Type	

Single-Family House Type	
If Ranch House (select type)	
Architectural Style	Commercial Plain (early 20th Century)
Number of Stories	1
Roof Type	Flat
Roof Material	Unknown
Chimney (number of)	0
Chimney Material	
Construction System	Concrete
Foundation Type	Slab
Foundation Material	Unknown/obscured
Exterior Material	Stucco, Concrete
Window (Type, pattern, material)	Boarded
Porch	
Porch 2	
Porch Enclosure	
Back Porch (if visible)	
Carport and/or Garage Form	
Carport/Garage Status	
Carport/Garage Size	
Carport/Garage Enclosure	
Outbuildings	
Outbuilding Records (type, use,	
exterior material)	
Setting/Grounds Notes	
Additional Notes	

Resource Category	Building
Resource Category Resource Number	156
Property Number	150
Property Number Photo 1	

Photo 2	
Photo 3	<image/>
Photo 4	
Property Name	
Address	41 Cornwall Street
Use (original, subsequent, current)	Residential
Date of Construction	1910
Building Type	Houses
House Type	Single-family House
Single-Family House Type	Unable to Determine Type
If Ranch House (select type)	
Architectural Style	No Academic Style
Number of Stories	1
	1

Roof Type	Gable (cross, front, multi or side)
Roof Material	Asphalt (composition) shingle
Chimney (number of)	1
Chimney Material	Stuccoed masonry
Construction System	Unknown
Foundation Type	Continuous
Foundation Material	Unknown/obscured
Exterior Material	Stucco
Window (Type, pattern, material)	Double hung sash, aluminum 6/4
Porch	1 Story front
Porch 2	
Porch Enclosure	
Back Porch (if visible)	Screened
Carport and/or Garage Form	
Carport/Garage Status	
Carport/Garage Size	
Carport/Garage Enclosure	
Outbuildings	
Outbuilding Records (type, use,	
exterior material)	
Setting/Grounds Notes	
Additional Notes	

Resource Category	Building
Resource Number	157
Property Number	151
Photo 1	
Photo 2	
Photo 3	Λ
Photo 4	
Property Name	
Address	33 Cornwall Street
Use (original, subsequent, current)	Residential
Date of Construction	1920
Building Type	Houses
House Type	Single-family House

If Ranch House (select type)	or hip)
Architectural Style	No Academic Style
Number of Stories	1
Roof Type	Gable (cross, front, multi or side)
Roof Material	Asphalt (composition) shingle
Chimney (number of)	0
Chimney Material	
Construction System	Masonry
Foundation Type	Continuous
Foundation Material	Unknown/obscured
Exterior Material	Stucco
Window (Type, pattern, material)	2:2, picture window, aluminum
Porch	1 Story front
Porch 2	
Porch Enclosure	
Back Porch (if visible)	
Carport and/or Garage Form	Integral
Carport/Garage Status	Historic
Carport/Garage Size	1-car
Carport/Garage Enclosure	
Outbuildings	
Outbuilding Records (type, use,	
exterior material)	
Setting/Grounds Notes	
Additional Notes	

Resource Category	Building
Resource Number	158 152
Property Number	152
Property Number Photo 1	

Photo 2	
	2 August and a second s
	and the second
Photo 3	
Photo 4	
Property Name	
Address	31 Cornwall Street
Use (original, subsequent, current) Date of Construction	Residential 1950
Building Type	Houses
House Type	Single-family House
Single-Family House Type	Unable to Determine House Type
If Ranch House (select type)	
Architectural Style	No Academic Style
Number of Stories	1
Roof Type	Gable (cross, front, multi or side)
Roof Material	Asphalt (composition) shingle
Chimney (number of)	0

Chimney Material	
Construction System	Wood
Foundation Type	Slab
Foundation Material	Concrete poured
Exterior Material	Wood
Window (Type, pattern, material)	Sliding aluminum
	Aluminum 2/2
Porch	1 Story front
Porch 2	
Porch Enclosure	
Back Porch (if visible)	
Carport and/or Garage Form	
Carport/Garage Status	
Carport/Garage Size	
Carport/Garage Enclosure	
Outbuildings	
Outbuilding Records (type, use,	
exterior material)	
Setting/Grounds Notes	
Additional Notes	Large rear addition.

Resource Category	Building
Resource Category Resource Number	159
Property Number	153
Property Number Photo 1	

Photo 2	
	<image/>
Photo 3 Photo 4	
Property Name	
Address	29 Cornwall Street
Use (original, subsequent, current)	Residential
Date of Construction	1920
Building Type	Houses
House Type	Single-family House
Single-Family House Type	1 TO 1.5 STORY Bungalow (cross gable, front gable, side gable, or hip)
If Ranch House (select type)	
Architectural Style	No Academic Style
Number of Stories	1
Roof Type	Gable (cross, front, multi or side)
Roof Material	Asphalt (composition) shingle

Chimney (number of)	0
Chimney Material	
Construction System	Wood
Foundation Type	Continuous
Foundation Material	Concrete Block
Exterior Material	Wood
Window (Type, pattern, material)	6:6 vinyl
Porch	1 Story front
Porch 2	
Porch Enclosure	
Back Porch (if visible)	
Carport and/or Garage Form	
Carport/Garage Status	
Carport/Garage Size	
Carport/Garage Enclosure	
Outbuildings	
Outbuilding Records (type, use,	
exterior material)	
Setting/Grounds Notes	
Additional Notes	

Resource Category	Building
Resource Category Resource Number	160
Property Number	154
Property Number Photo 1	




Photo 3	
	<image/>
Photo 4	
Property Name	
Address	25 Cornwall Street
Use (original, subsequent, current) Date of Construction	Residential 1910
Building Type	Houses Single family House
House Type	Single-family House
Single-Family House Type	1 TO 1.5 STORY Shotgun
If Ranch House (select type)	No Acadomia Stula
Architectural Style	No Academic Style
Number of Stories	
Roof Type	Hip Steal/Steal-allow (tin)
Roof Material	Steel/Steel alloy (tin)
Chimney (number of)	2
Chimney Material	Brick

Construction System	Wood
Foundation Type	Pier/Post (no infill)
Foundation Material	Concrete Block
Exterior Material	Wood, "Synthetics (vinyl, tarpaper, asbestos, etc)"
Window (Type, pattern, material)	Double hung sash, aluminum, 2/2
Porch	1 Story front
Porch 2	
Porch Enclosure	
Back Porch (if visible)	
Carport and/or Garage Form	
Carport/Garage Status	
Carport/Garage Size	
Carport/Garage Enclosure	
Outbuildings	
Outbuilding Records (type, use,	
exterior material)	
Setting/Grounds Notes	
Additional Notes	

Resource Category	Building
Resource Number	161
Property Number	155
Property Number Photo 1	



Photo 3	
Photo 4	
Property Name	
Address	19 Cornwall Street
Use (original, subsequent, current)	Residential
Date of Construction	1930
Building Type	Houses
House Type	Single-family House
Single-Family House Type	1 TO 1.5 STORY Bungalow (cross gable, front gable, side gable, or hip)
If Ranch House (select type)	
Architectural Style	No Academic Style
Number of Stories	1
Roof Type	Gable (cross, front, multi or side)
Roof Material	Asphalt (composition) shingle
Chimney (number of)	0
	V

Chimney Material	
Construction System	Wood
Foundation Type	Continuous
Foundation Material	Concrete Block
Exterior Material	"Synthetics (vinyl, tarpaper, asbestos, etc)"
Window (Type, pattern, material)	Double hung sash, vinyl, 1/1
Porch	1 Story front
Porch 2	
Porch Enclosure	
Back Porch (if visible)	
Carport and/or Garage Form	
Carport/Garage Status	
Carport/Garage Size	
Carport/Garage Enclosure	
Outbuildings	
Outbuilding Records (type, use,	
exterior material)	
Setting/Grounds Notes	
Additional Notes	Very altered in materiality

Resource Category	Building
Resource Number	162
Property Number	156
Photo 1	
Photo 2	
Photo 3	
Photo 4	
Property Name	Little Blessyn's Childcare Learning Center
Address	11 Cornwall Street
Use (original, subsequent, current)	Residential, now commercial
Date of Construction	1956
Building Type	Houses
House Type	Single-family House

Single-Family House Type	1 TO 1.5 STORY Ranch House (alphabet, architect designed,
	bungalow ranch, compact, courtyard, linear, rambling)
If Ranch House (select type)	Bungalow ranch
Architectural Style	No Academic Style
Number of Stories	1
Roof Type	Gable (cross, front, multi or side)
Roof Material	Asphalt (composition) shingle
Chimney (number of)	0
Chimney Material	
Construction System	Masonry
Foundation Type	Slab
Foundation Material	Concrete poured
Exterior Material	Concrete
Window (Type, pattern, material)	1:1 vinyl
Porch	1 Story front
Porch 2	
Porch Enclosure	
Back Porch (if visible)	
Carport and/or Garage Form	
Carport/Garage Status	
Carport/Garage Size	
Carport/Garage Enclosure	
Outbuildings	
Outbuilding Records (type, use,	
exterior material)	
Setting/Grounds Notes	Playground around back
Additional Notes	Daycare center

Resource Category	Building
Resource Number	163
Property Number	157
Photo 1	



Photo 3	
Photo 4	
Property Name	Antioch Holiness Church
Address	9 Cornwall Street
Use (original, subsequent, current)	Church
Date of Construction	1955
Building Type	Churches/ Places of Worship
House Type	
Single-Family House Type	
If Ranch House (select type)	
Architectural Style	No Academic Style
Number of Stories	
Roof Type Roof Material	Gable (cross, front, multi or side)
Chimney (number of)	Asphalt (composition) shingle
Chimney (humber of) Chimney Material	Concrete block
Construction System	Masonry
Foundation Type	Continuous
Foundation Material	Concrete Block
Exterior Material	Brick, Concrete
Window (Type, pattern, material)	Awning, aluminum, 4 panes Double hung, aluminum, 2/2 Double hung, vinyl, 1/1
Porch	1 Story front
Porch 2	Side Porch
Porch Enclosure	
Back Porch (if visible)	
Carport and/or Garage Form	
Carport/Garage Status	
Carport/Garage Size	

Carport/Garage Enclosure	
Outbuildings	
Outbuilding Records (type, use, exterior material)	
Setting/Grounds Notes	
Additional Notes	

Resource Category	Building
Resource Number	164
Property Number	158
Photo 1	




Photo 3	
	<image/>
Photo 4	
Property Name	
Address	618 Magazine Avenue
Use (original, subsequent, current)	Residential, vacant
Date of Construction	1948
Building Type	Houses
House Type	Single-family House
Single-Family House Type	1 TO 1.5 STORY Bungalow (cross gable, front gable, side gable, or hip)
If Ranch House (select type)	
Architectural Style	No Academic Style
Number of Stories	1
Roof Type	Нір
Roof Material	Asphalt (composition) shingle
Chimney (number of)	1
Chimney Material	Brick
Construction System	Masonry
Foundation Type	Continuous
Foundation Material	Concrete Block
Exterior Material	Concrete
Window (Type, pattern, material)	Boarded
Porch Porch 2	1 Story front
Porch 2 Porch Enclosure	
Back Porch (if visible)	
Carport and/or Garage Form	
Carport and/or Garage Form Carport/Garage Status	
Carport/Garage Size	
Carport/Garage Enclosure	
Carport Garage Eliciosure	

Outbuildings	
Outbuilding Records (type, use,	
exterior material)	
Setting/Grounds Notes	
Additional Notes	

Resource Category	Building
Resource Number	165
Property Number	159
Photo 1	
Photo 2	<image/>
Photo 3	
Photo 4	
Property Name	
Address	616 Magazine Avenue
Use (original, subsequent, current)	Residential
Date of Construction	1960
Building Type	Houses
House Type	Single-family House

Single-Family House Type	1 TO 1.5 STORY Ranch House (alphabet, architect designed,
	bungalow ranch, compact, courtyard, linear, rambling)
If Ranch House (select type)	Bungalow ranch
Architectural Style	No Academic Style
Number of Stories	1
Roof Type	Нір
Roof Material	Asphalt (composition) shingle
Chimney (number of)	1
Chimney Material	Brick
Construction System	Masonry
Foundation Type	Continuous
Foundation Material	Brick
Exterior Material	Brick
Window (Type, pattern, material)	Aluminum picture window, 3
Porch	1 Story front
Porch 2	
Porch Enclosure	
Back Porch (if visible)	Streetoop covered
Carport and/or Garage Form	
Carport/Garage Status	
Carport/Garage Size	
Carport/Garage Enclosure	
Outbuildings	
Outbuilding Records (type, use,	
exterior material)	
Setting/Grounds Notes	
Additional Notes	

Resource Category	Building
Resource Number	166
Property Number	160
Photo 1	
Photo 2	

Photo 3	
Photo 4	
Property Name	
Address	610 Magazine Avenue
Use (original, subsequent, current)	Residential, multiple family now
Date of Construction	1950
Building Type	Houses
House Type	Duplex
Single-Family House Type	1 TO 1.5 STORY Ranch House (alphabet, architect designed,
	bungalow ranch, compact, courtyard, linear, rambling)
If Ranch House (select type)	Linear ranch
Architectural Style	Plain-Style (Ranch & split-level)
Number of Stories	
Roof Type	Gable (cross, front, multi or side)
Roof Material	Asphalt (composition) shingle
Chimney (number of)	0
Chimney Material	
Construction System	Unknown
Foundation Type	Slab
Foundation Material	
Exterior Material	Brick, "Synthetics (vinyl, tarpaper, asbestos, etc)"
Window (Type, pattern, material)	2:2 Streeteel casement
Porch	1 Story front, Side Porch
Porch 2 Porch Englagura	Side Porch, 1 Story front
Porch Enclosure	
Back Porch (if visible)	
Carport and/or Garage Form	
Carport/Garage Status	
Carport/Garage Size	
Carport/Garage Enclosure	

Outbuildings	
Outbuilding Records (type, use,	
exterior material)	
Setting/Grounds Notes	
Additional Notes	Duplex, nice fence

Resource Category Resource Number	Building
Resource Number	167
Property Number	161
Property Number Photo 1	
Photo 2	

Photo 3	<image/>
Photo 4	
Property Name	
Address	1013 Stokes Street
Use (original, subsequent, current)	Residential
Date of Construction	1940
Building Type	Houses
House Type	Single-family House
Single-Family House Type	1 TO 1.5 STORY Bungalow (cross gable, front gable, side gable, or hip)
If Ranch House (select type)	
Architectural Style	No Academic Style
Number of Stories	
Roof Type	Gable (cross, front, multi or side)
Roof Material	Asphalt (composition) shingle
Chimney (number of)	0
Chimney Material	
Construction System	Concrete
Foundation Type Foundation Material	Slab Concerto nourod
Foundation Material Exterior Material	Concrete poured Concrete , Stucco
	Concrete , Stucco 1:1 vinyl
Window (Type, pattern, material) Porch	
Porch 2	
Porch Enclosure	
Back Porch (if visible)	
Carport and/or Garage Form	
Carport/Garage Status	
Carport/Garage Size	
Carport/Garage Enclosure	

Outbuildings	
Outbuilding Records (type, use,	
exterior material)	
Setting/Grounds Notes	
Additional Notes	

Resource Category	Building
Resource Number	168
Property Number	162
Photo 1	
Photo 2	

Photo 3	
	1000 TT*
Photo 4	
Property Name	Savannah Soaps
Address	313 Stiles Avenue
Use (original, subsequent, current)	Industrial
Date of Construction	1958
Building Type	Industrial Buildings
House Type	
Single-Family House Type If Ranch House (select type)	
Architectural Style	Commercial Plain (early 20th Century)
Number of Stories	
Roof Type	Flat
Roof Material	Asphalt roll
Chimney (number of)	0
Chimney Material	
Construction System	Masonry
Foundation Type	Continuous
Foundation Material	Concrete Block
Exterior Material	Concrete
Window (Type, pattern, material)	Fixed
Porch Porch 2	1 Story front
Porch Enclosure	
Back Porch (if visible)	
Carport and/or Garage Form	
Carport/Garage Status	
Carport/Garage Size	
Carport/Garage Enclosure	
Outbuildings	

Outbuilding Records (type, use, exterior material)	
Setting/Grounds Notes	Loading dock on Feeley
Additional Notes	

Resource Category Resource Number	Building 169
Resource Number	169
Property Number	163
Photo 1	
Photo 2	

Photo 3	<image/>
Photo 4	
Property Name	
Address	1301 Feeley Ln
Use (original, subsequent, current)	Residential
Date of Construction	1950
Building Type	Houses
House Type	Single-family House
Single-Family House Type	1 TO 1.5 STORY Ranch House (alphabet, architect designed,
	bungalow ranch, compact, courtyard, linear, rambling)
If Ranch House (select type)	Bungalow ranch
Architectural Style	No Academic Style
Number of Stories	1
Roof Type	Нір
Roof Material	Asphalt (composition) shingle
Chimney (number of)	0
Chimney Material	
Construction System	Masonry
Foundation Type	Slab
Foundation Material	Concrete poured
Exterior Material	Concrete Boarded
Window (Type, pattern, material) Porch	1 Story front
Porch 2	
Porch Enclosure	
Back Porch (if visible)	
Carport and/or Garage Form	
Carport/Garage Status	
Carport/Garage Size	
Carport/Garage Enclosure	
Carport/Garage Enclosure	

Outbuildings	
Outbuilding Records (type, use,	
exterior material)	
Setting/Grounds Notes	ConStreetruction all around, likely a goner
Additional Notes	

Resource Category	Building
Resource Number	170
Property Number	164
Photo 1	
Photo 2	<image/>
Photo 3	
Photo 4	
Property Name	
Address	1307 Feeley Ln
Use (original, subsequent, current)	Residential
Date of Construction	1959
Building Type	Houses
House Type	Single-family House

Single-Family House Type	1 TO 1.5 STORY Ranch House (alphabet, architect designed,
	bungalow ranch, compact, courtyard, linear, rambling)
If Ranch House (select type)	Bungalow ranch
Architectural Style	No Academic Style
Number of Stories	1
Roof Type	Нір
Roof Material	Aluminum
Chimney (number of)	0
Chimney Material	
Construction System	Masonry
Foundation Type	Continuous
Foundation Material	Unknown/obscured
Exterior Material	Stucco
Window (Type, pattern, material)	Aluminum awning 4 panes
Porch	1 Story front
Porch 2	
Porch Enclosure	
Back Porch (if visible)	Streetoop
Carport and/or Garage Form	
Carport/Garage Status	
Carport/Garage Size	
Carport/Garage Enclosure	
Outbuildings	Historic outbuildings observed
Outbuilding Records (type, use,	Shed, cmu
exterior material)	
Setting/Grounds Notes	
Additional Notes	

Resource Category	Building
Resource Number	171
Property Number	165
Photo 1	
Photo 2	<image/>
Photo 3	
Photo 4	
Property Name	
Address	407 Stiles Avenue
Use (original, subsequent, current)	Residential
Date of Construction	1950
Building Type	Houses
House Type	Single-family House

Single-Family House Type	1 TO 1.5 STORY Ranch House (alphabet, architect designed,
	bungalow ranch, compact, courtyard, linear, rambling)
If Ranch House (select type)	Bungalow ranch
Architectural Style	No Ácademic Style
Number of Stories	1
Roof Type	Нір
Roof Material	Asphalt (composition) shingle
Chimney (number of)	1
Chimney Material	Brick
Construction System	Masonry
Foundation Type	Slab
Foundation Material	Concrete poured
Exterior Material	Concrete
Window (Type, pattern, material)	Casement
Porch	1 Story front
Porch 2	
Porch Enclosure	
Back Porch (if visible)	
Carport and/or Garage Form	
Carport/Garage Status	
Carport/Garage Size	
Carport/Garage Enclosure	
Outbuildings	
Outbuilding Records (type, use,	
exterior material)	
Setting/Grounds Notes	
Additional Notes	

Resource Category	Building
Resource Number	172
Property Number	166
Photo 1	<image/>
Photo 2	<image/>

Photo 3	
	<image/>
Photo 4	
Property Name	Building I
Address	615 Stiles Avenue
Use (original, subsequent, current)	Industrial
Date of Construction	1920
Building Type	Industrial Buildings
House Type	
Single-Family House Type	
If Ranch House (select type)	
Architectural Style	No Academic Style
Number of Stories	1
Roof Type	Gable (cross, front, multi or side)
Roof Material	Steel/Steel alloy (tin)
Chimney (number of)	1
Chimney Material	Brick
Construction System	Wood
Foundation Type	Pier/Post (no infill)
Foundation Material	Brick
Exterior Material	Wood
Window (Type, pattern, material)	6:6 double hung, wood
Porch	1 Story front
Porch 2	
Porch Enclosure Back Porch (if visible)	
Carport and/or Garage Form Carport/Garage Status	
Carport/Garage Status	
Carport/Garage Enclosure	
Outbuildings	
Outpullaings	

Outbuilding Records (type, use, exterior material)	
Setting/Grounds Notes	
Additional Notes	Wood shop

Resource Category	Building 173
Resource Number	173
Property Number	166
Photo 1	
Photo 2	<image/>



Photo 4	<image/>
Property Name	Office - Savannah Steel Scaffold
Address	615 Stiles Avenue
Use (original, subsequent, current)	Office
Date of Construction	1941
Building Type	Commercial Buildings (retail & office)
House Type	
Single-Family House Type	
If Ranch House (select type)	
Architectural Style	Colonial Revival
Number of Stories	1
Roof Type	Gable (cross, front, multi or side)
Roof Material	Asphalt (composition) shingle
Chimney (number of)	1
Chimney Material	Brick
Construction System	Wood
Foundation Type	Continuous
Foundation Material	Brick
Exterior Material	Wood
Window (Type, pattern, material)	Double hung sash, wood 6/6 and 8/8
Porch	1 Story front
Porch 2	
Porch Enclosure	
Back Porch (if visible)	L shape, wood with exposed tails
Carport and/or Garage Form	
Carport/Garage Status	
Carport/Garage Size	
Carport/Garage Enclosure	
Outbuildings	

Outbuilding Records (type, use, exterior material)	
Setting/Grounds Notes	
Additional Notes	Man inside confirmed date and use.

Resource Category	Building
Resource Number	174
Property Number	166
Photo 1	<image/>
Photo 2	<image/>

Photo 3

	<image/>
	The House Doctor
	615 Stiles Avenue
ant)	Industrial

1 11010 4	
Property Name	The House Doctor
Address	615 Stiles Avenue
Use (original, subsequent, current)	Industrial
Date of Construction	1950
Building Type	Industrial Buildings
House Type	
Single-Family House Type	
If Ranch House (select type)	
Architectural Style	No Academic Style
Number of Stories	2
Roof Type	Shed/pant
Roof Material	Steel/Steel alloy (tin)
Chimney (number of)	0
Chimney Material	

Photo 4

Construction System	Masonry
Foundation Type	Slab
Foundation Material	Concrete Block
Exterior Material	Wood, Concrete
Window (Type, pattern, material)	Various types
Porch	
Porch 2	
Porch Enclosure	
Back Porch (if visible)	
Carport and/or Garage Form	
Carport/Garage Status	
Carport/Garage Size	
Carport/Garage Enclosure	
Outbuildings	
Outbuilding Records (type, use,	
exterior material)	
Setting/Grounds Notes	
Additional Notes	Wood frame addition on the front

Resource Category	Building
Resource Number	175
Property Number	166
Photo 1	
Photo 2	

Photo 3	
	4
	and a second
	and the second
	Ser.
Photo 4	
Property Name Counter designs	
Address 615 Stiles Avenue	
Use (original, subsequent, current) Industrial	
Date of Construction 1950	
Building Type Industrial Buildings	
House Type	
Single-Family House Type	
If Ranch House (select type)	
Architectural Style No Academic Style	
Number of Stories 1	
Roof Type Gable (cross, front, multi or side)	
Roof Material Steel/Steel alloy (tin)	
Chimney (number of) 0	
Chimney Material	
Construction System Wood	
Foundation Type Slab	
Foundation Material Concrete Block	
Exterior Material Metal	
Window (Type, pattern, material) None	
Porch	
Porch 2	
Porch Enclosure	
Back Porch (if visible)	
Carport and/or Garage Form	
Carport/Garage Status	
Carport/Garage Size	
Carport/Garage Enclosure	
Outbuildings	

Outbuilding Records (type, use,	
exterior material)	
Setting/Grounds Notes	
Additional Notes	

Resource Category	Building
Resource Number	176
Property Number	166
Photo 1	



Photo 3	
Photo 4	
Property Name	JP Grant Company
Address	615 Stiles Avenue
Use (original, subsequent, current)	Manufacturing, vacant
Date of Construction	1950
Building Type	Industrial Buildings
House Type	
Single-Family House Type	
If Ranch House (select type)	
Architectural Style	No Academic Style
Number of Stories	1
Roof Type	Gable (cross, front, multi or side)
Roof Material	Steel/Steel alloy (tin)
Chimney (number of)	0
Chimney Material	
Construction System	Wood
Foundation Type Foundation Material	Pier/Post (no infil)
Exterior Material	Concrete Block Metal
	Two bay wood garage doors on side
Window (Type, pattern, material) Porch	Side Porch
Porch 2	
Porch Enclosure	
Back Porch (if visible)	
Carport and/or Garage Form	
Carport/Garage Status	
Carport/Garage Size	
Carport/Garage Enclosure	
Outbuildings	

Outbuilding Records (type, use,	
exterior material)	
Setting/Grounds Notes	
Additional Notes	

Resource Category	Building
Resource Number	177
Property Number	166
Photo 1	<image/>




Photo 3	
	UGHES ALL OMPANY
	COLDARGE ASSIGNERS
Photo 4	
Property Name	Savannah Steel Scaffolding Warehouse
Address	615 Stiles Avenue
Use (original, subsequent, current)	Warehouse
Date of Construction	1950
Building Type	Industrial Buildings
House Type	
Single-Family House Type	
If Ranch House (select type)	
Architectural Style	No Academic Style
Number of Stories	
Roof Type	Gable (cross, front, multi or side)
Roof Material	Steel/Steel alloy (tin)
Chimney (number of)	0
Chimney Material Construction System	Wood
Foundation Type	Slab
Foundation Material	Concrete poured
Exterior Material	Metal
Window (Type, pattern, material)	N/A
Porch	
Porch 2	
Porch Enclosure	
Back Porch (if visible)	
Carport and/or Garage Form	
Carport/Garage Status	
Carport/Garage Size	
Carport/Garage Enclosure	
Outbuildings	

Outbuilding Records (type, use, exterior material)	
Setting/Grounds Notes	
Additional Notes	Historic sign says Hughes Ball Company "happy building
	customers"

Resource Category Resource Number	Building 178
Resource Number	178
Property Number	167
Photo 1	
Photo 2	

Photo 3	
	<image/>
Photo 4	
Property Name	
Address	38 Dooley Street
Use (original, subsequent, current)	Residential
Date of Construction	1950
Building Type	Houses
House Type	Single-family House
Single-Family House Type	1 TO 1.5 STORY Bungalow (cross gable, front gable, side gable, or hip)
If Ranch House (select type)	
Architectural Style	No Academic Style
Number of Stories	1
Roof Type	Gable (cross, front, multi or side)
Roof Material	Aluminum
Chimney (number of)	0
Chimney Material	
Construction System	Wood
Foundation Type	Pier/Post (no infil)
Foundation Material	Brick
Exterior Material	Wood, "Synthetics (vinyl, tarpaper, asbestos, etc)"
Window (Type, pattern, material)	Double hung, vinyl and aluminum, 1/1
Porch	1 Story front
Porch 2	
Porch Enclosure	Infilled with walls
Back Porch (if visible)	
Carport and/or Garage Form	
Carport/Garage Status Carport/Garage Size	
Carport/Garage Enclosure	

Outbuildings	Historic outbuildings observed
Outbuilding Records (type, use,	Shed, cmu and wood, dilapidated
exterior material)	
Setting/Grounds Notes	Only house on Streetreet
Additional Notes	

Resource Category Resource Number	Building
Resource Number	179
Property Number	168
Photo 1	
Photo 2	

Photo 3	
	10
	and the second
Photo 4	
Property Name	SRM Concrete
Address	1075 Louisville Road
Use (original, subsequent, current)	Residential
Date of Construction	1962
Building Type	Houses
House Type	Single-family House
Single-Family House Type	1 TO 1.5 STORY Ranch House (alphabet, architect designed,
	bungalow ranch, compact, courtyard, linear, rambling)
If Ranch House (select type)	Linear ranch
Architectural Style	No Academic Style
Number of Stories	
Roof Type Roof Material	Hip Aluminum
Chimney (number of) Chimney Material	0
Construction System	Masonry
Foundation Type	Slab
Foundation Material	Concrete poured
Exterior Material	Stucco
Window (Type, pattern, material)	Casement, metal
Porch	
Porch 2	
Porch Enclosure	
Back Porch (if visible)	
Carport and/or Garage Form	
Carport/Garage Status	
Carport/Garage Size	
Carport/Garage Enclosure	

Outbuildings	
Outbuilding Records (type, use,	
exterior material)	
Setting/Grounds Notes	
Additional Notes	House converted to industrial office

Resource Category	Building
Resource Number	180
Property Number	169
Photo 1	
Photo 2	<image/>

Photo 3	
	<image/>
Photo 4	
Property Name Address	Greens Car Wash 1003 Louisville Road
Use (original, subsequent, current)	Service Station
Date of Construction	1938
Building Type	Road-Related Buildings
House Type	Š.
Single-Family House Type	
If Ranch House (select type)	
Architectural Style	No Academic Style
Number of Stories	1
Roof Type	Нір

Roof Material	Asphalt (composition) shingle
Chimney (number of)	0
Chimney Material	
Construction System	Masonry
Foundation Type	Slab
Foundation Material	Concrete poured
Exterior Material	Brick
Window (Type, pattern, material)	Boarded
Porch	
Porch 2	
Porch Enclosure	
Back Porch (if visible)	
Carport and/or Garage Form	
Carport/Garage Status	
Carport/Garage Size	
Carport/Garage Enclosure	
Outbuildings	
Outbuilding Records (type, use,	
exterior material)	
Setting/Grounds Notes	
Additional Notes	Large rear addition.

Resource Category	Building
Resource Number	181
Property Number	170
Photo 1	<image/>
Photo 2	<image/>

Photo 3	
Photo 4	
Property Name	Meco Inc
Address	311 Stiles Avenue
Use (original, subsequent, current)	Industrial
Date of Construction	1943
Building Type	Industrial Buildings
House Type	
Single-Family House Type	
If Ranch House (select type)	
Architectural Style	No Academic Style
Number of Stories	
Roof Type	Gable (cross, front, multi or side)
Roof Material	Steel/Steel alloy (tin)
Chimney (number of)	0
Chimney Material Construction System	Masonry
Foundation Type	Continuous
Foundation Material	Concrete poured
Exterior Material	Brick
Window (Type, pattern, material)	Metal, industrial, some operability some fixed
Porch	1 Story front
Porch 2	Side Porch
Porch Enclosure	Infilled with walls
Back Porch (if visible)	
Carport and/or Garage Form	
Carport/Garage Status	
Carport/Garage Size	
Carport/Garage Enclosure	
Outbuildings	No outbuildings

Outbuilding Records (type, use, exterior material)	
Setting/Grounds Notes	
Additional Notes	Front parapet.

Resource Category	Building
Resource Category Resource Number	Building 182
Property Number	171
Property Number Photo 1	

Photo 2	
	<image/>
Photo 3	
Photo 4 Proporty Namo	Macalac Roar Buildings
Property Name Address	Meco Inc - Rear Buildings 317 Stiles Avenue
Use (original, subsequent, current)	Industrial
Date of Construction	1940
Building Type	Industrial Buildings
House Type	
Single-Family House Type	
If Ranch House (select type)	
Architectural Style	No Acadomic Stulo
Number of Stories	No Academic Style 1
Roof Type	Gable (cross, front, multi or side)
Roof Material	Steel/Steel alloy (tin)
Chimney (number of)	0

Chimney Material	
Construction System	Streeteel/metal frame
Foundation Type	Slab
Foundation Material	Concrete poured
Exterior Material	Metal, Wood
Window (Type, pattern, material)	No windows, only garage bays
Porch	
Porch 2	
Porch Enclosure	
Back Porch (if visible)	
Carport and/or Garage Form	
Carport/Garage Status	
Carport/Garage Size	
Carport/Garage Enclosure	
Outbuildings	
Outbuilding Records (type, use,	
exterior material)	
Setting/Grounds Notes	
Additional Notes	

Resource Category	Building
Resource Number	183
Property Number	183 172
Property Number Photo 1	

Photo 2	
Photo 3	
Photo 4	
Property Name	Savannah & Northwestern Railroad Depot
Address	415 Boundary Street
Use (original, subsequent, current)	Railway, now commercial office
Date of Construction	1910
Building Type	Railroad-Related: Freight Depot
House Type	
Single-Family House Type	
If Ranch House (select type)	
Architectural Style	No Academic Style
Number of Stories	1

Roof Type	Gable (cross, front, multi or side)
Roof Material	Steel/Steel alloy (tin)
Chimney (number of)	0
Chimney Material	Brick
Construction System	Masonry
Foundation Type	Slab
Foundation Material	Concrete Block
Exterior Material	Brick
Window (Type, pattern, material)	Double hung sash, wood, 4/4
Porch	
Porch 2	
Porch Enclosure	
Back Porch (if visible)	
Carport and/or Garage Form	
Carport/Garage Status	
Carport/Garage Size	
Carport/Garage Enclosure	
Outbuildings	
Outbuilding Records (type, use,	
exterior material)	
Setting/Grounds Notes	
Additional Notes	Once owned by scad, they may have history somewhere

Resource Category	Building
Resource Number	184
Property Number	173
Photo 1	
Photo 2	<image/>
Photo 3	
Photo 4	
Property Name	
Address	1141 Springfield Street
Use (original, subsequent, current)	Residential
Date of Construction	1910
Building Type	Houses
House Type	Single-family House

Single-Family House Type	Unable to Determine Type
If Ranch House (select type)	
Architectural Style	No Academic Style
Number of Stories	1
Roof Type	Нір
Roof Material	Asphalt (composition) shingle
Chimney (number of)	0
Chimney Material	
Construction System	Wood
Foundation Type	Continuous
Foundation Material	Unknown/obscured
Exterior Material	Wood
Window (Type, pattern, material)	1/1 vinyl
Porch	1 Story front
Porch 2	
Porch Enclosure	
Back Porch (if visible)	
Carport and/or Garage Form	
Carport/Garage Status	
Carport/Garage Size	
Carport/Garage Enclosure	
Outbuildings	
Outbuilding Records (type, use,	
exterior material)	
Setting/Grounds Notes	Prominent handicap ramp on front facade
Additional Notes	Was once a duplex

Resource Category Resource Number Property Number Photo 1	Building 185
Property Number	
Photo 1	174
Photo 2	
	in the second seco
Photo 3	
Photo 4 Property Name	
Address	1137 Springfield Street
Use (original, subsequent, current)	Residential
Date of Construction	1910
Building Type	Houses
House Type	Single-family House

2/18/2022

Single-Family House Type	1 TO 1.5 STORY Side Hallway
If Ranch House (select type)	
Architectural Style	No Academic Style
Number of Stories	1
Roof Type	Нір
Roof Material	Asphalt (composition) shingle
Chimney (number of)	2
Chimney Material	Brick
Construction System	Wood
Foundation Type	Pier/Post (no infill)
Foundation Material	Unknown/obscured
Exterior Material	"Synthetics (vinyl, tarpaper, asbestos, etc)"
Window (Type, pattern, material)	1/1 vinyl
Porch	1 Story front
Porch 2	
Porch Enclosure	
Back Porch (if visible)	
Carport and/or Garage Form	None Present
Carport/Garage Status	
Carport/Garage Size	
Carport/Garage Enclosure	
Outbuildings	
Outbuilding Records (type, use,	
exterior material)	
Setting/Grounds Notes	
Additional Notes	Porch has CMU breeze block porch baluStreeter

Resource Category	Building
Resource Number	186
Property Number	175
Photo 1	
Photo 2	<image/>
Photo 3	
Photo 4	
Property Name	
Address	1135 Springfield Street
Use (original, subsequent, current)	Residential
Date of Construction	1910
	Houses
Building Type	
House Type	Single-family House

Single-Family House Type	1 TO 1.5 STORY Central Hallway Cottage
If Ranch House (select type)	
Architectural Style	No Academic Style
Number of Stories	1
Roof Type	Нір
Roof Material	Asphalt (composition) shingle
Chimney (number of)	1
Chimney Material	Brick
Construction System	Wood
Foundation Type	Pier/Post (no infill)
Foundation Material	Brick
Exterior Material	"Synthetics (vinyl, tarpaper, asbestos, etc)", Wood
Window (Type, pattern, material)	2/2 aluminum and 1/1 vinyl
Porch	1 Story front
Porch 2	
Porch Enclosure	
Back Porch (if visible)	Enclosed with walls and windows
Carport and/or Garage Form	None Present
Carport/Garage Status	
Carport/Garage Size	
Carport/Garage Enclosure	
Outbuildings	
Outbuilding Records (type, use,	
exterior material)	
Setting/Grounds Notes	
Additional Notes	Partial front porch enclosure. Front porch sits on CMU foundation.

Resource Category	Building
Resource Number	187
Property Number	176
Photo 1	<image/>
Photo 2	

Photo 3	<image/>
Photo 4	
Property Name	Henry R. Carter Memorial Laboratory
Address	702 Stiles Avenue
Use (original, subsequent, current)	Office
Date of Construction	1938
Building Type	Commercial Buildings (retail & office)
House Type	
Single-Family House Type	
If Ranch House (select type)	
Architectural Style	No Academic Style
Number of Stories	1
Roof Type	Gable (cross, front, multi or side)
Roof Material	Asphalt (composition) shingle
Chimney (number of)	0
Chimney Material	
Construction System	Masonry
Foundation Type	Continuous
Foundation Material	Brick
Exterior Material	Brick

Window (Type, pattern, material)	1:1 Aluminum
Porch	
Porch 2	
Porch Enclosure	
Back Porch (if visible)	Covered Stoop
Carport and/or Garage Form	
Carport/Garage Status	
Carport/Garage Size	
Carport/Garage Enclosure	
Outbuildings	
Outbuilding Records (type, use,	
exterior material)	
Setting/Grounds Notes	Addition to the north
Additional Notes	

Resource Category	Building
Resource Number	188 177
Property Number	177
Property Number Photo 1	

Photo 2	<image/>
Photo 3	
Photo 4	
Property Name	Pump House
Address	NW Corner of Stiles/Gwinnett
Use (original, subsequent, current)	Other Building Type
Date of Construction	1930
Building Type	Other Building Type
House Type	
Single-Family House Type	
If Ranch House (select type)	
Architectural Style	No Academic Style
Number of Stories	1
Roof Type	Gable (cross, front, multi or side)
Roof Material	Asphalt (composition) shingle
Chimney (number of)	0
Chimney Material	
Construction System	Masonry
Foundation Type	Continuous
Foundation Material	Unknown/obscured
Exterior Material	Streetone
Window (Type, pattern, material)	Single fixed

Porch	
Porch 2	
Porch Enclosure	
Back Porch (if visible)	
Carport and/or Garage Form	
Carport/Garage Status	
Carport/Garage Size	
Carport/Garage Enclosure	
Outbuildings	
Outbuilding Records (type, use, exterior material)	
Setting/Grounds Notes	
Additional Notes	

Resource Category	Building
Resource Number	189
Property Number	176
Photo 1	
Photo 2	

Photo 3 Photo 4	<image/>
Property Name	Savannah Watar Works Pump Housa
Property Name	Savannah Water Works Pump House
Address	1204 W Gwinnett Street
Use (original, subsequent, current)	Industrial
Date of Construction	1892
Building Type	Industrial Buildings
House Type	
Single-Family House Type	
If Ranch House (select type)	
Architectural Style	Richardsonian Romanesque

Number of Stories	2
Roof Type	Gable (cross, front, multi or side)
Roof Material	Steel/Steel alloy (tin)
Chimney (number of)	0
Chimney Material	
Construction System	Masonry
Foundation Type	Continuous
Foundation Material	Brick
Exterior Material	Brick
Window (Type, pattern, material)	Arched/boarded
Porch	
Porch 2	
Porch Enclosure	
Back Porch (if visible)	
Carport and/or Garage Form	
Carport/Garage Status	
Carport/Garage Size	
Carport/Garage Enclosure	
Outbuildings	Non-historic outbuilding observed
Outbuilding Records (type, use,	-
exterior material)	
Setting/Grounds Notes	
Additional Notes	Addition on the north side

Resource Category	Building
Resource Number	190
Property Number	176
Photo 1	
Photo 2	

Photo 2	
Photo 3	
Photo 4	
Property Name	City Garbage Crematory
Address	706 Stiles Avenue
Use (original, subsequent, current)	Industrial
Date of Construction	1910
Building Type	Industrial Buildings
House Type	
Single-Family House Type	
If Ranch House (select type)	
Architectural Style	No Academic Style
Number of Stories	1
Roof Type	Gable (cross, front, multi or side)
Roof Material	Steel/Steel alloy (tin)
Chimney (number of)	0
Chimney Material	
Construction System	Concrete
Foundation Type	Continuous
Foundation Material	Concrete Block
Exterior Material	Metal
Window (Type, pattern, material)	12:12 aluminum
Porch	

Resource Category	Building
Resource Category Resource Number	191
Property Number	178
Photo 1	
Photo 2	

Photo 3	
Photo 4	
Property Name	Chatham Steel
Address	501 Boundary Street
Use (original, subsequent, current)	Industrial
Date of Construction	1970
Building Type	Industrial Buildings
House Type	
Single-Family House Type	
If Ranch House (select type)	
Architectural Style	No Academic Styles
Number of Stories	2
Roof Type	Gable (cross, front, multi or side)

Roof Material	Steel/Steel alloy (tin)
Chimney (number of)	0
Chimney Material	
Construction System	Concrete
Foundation Type	Cotinuous
Foundation Material	Concrete poured
Exterior Material	Steel
Window (Type, pattern, material)	
Porch	
Porch 2	
Porch Enclosure	
Back Porch (if visible)	
Carport and/or Garage Form	
Carport/Garage Status	
Carport/Garage Size	
Carport/Garage Enclosure	
Outbuildings	
Outbuilding Records (type, use,	
exterior material)	
Setting/Grounds Notes	
Additional Notes	

Resource Category	Building
Resource Number	192
Property Number	179
Photo 1	
Photo 2	<image/>
Photo 3	
Photo 4	
Property Name	Mitchell Club MPC
Address	1316 W Gwinnett Street
Use (original, subsequent, current)	Commercial
Date of Construction	1940
Building Type	Commercial Buildings (retail & office)
House Type	

Single-Family House Type	
If Ranch House (select type)	
Architectural Style	No Academic Style
Number of Stories	2
Roof Type	Flat
Roof Material	Unknown
Chimney (number of)	1
Chimney Material	Concrete block
Construction System	Masonry
Foundation Type	Continuous
Foundation Material	Concrete Block
Exterior Material	Concrete , Stucco
Window (Type, pattern, material)	1:1, 6:6 steel and vinyl
Porch	1 story front
Porch 2	
Porch Enclosure	Infilled with walls
Back Porch (if visible)	
Carport and/or Garage Form	
Carport/Garage Status	
Carport/Garage Size	
Carport/Garage Enclosure	
Outbuildings	
Outbuilding Records (type, use,	
exterior material)	
Setting/Grounds Notes	
Additional Notes	

8B Appendix– Survey Maps

CANAL DISTRICT HISTORIC AND CULTURAL RESOURCES REPORT

Tell me your story...



Legend

47

136⁵² 104 156 151 136⁵² 104 156 151 136⁵² 104 156 151 1960 1059 100 106 1060 1053

67 63 673 105 188

A CONTRACTOR

165

03

150 153 446 150 153

412

168

E BIE

189

8 9000 54 53 52

1 32 2 2 2 2 2 2 2 B

æ

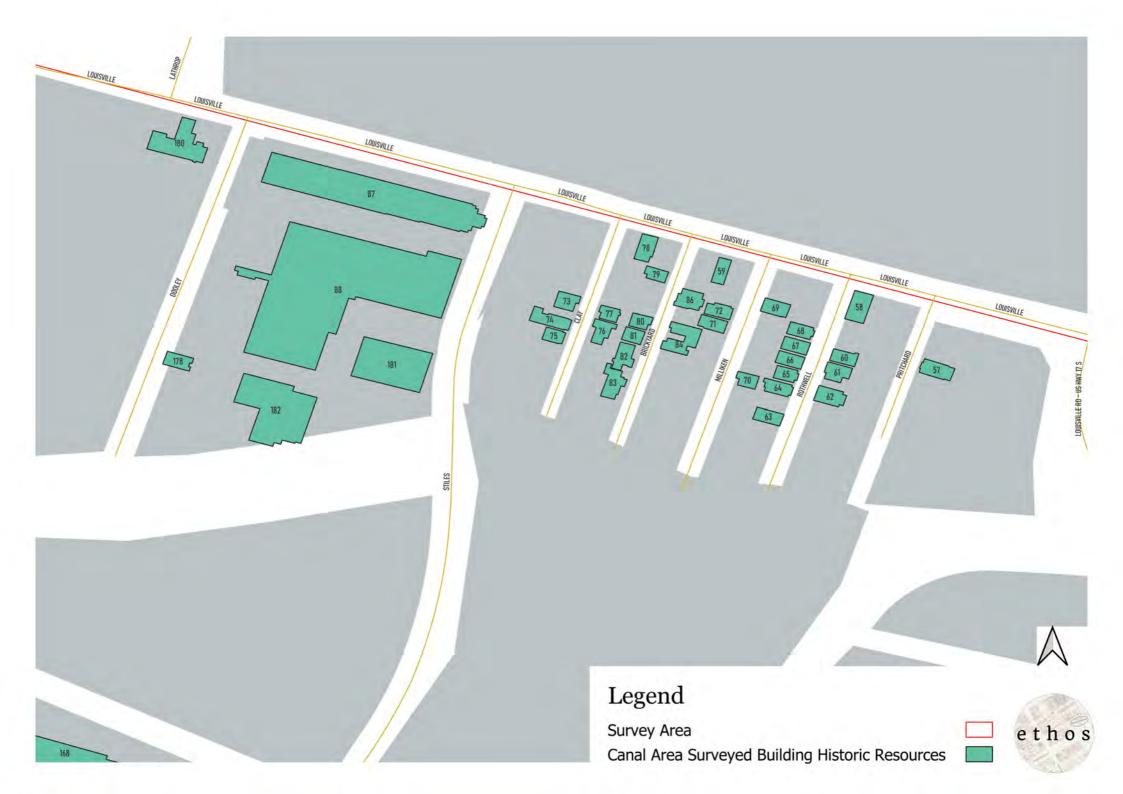
Survey Area Canal Area Surveyed Building Historic Resources

191

51



 \wedge





Legend

Silles

927

185/186

FELDER

236 38 39 34 33 27 26

5 6 45

184

STUES

457

23 24 25

58 7 3

20 7 2

42 43

37

9/12/

Silles

Silles

18 16

17 19 13

Silles

Silles

40

(91/

90

417

28 31 30

89

95 94 93 55 54 53 52

ELLIDT

MURPHY

MCCARTHY

CARR

1-16

CHAMBERS

ELIDIT

Survey Area Canal Area Surveyed Building Historic Resources



GWINNETT

8C Appendix– Survey Table

CANAL DISTRICT HISTORIC AND CULTURAL RESOURCES REPORT

Tell me your story...



ADDRESS	RESOURCE NUM	PROPERTY NAME	DATE OF CON	BUILDING TYPE	SINGLE-FAMILY TYPE	RANCH TYPE	ARCHITECTURAL STYLE
1006 Hearn Street	1		1967	Houses	1 TO 1.5 STORY Ranch House	Compact	Plain-Style (Ranch)
1002 Hearn Street	2		1968	Houses	1 TO 1.5 STORY Ranch House	Compact	Plain-Style (Ranch)
1007 Hearn Street	3		1966	Houses	1 TO 1.5 STORY Ranch House	Bungalow ranch	No Academic Style
1009 Hearn Street	4	1009 1/2 Hearn Street East	1967	Houses	1 TO 1.5 STORY Ranch House	Bungalow ranch	No Academic Style
1005 Hearn Street	5		1963	Houses	1 TO 1.5 STORY Ranch House	Bungalow ranch	No Academic Style
1007 Hearn Street	6		1968	Houses	1 TO 1.5 STORY Ranch House	Bungalow ranch	No Academic Style
1009 Hearn Street	7	1009 Hearn Street West	1950	Houses	1 TO 1.5 STORY Bungalow		No Academic Style
1011 Hearn Street	8		1950	Houses	1 TO 1.5 STORY Ranch House	Bungalow ranch	No Academic Style
1015 Hearn Street	9		1970	Houses	1 TO 1.5 STORY Ranch House	Bungalow ranch	No Academic Style
1012 Hearn Street	10		1910	Houses	1 TO 1.5 STORY Shotgun		Folk Victorian
1045 Hearn Street	11		1930	Houses	1 TO 1.5 STORY Bungalow		No Academic Style
1013 Hearn Street	12		1910	Houses	1 TO 1.5 STORY Shotgun		No Academic Style
1147 Hearn Street	13		1970	Houses	1 TO 1.5 STORY Bungalow		No Academic Style
1150 Hearn Street	14		1946	Houses	1 TO 1.5 STORY Bungalow		No Academic Style
1152 Hearn Street	15		1940	Houses	1 TO 1.5 STORY Bungalow		No Academic Style
1146 Hearn Street	16		1946	Houses	1 TO 1.5 STORY Ranch House	Bungalow ranch	No Academic Style
1151 Hearn Street	17		1940	Houses	1 TO 1.5 STORY Bungalow		No Academic Style
1216 Stiles Avenue	18		1918	Houses	1 TO 1.5 STORY Bungalow		No Academic Style
1149 Hearn Street	19		1940	Houses	1 TO 1.5 STORY Bungalow		No Academic Style
1004 Hearn Street	20		1962	Houses	1 TO 1.5 STORY Ranch House	Compact	Plain-Style (Ranch)
1210 Stiles Avenue	21		1910	Houses	1 TO 1.5 STORY Bungalow		No Academic Style
1208 Stiles Avenue	22		1962	Houses	1 TO 1.5 STORY Ranch House	Compact	No Academic Style
1145 Darwin Street	23		1958	Houses	1 TO 1.5 STORY Bungalow		No Academic Style
1143 Darwin Street	24		1940	Houses	1 TO 1.5 STORY Bungalow		No Academic Style
1135 Darwin Street	25		1950	Houses	1 TO 1.5 STORY Ranch House	Bungalow ranch	No Academic Style
1118 Darwin Street	26		1958	Houses	1 TO 1.5 STORY Bungalow		No Academic Style

1120 Darwin Street	27		1959	Houses	1 TO 1.5 STORY Ranch House	Bungalow ranch	No Academic Style
1125 Darwin Street	28		1959	Houses	1 TO 1.5 STORY Ranch House	Bungalow ranch	No Academic Style
1133 Darwin Street	29		1950	Houses	1 TO 1.5 STORY Ranch House	Bungalow ranch	No Academic Style
1121 Darwin Street	30	Emma Sims and General Sanders House	1959	Houses	1 TO 1.5 STORY Ranch House	Bungalow ranch	Plain-Style (Ranch)
1123 Darwin Street	31		1959	Houses	1 TO 1.5 STORY Ranch House	Bungalow ranch	Plain-Style (Ranch)
1129 Darwin Street	32		1955	Houses	1 TO 1.5 STORY Ranch House	Bungalow ranch	No Academic Style
1124 Darwin Street	33		1948	Houses	1 TO 1.5 STORY Ranch House	Bungalow ranch	No Academic Style
1126 Darwin Street	34		1954	Houses	1 TO 1.5 STORY Bungalow		No Academic Style
1131 Darwin Street	35		1964	Houses	1 TO 1.5 STORY Ranch House	Bungalow ranch	Plain-Style (Ranch)
1138 Darwin Street	36		1964	Houses	1 TO 1.5 STORY Ranch House	Bungalow ranch	Plain-Style (Ranch)
1150 Darwin Street	37		1920	Houses	1 TO 1.5 STORY Bungalow		No Academic Style
1132 Darwin Street	38		1964	Houses	1 TO 1.5 STORY Bungalow		No Academic Style
1128 Darwin Street	39		1920	Houses	1 TO 1.5 STORY Bungalow		No Academic Style
1120 Stiles Avenue	40		1910	Houses	2 STORY Side Hallway		No Academic Style
1126 Felder Street	41		1955	Houses	1 TO 1.5 STORY Bungalow		No Academic Style
1102 Stiles Avenue	42		1910	Houses	1 TO 1.5 STORY Bungalow		No Academic Style
1104 Stiles Avenue	43		1909	Houses	1 TO 1.5 STORY Bungalow		No Academic Style
1006 Stiles Avenue	44		1910	Houses	Unable to Determine House Type		No Academic Style
1135 Felder Street	45		1969	Houses	1 TO 1.5 STORY Ranch House	Linear	No Academic Style
1012 Stiles Avenue	46		1940	Houses	1 TO 1.5 STORY Bungalow		No Academic Style
1004 Stiles Avenue	47		1959	Houses	1 TO 1.5 STORY Bungalow		No Academic Style
1002 Stiles Avenue	48		1920	Houses	1 TO 1.5 STORY Central Hallway Cottage		Folk Victorian
1111 Springfield Street	49		1920	Houses	1 TO 1.5 STORY Bungalow		No Academic Style
1113 Springfield Street	50		1960	Houses	1 TO 1.5 STORY Bungalow		No Academic Style
1115 Springfield Street	51		1920	Houses	1 TO 1.5 STORY Bungalow		No Academic Style
1110 Springfield Street	52		1920	Houses	1 TO 1.5 STORY Shotgun		No Academic Style

1112 Springfield Street	53		1910	Houses	1 TO 1.5 STORY Shotgun		No Academic Style
1114 Springfield Street	54		1925	Houses	1 TO 1.5 STORY Bungalow		No Academic Style
1118 Springfield Street	55		1910	Houses	1 TO 1.5 STORY Shotgun		No Academic Style
703 Louisville Road	56	Seaboard Freight Station	1929		Railroad-Related: Freight Depo	t	No Academic Style
23 Pritchard Street	57	The Prophecy Church	1956		Churches/ Places of Worship		Commercial Plain (early 20th Century)
905 Louisville Road	58	St. Marks Baptist Church	1975		Churches/ Places of Worship		Commercial Plain (early 20th Century)
62 Louisville Road	59	Gulf Service Station	1930	Co	ommercial Buildings (retail & off	ice)	No Academic Style
8-10 Rothwell Street	60		1910	Houses			No Academic Style
12 and 1/2 Rothwell Street	61	Samuel Fuller Sr House	1910	Houses	2 STORY Side Hallway		No Academic Style
12 Rothwell Street	62		1910	Houses	1 TO 1.5 STORY Side Gable Cottage		No Academic Style
14 Rothwell Street	63		1910	Houses	1 TO 1.5 STORY Bungalow		No Academic Style
9 Rothwell Street	64		1910	Houses	1 TO 1.5 STORY Bungalow		No Academic Style
7 Rothwell Street	65		1910	Houses	1 TO 1.5 STORY Bungalow		No Academic Style
6 Rothwell Street	66		1910	Houses	1 TO 1.5 STORY Bungalow		No Academic Style
3 Rothwell Street	67		1910	Houses	1 TO 1.5 STORY Bungalow		No Academic Style
1 Rothwell Street	68		1910	Houses	1 TO 1.5 STORY Bungalow		No Academic Style
4 Miliken Street	69		1920	Houses	1 TO 1.5 STORY Bungalow		No Academic Style
36 Miliken Street	70		1956	Houses	1 TO 1.5 STORY Ranch House	Bungalow ranch	No Academic Style
9 Miliken Street	71		1920	Houses	1 TO 1.5 STORY Bungalow		No Academic Style
7 Miliken Street	72		1920	Houses	1 TO 1.5 STORY Bungalow		No Academic Style
69 Clay Street	73		1945	Houses	1 TO 1.5 STORY Ranch House	Bungalow ranch	No Academic Style
11 Clay Street	74		1945	Houses	1 TO 1.5 STORY Bungalow	Bungalow ranch	No Academic Style
5 Clay Street	75		1920	Houses	1 TO 1.5 STORY Ranch House	Bungalow ranch	No Academic Style
20 Clay Street	76		1960	Houses	1 TO 1.5 STORY Ranch House	Bungalow ranch	No Academic Style
16 Clay Street	77		1951	Houses	1 TO 1.5 STORY Ranch House	Bungalow ranch	No Academic Style
68 Louisville Road	78		1938	Houses	1 TO 1.5 STORY Bungalow		No Academic Style
3 Brickyard Street	79		1938	Houses	1 TO 1.5 STORY Bungalow		No Academic Style

13 Brickyard Street	80		1951	Houses	1 TO 1.5 STORY Bungalow		No Academic Style
15 Brickyard Street	81		1951	Houses	1 TO 1.5 STORY Ranch House	Bungalow ranch	No Academic Style
17 Brickyard Street	82		1951	Houses	1 TO 1.5 STORY Ranch House	Bungalow ranch	No Academic Style
19 Brickyard Street	83		1951	Houses	1 TO 1.5 STORY Ranch House	Bungalow ranch	No Academic Style
14 Brickyard Street	84		1950	Houses	1 TO 1.5 STORY Bungalow		No Academic Style
12 Brickyard Street	85		1940	Houses	1 TO 1.5 STORY Shotgun		No Academic Style
4 Brickyard Street	86		1968	Houses	1 TO 1.5 STORY Ranch House	Bungalow ranch	No Academic Style
307 Louisville Road	87	Savannah and Atlanta Railway Office and Transfer Station	1920		Railroad-Related: Freight Depo	t	No Academic Style
309 Stiles Avenue	88		1943	Co	ommercial Buildings (retail & off	ice)	No Academic Style
1125 Springfield Street	89		1920	Houses	1 TO 1.5 STORY Central Hallway Cottage		No Academic Style
1133 Springfield Street	90		1940	Houses	1 TO 1.5 STORY American Small House		No Academic Style
1136 Springfield Street	91		1920	Houses	1 TO 1.5 STORY Bungalow		No Academic Style
1142 Springfield Street	92		1920	Houses	1 TO 1.5 STORY Bungalow		No Academic Style
1120 Springfield Street	93		1910	Houses	1 TO 1.5 STORY Shotgun		No Academic Style
1122 Springfield Street	94		1967	Houses	1 TO 1.5 STORY Ranch House	Bungalow ranch	No Academic Style
1124 Springfield Street	95		1930	Houses	1 TO 1.5 STORY Bungalow		No Academic Style
996 Stiles Avenue	96		1910	Houses	1 TO 1.5 STORY Shotgun		No Academic Style
996 and 1/2 Stiles Avenue	97		1920	Houses	1 TO 1.5 STORY Shotgun		No Academic Style
1320 W Gwinnett Street	98		1952	Houses	1 TO 1.5 STORY Bungalow		No Academic Style
1326 W Gwinnett Street	99		1930	Houses	1 TO 1.5 STORY American Small House		No Academic Style
1402 W Gwinnett Street	100	Gospel of Light Deliverence Center	1920		Churches/ Places of Worship		Commercial Plain (early 20th Century)
1406 W Gwinnett Street	101		1920	Houses	1 TO 1.5 STORY Central Hallway Cottage		No Academic Style
125 Pitt Street	102		1958	Houses	1 TO 1.5 STORY Ranch House	Bungalow ranch	Plain-Style (Ranch)
1408 W Gwinnett Street	103		1947	Co	ommercial Buildings (retail & off	ice)	Commercial Plain (early 20th Century)

1410 W Gwinnett Street	104		1947	Co	ommercial Buildings (retail & off	ice)	Commercial Plain (early 20th Century)
1418 W Gwinnett Street	105		1920	Houses	1 TO 1.5 STORY Central Hallway Cottage		No Academic Style
1308 W Gwinnett Street	106		1945	Houses	1 TO 1.5 STORY Bungalow		No Academic Style
1416 W Gwinnett Street	107		1940	Co	ommercial Buildings (retail & off	ice)	No Academic Style
1414 W Gwinnett Street	108		1957	Houses	1 TO 1.5 STORY American Small House		No Academic Style
1412 W Gwinnett Street	109	Legacy	1940		Churches/ Places of Worship		No Academic Style
1510 W Gwinnett Street	110		1958	Houses	1 TO 1.5 STORY Ranch House	Compact	No Academic Style
1506 W Gwinnett Street	111	Duplex	1966	Houses	1 TO 1.5 STORY Ranch House	Linear	Plain-Style (Ranch)
1526 W Gwinnett Street	112	Hudsons Hair Care Center	1958	Сс	ommercial Buildings (retail & off	ice)	Commercial Plain (early 20th Century)
1524 W Gwinnett Street	113		1965	Houses	1 TO 1.5 STORY American Small House		No Academic Style
206 Pitt Street	114		1961	Houses	1 TO 1.5 STORY Ranch House	Linear	No Academic Style
225 Pitt Street	115		1965	Houses	1 TO 1.5 STORY Ranch House	Linear	Plain-Style (Ranch)
204 Pitt Street	116		1961	Houses	1 TO 1.5 STORY Bungalow		No Academic Style
201-203 Pitt Street	117		1966	Houses	1 TO 1.5 STORY Ranch House	Linear	Plain-Style (Ranch)
124 Pitt Street	118	Flipper Chapel AME Church	1975		Churches/ Places of Worship		No Academic Style
115 Pitt Street	119		1930	Houses	1 TO 1.5 STORY Bungalow		Craftsman
120 Pitt Street	120		1961	Houses	1 TO 1.5 STORY Ranch House	Bungalow ranch	No Academic Style
114 Pitt Street	121		1961	Houses	1 TO 1.5 STORY Bungalow		No Academic Style
113 Pitt Street	122		1925	Houses	1 TO 1.5 STORY Bungalow		No Academic Style
112 Pitt Street	123		1960	Houses	1 TO 1.5 STORY Ranch House	Bungalow ranch	No Academic Style
104 Pitt Street	124		1967	Houses	1 TO 1.5 STORY Ranch House	Bungalow ranch	No Academic Style
105 Pitt Street	125		1920	Houses	1 TO 1.5 STORY Bungalow		No Academic Style
1516 W Gwinnett Street	126		1930	Houses	1 TO 1.5 STORY Bungalow		No Academic Style
710 Magazine Avenue	127		1966	Houses	1 TO 1.5 STORY Ranch House	Compact	Plain-Style (Ranch)

202 Pitt Street	128		1940
122 Pitt Street	129		1961
118 Pitt Street	130		1961
116 Pitt Street	131		1961
107 Pitt Street	132		1918
103 Pitt Street	133		1920
707 Hastings Street	134	Springfield Terrace/Pearl Lee Smith School	1926
101 Pitt Street	135		1967
106 Hadley Street	136		1930
1028 Hadley Street	137		1965
1026 Hadley Street	138		1955
1030 Hadley Street	139		1955
106 Stella Street	140		1940
706 Magazine Street	141		1930
1037 Cornwall Street	142		1956
1040 Cornwall Street	143		1925
1035 Hadley Street	144		1955
1033 Cornwall Street	145		1940
1028 Cornwall Street	146		1900
1029 Cornwall Street	147		1955
1027 Cornwall Street	148		1967
1025 Cornwall Street	149		1967
1026 Cornwall Street	150		1968
1023 Cornwall Street	151		1955

	1 TO 1.5 STORY American		
Houses	Small House		No Academic Style
Houses	1 TO 1.5 STORY American Small House		No Academic Style
Houses	1 TO 1.5 STORY Ranch House	Bungalow ranch	No Academic Style
Houses	1 TO 1.5 STORY Ranch House	Bungalow ranch	No Academic Style
Houses	1 TO 1.5 STORY Bungalow		No Academic Style
Houses	1 TO 1.5 STORY Bungalow		Craftsman
	Educational Buildings		No Academic Style
Houses	1 TO 1.5 STORY Ranch House	Bungalow ranch	Plain-Style (Ranch)
Houses	1 TO 1.5 STORY Shotgun		No Academic Style
Houses	1 TO 1.5 STORY Ranch House	Compact	No Academic Style
Houses	2 STORY Mid-20th Century		No Academic Style
Houses	1 TO 1.5 STORY Ranch House	Compact	No Academic Style
Houses	1 TO 1.5 STORY Bungalow		No Academic Style
Houses	1 TO 1.5 STORY Central Hallway Cottage		No Academic Style
Houses	1 TO 1.5 STORY Ranch House	Bungalow ranch	No Academic Style
Houses	2 STORY Apartment Building		No Academic Style
Houses	1 TO 1.5 STORY Ranch House	Bungalow ranch	No Academic Style
	Churches/ Places of Worship		No Academic Style
Houses	1 TO 1.5 STORY Extended Hall-Parlor		No Academic Style
Houses	1 TO 1.5 STORY Ranch House	Compact	No Academic Style
Houses	1 TO 1.5 STORY Ranch House	Compact	No Academic Style
Houses	1 TO 1.5 STORY Ranch House	Bungalow ranch	No Academic Style
Houses	1 TO 1.5 STORY Ranch House	Linear	No Academic Style
Houses	1 TO 1.5 STORY Ranch House	Bungalow ranch	No Academic Style

105 Cornwall Street	152		1920	Houses	1 TO 1.5 STORY Shotgun		No Academic Style
1024 Cornwall Street	153		1950	Houses	1 TO 1.5 STORY Ranch House	Bungalow ranch	No Academic Style
101 Cornwall Street	154		1930	Houses	1 TO 1.5 STORY Bungalow		No Academic Style
1010 Cornwall Street	155	Book of Life Outreach Ministry	1950	Co	ommercial Buildings (retail & offi	ce)	Commercial Plain (early 20th Century)
41 Cornwall Street	156		1910	Houses	Unable to Determine House Type		No Academic Style
33 Cornwall Street	157		1920	Houses	1 TO 1.5 STORY Bungalow		No Academic Style
31 Cornwall Street	158		1950	Houses	Unable to Determine House Type		No Academic Style
29 Cornwall Street	159		1920	Houses	1 TO 1.5 STORY Bungalow		No Academic Style
25 Cornwall Street	160		1910	Houses	1 TO 1.5 STORY Shotgun		No Academic Style
19 Cornwall Street	161		1930	Houses	1 TO 1.5 STORY Bungalow		No Academic Style
11 Cornwall Street	162	Little Blessyn's Childcare Learning Center	1956	Houses	1 TO 1.5 STORY Ranch House	Bungalow ranch	No Academic Style
9 Cornwall Street	163	Antioch Holiness Church	1955		Churches/ Places of Worship		No Academic Style
618 Magazine Avenue	164		1948	Houses	1 TO 1.5 STORY Bungalow		No Academic Style
616 Magazine Avenue	165		1960	Houses	1 TO 1.5 STORY Ranch House	Bungalow ranch	No Academic Style
610 Magazine Avenue	166		1950	Houses	1 TO 1.5 STORY Ranch House	Linear ranch	Plain-Style (Ranch)
1013 Stokes Street	167		1940	Houses	1 TO 1.5 STORY Bungalow		No Academic Style
313 Stiles Avenue	168	Savannah Soaps	1958		Industrial Buildings		Commercial Plain (early 20th Century)
1301 Feeley Ln	169		1950	Houses	1 TO 1.5 STORY Ranch House	Bungalow ranch	No Academic Style
1307 Feeley Ln	170		1959	Houses	1 TO 1.5 STORY Ranch House	Bungalow ranch	No Academic Style
407 Stiles Avenue	171		1950	Houses	1 TO 1.5 STORY Ranch House	Bungalow ranch	No Academic Style
615 Stiles Avenue	172	Building I	1920		Industrial Buildings		No Academic Style
615 Stiles Avenue	173	Office - Savannah Steel Scaffold	1941	Co	ommercial Buildings (retail & offi	ce)	Colonial Revival
615 Stiles Avenue	174	The House Doctor	1950		Industrial Buildings		No Academic Style
615 Stiles Avenue	175	Counter designs	1950		Industrial Buildings		No Academic Style
615 Stiles Avenue	176	JP Grant Company	1950		Industrial Buildings		No Academic Style
615 Stiles Avenue	177	Savannah Steel Scaffolding Warehouse	1950		Industrial Buildings		No Academic Style
38 Dooley Street	178	-	1950	Houses	1 TO 1.5 STORY Bungalow		No Academic Style
1075 Louisville Road	179	SRM Concrete	1962	Houses	1 TO 1.5 STORY Ranch House	Linear ranch	No Academic Style

1003 Louisville Road	180	Greens Car Wash	1938	Road-Related Buildings	No Academic Style
311 Stiles Avenue	181	Meco Inc	1943	Industrial Buildings	No Academic Style
317 Stiles Avenue	182	Meco Inc - Rear Buildings	1940	Industrial Buildings	No Academic Style
415 Boundary Street	183	Savannah & Northwestern Railroad Depot	1910	Railroad-Related: Freight Depot	No Academic Style
1141 Springfield Street	184		1910	Houses Unable to Determine House Type	No Academic Style
1137 Springfield Street	185		1910	Houses 1 TO 1.5 STORY Side Hallway	No Academic Style
1135 Springfield Street	186		1910	Houses 1 TO 1.5 STORY Central Hallway Cottage	No Academic Style
702 Stiles Avenue	187	Henry R. Carter Memorial Laboratory	1938	Commercial Buildings (retail & office)	No Academic Style
NW Corner of Stiles/Gwinnett	188	Pump House	1930	Other Building Type	No Academic Style
1204 W Gwinnett Street	189	Savannah Water Works Pump House	1892	Industrial Buildings	Richardsonian Romanesque
706 Stiles Avenue	190	City Garbage Crematory	1910	Industrial Buildings	No Academic Style
501 Boundary Street	191	Chatham Steel	1970	Industrial Buildings	No Academic Styles
1316 W Gwinnett Street	192	Mitchell Club MPC	1940	Commercial Buildings (retail & office)	No Academic Style

8D Appendix– Bibliography

CANAL DISTRICT HISTORIC AND CULTURAL RESOURCES REPORT

Tell me your story...

Abbot, Lynn and Doug Seroff. The Original Blues: The Emergence of the Blues in African American Vaudeville. University Press of Mississippi, Feb 27, 2017. Accessed March 3, 2022, Google Books.

"Black History Spotlight: Judge Eugene Gadsden." Savannahherald.net, 6 Jan. 2013, https:// savannahherald.net/black-history-spotlight-judge-eugene-gadsden-p4503-1.htm.

Brockington and Associates. "Phase I Cultural Resources Survey of the City of Savannah Arena Development Tract." Hussey Gay Bell, 2019.

Brooks, Lacy Elizabeth. "Municipal Slavery: The City of Savannah's Ownership of Enslaved People." Armstrong Atlantic State University, 2014. City of Savannah Municipal Archives.

"Carver Heights: A History." Chatham County-Savannah Metropolitan Planning Commission, c. 1997.

Cashin, Edward. "Lachlan McGillivray." New Georgia Encyclopedia, last modified Dec 4, 2013. <u>https://www.georgiaencyclopedia.org/articles/history-archaeology/lachlan-mcgillivray-1719-1799/</u>

Custom Region Community Profile Report. Policy Map. Based on US Census Bureau Data, American Community Survey 2015-2019. Accessed April 1, 2022. http://www.policymap.com

Custom Region Rental Profile Report. Policy Map. Based on US Census Bureau Data, American Community Survey 2015-2019. Accessed April 1, 2022. http://www.policymap.com

Ebel, Carol. "Louisville." New Georgia Encyclopedia, last modified Sep 29, 2020. https:// www.georgiaencyclopedia.org/articles/counties-cities-neighborhoods/louisville/

Farr, Sara. "Carver Village Historic District" National Register of Historic Places Nomination, 2018.



Tell me your story...

Felder & Associates. "Savannah Water Works Pump House" Historic Structures Report, City of Savannah, 2014.

Franklin, Herold. Interview By Charles Elmore. Record Series 6112-003, Westside Documentation Project. City of Savannah, Research Library & Municipal Archives, Savannah, Georgia. 2005.

Georgia Block Group Populations 1990-2010. Steven Manson, Jonathan Shroeder, David Van Riper, Tracy Kugler, and Steven Ruggles. IPUMS National Historical Geographic Information System: Version 16.0 [dataset]. Minneapolis, MN: IPUMS. 2021. http://doi.org/10.18128/D050.V16.0

Georgia Historic Newspapers. (n.d.). Retrieved January 28, 2022, from <u>https://gahistoricnewspapers.galileo.usg.edu/</u>

Golson, Hugh Stiles. Interview by Ellen Harris. Savannah, GA, February 17, 2022.

Harkness, Becki. "Springfield Terrace School." National Register of Historic Places Nomination, 2022.

Isaacs, Ellie. Conditions Assessment and Restoration Plan: The Savannah Powder Magazine. 2019.

Keber, Martha L. 2008. Low land and the high road: life and community in Hudson Hill, West Savannah, and Woodville neighborhoods. Savannah, GA: City of Savannah, Department of Cultural Affairs.

Landers, Mary. "Black Savannahians Haunted by Memory of Mosquito Experiment." Associated Press. U.S. News. February 6, 2021. https://www.usnews.com/news/best-states/georgia/articles/2021-02-06/black-savannahians-haunted-by-memory-of-mosquito-experiment

Lang, Leona. Interview by Charles J. Elmore. Record Series 6112-003, Westside Documentation Project. City of Savannah, Research Library & Municipal Archives, Savannah, Georgia. 2005.

Law, Dorothy. Interview by Charles J. Elmore. Record Series 6112-003, Westside Documentation Project. City of Savannah, Research Library & Municipal Archives, Savannah, Georgia. 2005.

Lewis, Robert. Interview by Briana Grosicki. Savannah, GA, February 16, 2022.



Tell me your story...

Mason, Mae Ola. Interview by Charles J. Elmore. Record Series 6112-003, Westside Documentation Project. City of Savannah, Research Library & Municipal Archives, Savannah, Georgia. 2005.

Nelson, Robert K., LaDale Winling, Richard Marciano, Nathan Connolly, et al., "Mapping Inequality," American Panorama, ed. Robert K. Nelson and Edward L. Ayers, accessed March 3, 2022, https://dsl.richmond.edu/panorama/redlining/[Savannah].

Oglesby, Pamela H. Interview by Charles J. Elmore. Record Series 6112-003, Westside Documentation Project. City of Savannah, Research Library & Municipal Archives, Savannah, Georgia. 2005.

"Oglethorpe Was Right...A Tale of Two Centuries." Housing Authority of Savannah, 1946.

Powers, Jonnie. Interview. Record Series 1121-064.01, History Round-up Days – Carver Village. City of Savannah Municipal Archives. 2016.

"Rare Map Collection - Savannah & the Coast." Hargrett Library, University of Georgia. Accessed January 28, 2922. https://www.libs.uga.edu/darchive/hargrett/maps/coast.html.

Record Series 3121-007, Engineering Department – General Maps, Item #XA-12, "New Map of the City of Savannah," published by William A. Flamm & Co., 1891, City of Savannah Municipal Archives, City Hall, Savannah, Georgia

Record Series 3121-008, City of Savannah, Engineering Department – Retrospective Maps, East/West Maps, City of Savannah Municipal Archives.

Record Series 3121-009, City of Savannah, Engineering Department – Retrospective Maps Collection, Property Maps. City of Savannah Municipal Archives.

Record Series 3121-008, Map # EW/E-232, City of Savannah Engineering Department - Retrospective Maps, Plan of Scavenger Lot, City of Savannah Municipal Archives.

Record Series 3121-019, Engineering Department – Savannah Cadastral Survey Ward Maps, City of Savannah Municipal Archives.

Richards, Essie. Interview by Charles J. Elmore. Record Series 6112-003, Westside Documentation Project. City of Savannah, Research Library & Municipal Archives, Savannah, Georgia. 2005.



Tell me your story...

"Runaway Slave Ads, Savannah Republican, 1819-1823." Compiled by Emma Rountree, Davenport House Museum, 2014.

Sanborn Fire Insurance Maps from Savannah, Chatham County, Georgia. Sanborn Map Company, 1916 - 1950. Map. Library of Congress. <u>https://www.loc.gov/item/sanborn01500_006/</u>.

Sanborn Fire Insurance Maps from Savannah, Chatham County, Georgia. Sanborn Map Company, 1973. Map. City of Savannah Municipal Archives.

"Savannah Cadastral Survey." City of Savannah Municipal Archives.

"Savannah FEMA Properties." Savannah Area GIS Open Data. Accessed, March 3, 2022, https://datasagis.opendata.arcgis.com/datasets/savannah-fema-properties/explore?location=32.106133%2C-81.489600%2C8.60

"Savannah, Georgia. City Directory. 1902-1910." Digital images. Ancestry.com. http://ancestry.com.

"Summary of Major Events and Problems." United States Army Chemical Corps Historical Office, 1960. https://www.osti.gov/opennet/servlets/purl/16006843-5BAfk6/16006843.pdf

Spracher, Luciana M. "Nineteenth Century Historical Resources on Savannah's West Side." City of Savannah Municipal Archives, 2005.

Spracher, Luciana M. "Springfield Terrace School." City of Savannah Municipal Archives, 2012.

"Springfield Terrace School." City of Savannah Research Library and Municipal Archives, 2012.

Taylor, Kieran. Interview with Charles Elmore August 9, 2002. The Southern Oral History Program, in the Southern Historical Collection Manuscripts Department, Wilson Library, The University of North Carolina at Chapel Hill, 2003.

"The Henry R. Carter Memorial Laboratory: A New Laboratory Dedicated to the Study of Malaria Control." Public Health Reports (1896-1970) 53, no. 10 (1938): 363–65. <u>http://www.jstor.org/stable/4582478</u>.



Tell me your story...

Trinkley, Michael. "Chicora Research Contribution 293: Archaeological and Historical Investigation of the Ogeechee Road Bridge over the Springfield Canal, City of Savannah, Chatham County, Georgia." Columbia, SC: Chicora Foundation, Inc., April 2000.

Ward, Sarah. "Savannah Water Works Pump House" National Register of Historic Places Nomination, 2021.

Williams-Orage, Charlesetta. Interview . Record Series 1121-064.01, History Round-up Days – Carver Village. City of Savannah Municipal Archives.

